Mid Suffolk District Council Draft Five-Year Housing Land Supply Position Statement 2021

Mid Suffolk District Council

November 2021





Lichfields is the pre-eminent planning and development consultancy in the UK

We've been helping create great places for over 50 years.

lichfields.uk

Executive Summary

Purpose of this position statement

This Five-Year Housing Land Supply ('5YHLS') position statement has been prepared by Lichfields on behalf of Mid Suffolk District Council ('the Council'). The purpose of this position statement is to set out the up-to-date 5YHLS position for the Council covering the five-year period from the 1st April 2021 to the 31st March 2026 using the latest available evidence. The position statement has been prepared in accordance with relevant policy and guidance.

Consultation on this position statement

The Council undertook a consultation on this 5YHLS position statement alongside the corresponding report for Babergh District Council. The purpose of this consultation was to gather additional evidence on sites and seek the views of the community, councillors and developers in respect of the position statement. The responses to that consultation have been fully considered and addressed where appropriate as part of this final position statement.

The five-year requirement

For Mid Suffolk, the 5YHLS requirement is 2,693 units between the 1st April 2021 to the 31st March 2026. This is based on the districts Local Housing Need figure (as calculated using the Standard Method, 513 dpa) plus a buffer of 5% as determined by the Housing Delivery Test (HDT).

The Council's deliverable supply

In light of relevant policy and guidance, the Council has undertaken a thorough deliverability review of its supply. This has included gathering 'clear evidence' to demonstrate the deliverability of its 'Category B' sites. The Council has also undertaken a review of local lead-in times and build rates to inform its trajectory and has taken account of market signals following engagement with developers.

From this exercise, the Council considers it can demonstrate a 'deliverable' supply of 5,319 units across the five-year period. This includes a windfall allowance of 70 dpa in years four and five

The Council's five-year housing land supply position

The Council therefore considers it can demonstrate 9.54 years supply.

Mid Suffolk District Council's 5YHLS Position between 1st April 2021 to 31st March 2026

Five-Year Requirement	2,693 units
Total Supply	5,139 units
Years Supply	9.54 years
Surplus/Deficit	+2,446 units

Source: Mid Suffolk District Council / Lichfields Analysis

Compliance Sheet

Policy / Guidance		Compliance
	g Policy Framework (2021)	
Paragraph 74	Requires LPAs to prepare and update annually a supply of specific deliverable sites sufficient to provide a minimum of five years' worth of housing.	The Council's previous assessment was published in October 2020. This position statement, its appendices, and supporting material details the Council's annual assessment of its supply of specific deliverable sites.
Paragraph 74 & Footnote 39	The calculation of how much land is required should be either based on the housing requirement set out in adopted strategic policies, or against their Local Housing Need where the strategic policies are more than five years old.	See Section 2.0 of this position statement. In the case of Mid Suffolk District Council, in accordance with Paragraph 74 and Footnote 39 of the NPPF (2021) the Council should use the Standard Method to calculate Local Housing
	In the case of the later, Footnote 39 requires use of Standard Method set out in national guidance to calculate Local Housing Need unless where strategic policies have been reviewed and found not to require updating.	Need.
Paragraph 74 & Footnote 41	Requires that the supply of sites should, in addition, include a buffer or either 5%, 10% or 20%.	See Section 2.0 of this position statement.
	In accordance with Footnote 39 a 20% buffer is only appropriate where the Housing Delivery Test indicates delivery was below 85% of the housing requirement. A 10% buffer is only applicable where the Council wishes to demonstrate its position in an annual position statement or recently adopted plan.	In the case of Mid Suffolk District Council, in accordance with Paragraph 74 and Footnote 41, a 5% buffer is appropriate as determined by the Housing Delivery Test.
Annex 2 – 'Deliverable'	Annex 2 sets out the definition of a 'deliverable' site.	See Section 3.0 of this position statement.
		The Council has fully considered the meaning of 'deliverable' taking account of relevant guidance and appeal precedents.
Planning Practice	Guidance	
ID:2a-004	How is a minimum annual local housing need figure calculated using the standard method?	As explained at Appendix 2 to this document, the Council has calculated its Local Housing Need figure using the Standard Method detailed at 2a-004.
ID: 68-007	What constitutes a 'deliverable' housing site in the context of plan-making and decision-taking?	See Section 3.0 of this position statement. The Council has fully considered the type of evidence that can form 'clear evidence' detailed in 68-007 in preparing its proforma for 'Category B' sites.

Contents

1.0	Introduction	1
	Purpose	1
	What is a five-year housing land supply and how is it assessed?	1
	Why is the Council's 5YHLS position important?	1
	Has the Council been able to demonstrate a 5YHLS previously?	2
	Does COVID-19 have an impact on the Council's 5YHLS?	2
	Consultation of this document	2
	Structure	2
2.0	The Council's Five-Year Housing Requirement	3
	What is the 'basic' five-year requirement?	3
	Is there a backlog of supply?	3
	What is the appropriate buffer?	4
	The Council's five-year housing requirement	4
3.0	Housing Supply: The Council's Approach to Demonstratin Deliverability	ig 6
	Policy and guidance	ϵ
	The Council's approach to demonstrating the deliverability of its housing supply	ç
	Conclusions	14
4.0	The Council's Five-Year Housing Supply: Specific Sites	15
	Proforma and consultation feedback	15
	Category A Sites	15
	Category B Sites	17
	The Council's supply from specific sites	17
5.0	The Council's Five-Year Housing Supply: Windfall Allowa	nce 18
	Policy and guidance	18
	Windfalls: methodology and past rates	18
	Conclusion	22
6.0	The Council's Five-Year Housing Land Supply Position	23
	Summary	23
	The Council's deliverable supply	23

The Council's concluded 5YHLS position	24
Scenario testing	25



Introduction

Purpose

1.0

1.5

- 1.1 This Five-Year Housing Land Supply ('5YHLS') position statement has been prepared on behalf of Mid Suffolk District Council ('the Council').
- The purpose of this position statement is to set out an up-to-date 5YHLS position for the Council covering the five-year period from the 'base date' of 1st April 2021 to the 31st March 2026. It has been prepared in accordance with relevant policy and guidance. All data presented is the most up-to-date available at the time of publication. While this position statement only sets out the supply position for Mid Suffolk district, the methodology and local market consideration has been prepared jointly with Babergh District Council.

What is a five-year housing land supply and how is it assessed?

- 5YHLS is a forward-looking measure determining whether a Local Planning Authority ('LPA') has sufficient sites to meet its housing requirement in the next five-years. All LPAs in England are required by the National Planning Policy Framework ('NPPF') (2021) (Paragraph 74) to assess this position annually. This must take account of relevant national policy in the NPPF (2021), Panning Practice Guidance ('PPG'), and in the context of planning precedent (for example planning appeal decisions and legal judgments).
- 1.4 There are two parts to the calculation of a 5YHLS:
 - 1 **Housing requirement:** how many homes need to be delivered in the five-year period?; and
 - 2 **Housing Supply:** What is the Council's supply of housing from 'deliverable' sites in the five-year period?
 - The number of homes expected to be delivered (part 2) is then compared against the number of homes required (part 1) to arrive at a 5YHLS figure: expressed in a number of years' worth of supply.

Why is the Council's 5YHLS position important?

- 1.6 Whether or not an LPA can demonstrate a 5YHLS informs how both planning applications and planning appeals for housing are determined. Where an LPA is unable to demonstrate a 5YHLS then paragraph 11(d) of the NPPF (2021) is engaged. This means that local policies most important for determining the application are considered 'out-of-date' and the NPPF (2021) requires that planning decisions for housing should be granted unless:
 - The application of policies in this Framework that protect areas or assets of particular importance provides a clear reason for refusing the development proposed (NPPF (2021) footnote 7 establishes the polices referred to in the NPPF); or
 - Any adverse impacts of doing so [granting permission] would significantly and demonstrably outweigh the benefits, when assessed against the policies in this Framework taken as a whole.
- 1.7 Paragraph 11(d) of the NPPF is often known as the 'tilted balance'. The purpose of this national policy is to bring forward additional land for housing that in normal circumstances (i.e. where policies are considered up-to-date) might otherwise not have been granted.

Has the Council been able to demonstrate a 5YHLS previously?

Yes. The Council's previous 5YHLS position – published in October 2020 – covered the five-year period from the 1st April 2020 to the 31st March 2025. This concluded that the Council could demonstrate 7.67 years supply.

Does COVID-19 have an impact on the Council's 5YHLS?

- The COVID-19 pandemic continues to have wider impacts on the economy despite the lifting of restrictions. The initial lockdown (from March 2020) had a particular impact on house building given many developers initially mothballed sites. After this, the implementation of social distancing lengthened the time it took developers to build homes. As a result of these factors, the Council had applied a 'COVID discount' to the delivery of sites in its previous 5YHLS position.
- However, housebuilding continued throughout later lockdowns and the housing market is buoyant. The Government have also lifted most legal/social distancing restrictions as vaccines have been rolled out. Therefore, the current and projected impact of the pandemic on the Council's 5YHLS is considered neutral.
- At a national level there are problems with materials shortages and rising costs as well as construction labour shortages¹. These issues were referenced in one of the pro-formas received which indicates it is also being experienced, at least to some degree, at the local level. As the impact of these factors is as yet unknown, and local knowledge from the receipt of pro-formas does not suggest a significant drop in supply as a result, no adjustments have been made on this basis.

Consultation of this document

The Council undertook a consultation of this 5YHLS position statement alongside the corresponding report for Babergh District Council. The purpose of this consultation was to gather additional evidence on sites and seek the views of the community, councillors, and developers in respect of the position. The responses to that consultation have been fully considered and addressed where appropriate in relevant sections of this final position statement.

Structure

- The document is structured as follows with relevant policy discussed in each section of the position statement:
 - Section 2.0 sets out the calculation of the Council's five-year housing requirement;
 - **Section 3.0** provides an overview of what a 'deliverable' site is and how the Council has gone about assessing the deliverability of its sites;
 - **Section 4.0** summarises the Council's housing supply of specific deliverable sites and consultation feedback;
 - Section 5.0 details the Council's assessment of its 'windfall' allowance; and
 - Section 6.0 finally sets out the Council's concluded 5YHLS position.

1.13

¹ https://www.independent.co.uk/news/business/news/uk-economy-recovery-supply-problems-construction-b1913302.html?amp

The Council's Five-Year Housing Requirement

- This section details the calculation of the Council's 5YHLS requirement against relevant national policy and guidance. There are three parts to this calculation, as detailed in national policy, which are set out below:
 - 1 What is the 'basic' five-year requirement?
 - 2 Is there a backlog of supply?
 - 3 What is the appropriate buffer?

What is the 'basic' five-year requirement?

On the appropriate housing requirement for calculating 5YHLS, paragraph 74 of the NPPF (2021) states the following:

"Local planning authorities should identify and update annually a supply of specific deliverable sites sufficient to provide a minimum of five years' worth of housing against their housing requirement set out in adopted strategic policies, or against their local housing need where the strategic policies are more than five years old." (Lichfields emphasis)

- 2.3 The Mid Suffolk Core Strategy Review which contains the Council's strategic policies was adopted in 2012 and is therefore more than five years old. While the Council has prepared a Joint Local Plan with Babergh District Council, this is currently being examined and it is not formally adopted. Furthermore, no further review of the Core Strategy Review has been undertaken since 2012 that has found the housing requirement not to need updating. Therefore, in accordance with paragraph 74 and footnote 41 of the NPPF (2021) the Council must assess whether it has a 5YHLS against its 'Local Housing Need'.
- To determine the Council's Local Housing Need figure, footnote 41 of the NPPF (2021) states that this should be calculated using the 'Standard Method' set out in the PPG.
- 2.5 The Standard Method is a national formula that takes account of both projected housing growth and historic housing under-supply (through an adjustment to the household projections based on housing affordability) within a given area. The formula is detailed as part of the PPG (ID: 2a-004) and the calculation for Mid Suffolk district is detailed at Appendix 2. Since the previous position, the Standard Method has been updated with 20 cities/urban areas required to add an uplift of 35%. This does not apply to Mid Suffolk.
 - This shows that the Standard Method figure for Mid Suffolk district with a 2021 base date is 513 dwellings per annum ('dpa'). The basic five-year requirement is therefore this figure multiplied by five years; which **equals 2,565 units**.

Is there a backlog of supply?

- 2.7 In calculating a 5YHLS requirement there must be an assessment determining whether there has been a shortfall of housing delivery against adopted planned requirements from previous years. This should be calculated from the base-date of the adopted plan and added to the basic-five-year requirement.
- 2.8 However, the PPG (ID: 68-031) confirms that in circumstances where the Standard Method is used to calculate the 'basic' five-year requirement (which is the case for Mid Suffolk) 'Step 2' of

the calculation already factors in past under-delivery by resetting the calculation. Consequently, no backlog of supply should be added to the 'basic' five-year requirement in the case of Mid Suffolk district.

What is the appropriate buffer?

2.9 Paragraph 74 of the NPPF (2021) requires an additional buffer should be added to the five-year requirement. It presents three potential buffers as detailed below:

"The supply of specific deliverable sites should in addition include a buffer (moved forward from later in the plan period) of:

- 5% to ensure choice and competition in the market for land; or
- 10% where the local planning authority wishes to demonstrate a five year supply of deliverable sites through an annual position statement or recently adopted plan(38), to account for any fluctuations in the market during that year; or
- 20% where there has been significant under delivery of housing over the previous three years, to improve the prospect of achieving a planned supply (41)".
- Firstly, this 5YHLS statement is not an 'Annual Position Statement' ('APS') and therefore a 10% buffer is not appropriate for Mid Suffolk district². The appropriate buffer for the district is as a consequence either a default 5% or a 20% buffer.
- A 20% buffer is only appropriate where there "has been a significant under delivery of housing over the previous three years". As per footnote 41 of the NPPF (2021), this is determined by the district's Housing Delivery Test ('HDT') measurement. Where an LPA records an HDT measurement below 85%, footnote 41 requires the addition of a 20% buffer. Should the measurement be above 85%, a 5% buffer is appropriate.
 - The latest HDT (2020) was published in January 2021. Mid Suffolk district recorded a measurement of 118% as detailed in Table 2.1; therefore, a 5% buffer is appropriate for Mid Suffolk.

Table 2.1 Mid Suffolk District Council HDT 2020 Measurement

	2017/18	2018/19	2019/20	Total		
Number of Homes Required	430	585	509	1,524		
Number of Homes Delivered	426	690	451	1,567		
2020 Measurement	103%					
2020 Consequence	None					

Source: MHCLG (published January 2021)

The Council's five-year housing requirement

Bringing the above together the Council's 5YHLS requirement is **2,693 units** in the five-year period from 1st April 2021 to the 31st March 2026 as detailed in Table 2.2 below.

2.13

2.10

² An APS is a report examined by the Planning Inspectorate that can 'confirm' (i.e. fix) an LPAs 5YHLS for a year. However, given policy restrictions, Mid Suffolk district is at present unable to submit an APS for examination.

Table 2.2 Assessment of Mid Suffolk District Council 5YHLS Requirement

Mid Suffolk District Council 5YHLS Requirement					
Annual Requirement	513 dpa				
Basic Five Year Requirement	2,565				
Shortfall	n/a				
Buffer	5%				
Total five-year requirement	2,693 units				

Source: Lichfields Analysis

Therefore, for the Council to be able to demonstrate a 5YHLS it must have a deliverable supply equal to or greater than 2,693 units in the five-year period. The following sections present an assessment of the Council's deliverable supply including a summary of what constitutes a 'deliverable' site.

Housing Supply: The Council's Approach to Demonstrating Deliverability

To demonstrate a 5YHLS, the Council must identify specific 'deliverable' sites sufficient to provide a minimum of five years' worth of housing: in this case 2,116 units between the 1st April 2021 and the 31st March 2026. This section of the 5YHLS position statement considers what a 'deliverable' site is in accordance with policy and guidance. It also details how the Council has gone about demonstrating the deliverability of sites in the district.

Policy and guidance

The definition of 'deliverable'

3.2 A 'deliverable' site is defined in the NPPF (2021) glossary (Annex 2) as:

"To be considered deliverable, sites for housing should be available now, offer a suitable location for development now, and be achievable with a realistic prospect that housing will be delivered on the site within five years. In particular:

a) sites which do not involve major development and have planning permission, and all sites with detailed planning permission, should be considered deliverable until permission expires, unless there is clear evidence that homes will not be delivered within five years (for example because they are no longer viable, there is no longer a demand for the type of units or sites have long term phasing plans).

b) where a site has **outline planning permission for major development, has been** allocated in a development plan, has a grant of permission in principle, or is identified on a brownfield register, it should only be considered deliverable where there is clear evidence that housing completions will begin on site within five years." (Lichfields emphasis)

Unpacking the above definition, to be considered 'deliverable' all sites must be both 'available now' and 'offer a suitable location for development now':

- Being 'available now' means that the site does not have any ownership barriers that will
 impede development. An example of where a site would not be available now would be
 where the site is in multiple ownerships in such a way that it would restrict it coming
 forward now (see PPG ID: 3-019 for more detail).
- Being 'suitable now' refers to whether a site should accommodate housing development. For example, a site may not be considered suitable for housing development if the land is designated as part of Site of Special Scientific Interest or in areas at risk of flooding or coastal change. Where a site has a planning permission or an allocation it is generally considered 'suitable' for housing (see PPG ID: 3-018 for more detail).

In addition, sites must be 'achievable'; which means there is a 'realistic prospect' – the 'central test' of deliverability³ – that it will be delivered at a point in time envisaged: in this case, within the five-year period. As explained in PPG (ID: 3-020) this is "essentially a judgement about the economic viability of the site, and the capacity of the development to complete and ... sell the development over a certain period". In the context of 5YHLS the assessment of whether a site is 'achievable' depends on the size and planning status of the development in question.

3.4

³ As per the 'North Worcestershire Golf Club' planning appeal (ref. 3192918) (IR 14.39 to 14.41)

3.5 The definition of deliverable provides for two categories of sites:

Category A sites:

These are all non-major development sites and major development sites that have a detailed planning permission. These types of sites are inherently more certain of delivering within the five-year period given their planning status and/or size (non-major housing development is defined as a development less than 10 units or development on a site less than 0.5ha in size⁴).

The PPG (ID: 68-007) confirms that these types of sites are considered deliverable 'in principle'. It is only in circumstances where the permission expires or there is 'clear evidence' that homes from these sites will <u>not</u> be delivered in the five-years should these sites no longer be considered deliverable.

· Category B sites:

3.7

Category B sites are those that involve major development without a detailed planning permission: for example, a site with an allocation for housing development only, an extant outline planning permission, or a site with a resolution to grant permission subject to the signing of a S106 agreement. These are sites that are inherently less certain of delivery within the five-year period given a detailed permission must still be approved before homes can be delivered. Consequently, the Council must gather site specific 'clear evidence' for these sites to be considered deliverable.

3.6 The Secretary of State has confirmed his interpretation that the definition of 'deliverable' should not be taken as being a 'closed list'⁵. He stated that "examples given in categories (a) and (b) are not exhaustive of all the categories of site which are capable of meeting that definition" (paragraph B of the Consent Order). Therefore, sites not specifically listed in the definition of deliverable can be found to be 'deliverable' where that site can be shown to be available now, offer a suitable location for development now, and be achievable with a realistic prospect that housing will be delivered on the site within five years'.

What is 'clear evidence' in respect of Category B sites?

There is no complete definition of 'clear evidence'; however, the PPG (ID: 68-007) provides a non-exhaustive list of what type of material can constitutes clear evidence in support of Category B sites. It states:

"Such evidence, to demonstrate deliverability, may include:

- current planning status for example, on larger scale sites with outline or hybrid permission how much progress has been made towards approving reserved matters, or whether these link to a planning performance agreement that sets out the timescale for approval of reserved matters applications and discharge of conditions;
- firm progress being made towards the submission of an application for example, a written agreement between the local planning authority and the site developer(s) which confirms the developers' delivery intentions and anticipated start and build-out rates;
- firm progress with site assessment work; or

⁴ As defined in The Town and Country Planning (Development Management Procedure) (England) Order 2015 and NPPF Annex 2

⁵ See Consent Order for East Northamptonshire Council v Secretary of State for Communities and Local Government (CO/917/2020) - https://cached.offlinehbpl.hbpl.co.uk/NewsAttachments/RLP/CO009192020.pdf

 clear relevant information about site viability, ownership constraints or infrastructure provision, such as successful participation in bids for large-scale infrastructure funding or other similar projects."

Given there is no exhaustive definition of 'clear evidence', it is ultimately a matter of planning judgement as to whether clear evidence is provided. Consequently, there has been debate at a number of planning appeals regarding what does and what does not constitute clear evidence. The Council is well aware of this issue following the 'Woolpit' decision (ref. 3194926), issued in September 2018, in neighbouring Mid-Suffolk district. Here, the Inspector determined that the Council's evidence was lacking against the relevant policy and guidance at that time; resulting in neighbouring Mid-Suffolk being unable to demonstrate a 5YHLS.

Since the Woolpit decision, the relevant PPG guidance has been updated and there have been further appeal decisions that have considered the issue of 'clear evidence', some of these presenting alternative perspectives on particular issues. From a review of appeal precedent, the Council considers the below to be the key points of reference for preparing 'clear evidence':

Deliverability is determined on the content and value of the evidence: not simply the fact that evidence itself has been provided.

As confirmed by the 'Popes Lane' decision, it is the evidential value of the evidence gathered that demonstrates that a development's prospects of delivery are realistic: forming 'clear evidence'. The value of any site-specific evidence is itself dependant on the site's context and the specific circumstances of that site.

While there is no minimum criterion for clear evidence³, the type and form of 'clear evidence' for Category B sites will vary depending on circumstances of the site (e.g. its size or how quickly it is expected to deliver).

By way of example, the type and form of evidence that could be considered robust to demonstrate a 'realistic prospect' for a hypothetical Category (B) site that has outline permission for 50 units and has a reserved matters application pending consideration with an assumed output in line with local lead-in times/build rates will be markedly different to that required for either a large-scale strategic site for 1,500 units that has an allocation but no extant outline permission, or a site that is assumed to be building out sooner and/or more quickly than has typically been the case for comparable sites in the district or elsewhere.

Evidence can also take account of information gathered after the base date (in this case 1st April 2021) as long as it is used to support sites identified as deliverable as of the base date⁹. However, to ensure consistency in the approach to assessing a five-year supply new sites should not be added into the supply of an existing position; instead new sites should only be added once a new position with an updated base date is published.

3 The Council should undertake a critical analysis of whatever evidence is gathered from developers.

In the 'Rectory Farm' decision¹⁰ the Inspector noted that the Council did not simply accept the proforma returns from develops on face-value. Where the Council thought the rates overly ambitious, the rates were altered. This demonstration of critical judgement appeared

3.8

⁶ Appeal ref. 3216104 (IR 23)

⁷ Confirmed in both the 'Popes Lane' (ref. 3216104 (IR 23) and 'Rectory Farm' (ref. 3234204) (IR 32) decisions

⁸ Land to the South of Williamsfield Road (ref. 3207411) (IR 27)

⁹ As the Secretary of State confirmed in the 'Woburn Sands' decision (ref. 3169314) (DL 12) and again in the 'Land at Mitchelswood Farm' decision (ref. 3119171) (IR9.61-9.62)

¹⁰ Appeal ref. 3234204 (IR 32)

to give additional weight to the Council's findings. Another Inspector in the earlier 'Land to the south of Williamsfield Road' decision¹¹ echoed these comments.

The Council's approach to demonstrating the deliverability of its housing supply

3.10 In light of policy and guidance, the below explains the Council's methodology to demonstrating the deliverability of its supply.

All sites included in this calculation have been identified as being deliverable and will make a contribution to the Council's supply in the relevant five-year period. While the evidence post-dates the base date (which is an inevitable product of how annual monitoring is carried out) the Secretary of State recently confirmed that this is accepted given it supported sites identified as deliverable as of the base date¹².

In reviewing the sites, the Council has first removed sites that have a net zero contribution to housing supply and then split up the trajectory between the two Categories of supply: A and B. Following the recent SoS confirmation that the definition of 'deliverable' should not be interpreted as a 'closed list' the Council considers any site not specifically listed in Category A (which are presumed to be deliverable) falls in to Category B (requiring 'clear evidence' to be deliverable). Therefore, the Council has in this assessment included sites that had a resolution to grant planning permission subject to the signing of a S106 at the base date only where these sites are supported by 'clear evidence' at the base date.

Category A

3.11

3.12

3.13

In respect of **Category A** sites, the Council has:

- Split up developments (both major and non-major) into those that have commenced and not-commenced;
- 2 Non-major development (less than 10 units¹⁴) has been split into commenced and noncommenced categories as per step 1. Unless the Council has received site specific evidence the Council has presumed these non-major development sites with live permissions to be deliverable in accordance with policy and guidance¹⁵. It is also anticipated that these sites will deliver within years one to three of the trajectory;
- 3 To ensure the robustness of the supply the Council has removed sites from the supply as follows:
 - a All sites not commenced that where planning permission would have expired by 1st April 2021. It is assumed these have now expired unless the Council has received evidence to the contrary. Unfortunately, due to the impacts of Covid-19 the Council has not been unable to verify the status of development on these sites over the past 12 months (i.e. to confirm if development has commenced or not), therefore, some of these sites may well have commenced but have been removed as a precaution to ensure supply is not overstated. This is a conservative approach and means that there may be some supply from this category which could be included in the future if they have commenced. This step removes 105 units;

¹¹ Appeal ref. 3207411 (IR 27)

^{12 &#}x27;Land to the East of Newport Sands' (ref. 3169314) (Para 12)

¹³ It should also be noted that the Council considers residential conversions via permitted development rights to fall in to Category A as these have a 'detailed' permission from The Town and Country Planning (General Permitted Development) (England) Order 2015. This approach has been endorsed by the Secretary of State in the 'Land to the East of Newport Sands' decision (ref. 3169314) (Para 12)

¹⁴ NPPF Annex 2: Glossary page 68

¹⁵ Annex 2 (NPPF 2021) and PPG (ID: 68-007)

- Commenced non-major sites with older permissions (i.e. would have expired pre-1st April 2020) have been removed where no completions have yet been recorded. These sites would have had at least a year to record a completion since development commenced, but one has not been forthcoming, which could mean a material start was made, but the project has fallen away. As a conservative estimate, it has been assumed these sites will no longer come forward despite there being an extant permission that could be still built out. As above, unfortunately, due to the impacts of Covid-19 the Council has not been unable to verify the status of development on these sites and there may be some supply from this category which could be included in the future.
 - In addition, some major sites with older permissions (akin to the definition above) have been removed where only part of the scheme have been delivered but there has been a continued delay in the remaining dwellings coming forward. This approach is considered more accurate than applying a blanket lapse rate. This step removes 43 units;
- 4 For the remaining major development sites that has commenced, the Council presumes these are deliverable absent evidence to the contrary and have applied local median build rates (unless there is any robust site-specific delivery evidence);
- For the remaining major development that have not commenced, the Council again presumes these are deliverable absent evidence to the contrary. Local lead-in times and median build rates have then been applied to these sites (unless there is any robust site-specific delivery evidence);
- 6 For some of the larger Category A sites expected to deliver beyond the five-year period, the Council has issued a 'Category A proforma' to relevant developers/landowners/agents requesting that they confirm the expected delivery from these sites in the five-year period. A copy of this proforma can be seen at Appendix 3; and
- Finally, a wider consultation has been undertaken on this 5YHLS position statement to gather additional comments on its Category A sites.

Category B

In respect of **Category B** sites, the Council has undertaken an exercise of gathering 'clear evidence' to demonstrate which of these sites are deliverable. As a starting point, each Category B site is considered not to be deliverable and only where the Council is satisfied there is clear evidence in support of the site is it deemed deliverable. Further detail as to how the Council has gathered 'clear evidence' is presented below.

The Council's approach to preparing 'clear evidence' for Category B sites

In light of our analysis of relevant policy and guidance, the Council has sought to gather 'clear evidence' to support the deliverability of its Category B sites.

Where a site with outline permission also had a reserved matters application for housing submitted at the base date – but not determined – the Council considers this to be sufficiently clear evidence in and of itself to demonstrate the site's deliverability (irrespective of whether or not a proforma was returned). This is reasonable because it demonstrates there is firm progress towards the submission of an application (as there is one submitted); it shows there has been firm progress to site assessment work (as such work would have been undertaken for the submission), and provides detail of required infrastructure for the scheme, suggests viability etc. Moreover, these are sites that are suitable now and available now. Developers are unlikely to prepare and submit reserved matters applications – investing significant money in them – if they were not then intent on developing the site out.

3.14

3.15

- 3.17 For all other Category B sites, the Council prepared a 'Category B site proforma'; a copy of which can be seen at Appendix 3. This proforma was sent to the relevant developers, landowners, and agents of Category B sites. As can be seen, the proforma:
 - Confirms to developers/landowners/agents that the Council, as a starting point, approach all Category B sites as not being deliverable;
 - Requires details of the progress being made towards the submission of detailed applications, the discharge of conditions and the progress of site assessment work;
 - Requires details of whether a house builder/s has been secured to develop the site and if not, what progress has been made to do so. This is to consider the capacity of a particular house builder/s and the likely lead-in times if one has not been secured;
 - Asks the respondent to provide their anticipated build-out trajectory for the site and importantly to justify why the rates suggested are reasonable. For example, details are requested on how many outlets are likely to be delivering from the site and the levels of affordable housing: both of which are known to impact delivery rates¹⁶; and
 - Requires details of key risks in achieving the identified trajectory. This includes questions regarding whether the site is available now; relevant viability information; relevant infrastructure information; and the potential continuing impact of the COVID-19 pandemic.
- 3.18 The Council considers that the proforma seeks to ascertain a variety of site-specific evidence that, taken together, will be of a high-evidential value sufficient to demonstrate the deliverability of a full range of Category B sites where they are to be included. The questions not only expand upon the examples of what constitutes 'clear evidence' in the PPG (ID: 68-007) but they are written to be deliberately direct in order to elicit firm and detailed responses.
- 3.19 Crucially as made clear on the proforma the Council has undertaken its own assessment of the proforma returns. This is to consider whether the evidence provided is realistic and robust. In addition, the Council has undertaken a wider consultation on this position statement to gather additional comments on the deliverability of its sites.
- 3.20 Finally, the following should be noted:

3.21

- 1 There may be sites where there is a body of evidence in support of its deliverability other than a proforma or a reserved matters application submitted before the base date that in the Council's view constitutes clear evidence (for example, planning history, previous proformas, officer knowledge); and
- There may be Category B sites that local residents are aware of but that are not included in the supply. The reason for this is because the Council must be able to evidence its Category B supply in accordance with the relevant tests. While the Council may anticipate a site will come forward in the five-year period that is not the test of 'deliverability'. Where the Council has not been able to gather sufficient 'clear evidence' in support of Category B sites it cannot count said sites delivery to the 'deliverable' supply¹⁷. Furthermore, some sites may have been approved after the base date which are also not included.

How has the Council assessed and applied lead-in times and build rates for both Category A and B sites?

The Council has undertaken a local analysis of developments across both Mid Suffolk and Babergh districts to benchmark lead-in times and build rates for differing site sizes. This local

¹⁶ As detailed in Lichfields research 'Start to Finish' (second edition) published in February 2020

¹⁷ For example, the 'Land East Of The Constable Country Medical Centre, Heath Road, East Bergholt' (75 units).

analysis has also supplemented with national evidence detailed in Lichfields' research 'Start to Finish' (second edition) published in February 2020. These together:

- Provide a benchmark to assess whether proforma returns are realistic taking account of additional detail provided that could justify higher rates; and
- Provide statistical averages that can be applied in the Council's trajectory to sites (by size) where the developer/landowner has not provided expected delivery rates.

This analysis is fully detailed in Appendices 4 and 5; however, Table 3.1 and Table 3.2 below details a summary of the findings. In the table:

- Lead-in Time (1) = the time from validation of first application to first completion; and
- Lead-in Time (2) = the time from approval of first detailed permission to first completion.

Table 3.1 Local Lead-in Time Analysis

Site Size	Lead-in Time (1)		Lead-in ¹	Sample Size	
	Mean Median		Mean Median		
10-99 dwellings	3.3 years	2.8 years	2.0 years	1.7 years	40
100-499 dwellings	3.9 years	3.5 years	1.7 years	1.6 years	13

Source: Babergh District Council / Mid-Suffolk District Council / Lichfields Analysis

Table 3.2 Local Build Rate Analysis

Site Size	Build Rate Averages	Build Rate Medians	Sample Size
10-49 dwellings	14 dpa	13 dpa	16
50-99 dwellings	29 dpa	32 dpa	8
100-499 dwellings	33 dpa	33 dpa	8

Source: Babergh District Council / Mid-Suffolk District Council / Lichfields Analysis

The median lead-in times and build-rates have been applied in the accompanying trajectory to sites where the Council has no site-specific information or where the Council considers proposed rates/lead-in times to be overly optimistic. The median is used as the benchmark given this is the mid-point scheme: accounting for a distribution of data that is not equal around the average.

The Council monitors build rates and lead-in times together with Mid-Suffolk. The areas are broadly similar with many developers operating in both Districts. While there are currently different policy structures, the Councils are preparing a Joint Local Plan and currently share a development management team. Importantly, measuring across both districts provides a larger dataset of local lead-in times and build rates which helps smooth out any outliers in the data. Therefore, the data provides a more realistic benchmark of how long it takes developments to come forward across two broadly comparable districts. The Council is therefore satisfied that reviewing build rates across both Districts is robust.

It should be noted that the assessment of build rate analysis does not include completions recorded in the 2020/21 monitoring year. This was a unique year affected by the COVID-19 pandemic. A full justification of why the Council has taken this approach is in Appendix 5 and below. The lead-in times have been slightly updated to include some additional sites from our previous analysis which had first completions after the 1st April 2020.

3.22

3.23

3.24

How has the Council considered the impact of the COVID-19 pandemic in its assessments for both Category A and B sites?

The below sets out the Council's consideration and approach to assessing the potential impact COVID-19 will have on delivery in the district over the next five-year period. This includes an updated review of market signals and appeal precedent in terms of calculating 5YHLS post-COVID.

The Council's previous approach

3.26

3.27

3.28

3.29

3.30

In the Council's 2020 5YHLS position, a COVID-19 discount was applied. This was to account for the impact of the initial lockdown (where many developers mothballed sites) and once this was over, a reduction in delivery output given new social distancing requirements. The discount comprised:

- It was assumed that a developer's capacity to build would only be at most 55% of a normal year (i.e. a 45% discount to its capacity¹⁸). This discount was based on a review of market intelligence (both local and national) and only applied to the 2020/21 monitoring year; after which it was assumed output would be back to 100%; and
- Where sites not commenced were expected to start delivering units in 2020/21 (based on median lead-in times) the Council also assumed delivery would instead start in 2021/22 instead. This was to account for potential delays in bringing forward sites during the pandemic.

Updated market intelligence

The Council has continued to engage with developers regarding the impact of the pandemic (including through this 5YHLS evidence gathering exercise). As of now, many are reporting that they are operating at normal levels of capacity with issues related to the availability of labour and materials noted as risks to delivery; not the direct impacts of COVID-19 itself (i.e. social distancing or lockdowns).

Nationally, there has been a significant rise in house prices with England seeing a 13.3% jump in the average house price in the year to June 2021¹⁹. This appears to have been driven in part by changes in how people want to live (as a result of the pandemic) but also a stamp duty holiday which has now ended. At a national level there are problems with materials shortages and rising costs as well as construction labour shortages. As the impact of these factors is as yet unknown, and local knowledge from the receipt of pro-formas does not suggest a significant drop in housing supply as a result, no adjustments have been made on this basis.

Looking forward, a number of developers have provided trading updates including:

Barratt's trading update on the 14th July 2021 noted a successful recovery of completions; up 26.8% last year and only 3.4% below 2019 levels. They are forecasting strong future delivery and are seeking to increase development capacity. This is a significantly more upbeat position than its 6th July 2020 update which noted a yearly drop of 29.4% in completions to March 22nd 2020. It also noted that its sites open at that time were only

¹⁸ Accounting for an initial three-month period (from April to June 2020) where the Council took a 'worst-case' position that no completions would have been recorded during the main period of lockdown. Then for the remaining nine-month period (from July 2020 to the end of March 2021) it was assumed delivery output would be 75% of normal rates given social distancing requirements on construction sites. This is made up of no delivery for three months, followed by 9 months of delivery at only 75% of normal rates of delivery, equivalent to 6.75 months delivery (75% of 9 months). Cumulatively this amounts to a loss of 3 months + 2.25 months delivery, 5.25 months / 12 months = a total reduction in delivery of 43.75%.

- operating at c.75% of construction levels prior to lockdown given social distancing requirements.
- 2 Taylor Wimpey Business Update of the 4th August 2021 notes that it had a record first half year performance with completions up 166% compared to the first half of 2020. A full year of completions are anticipated for the 2021 year at the upper end of the guidance range.
- Persimmon's update on the 8th July 2021 notes that completions for the first half of 2021 were only 2.3% below that recorded in 2019 with build rates having returned to pre-COVID levels by the end of June 2020. Again, this is a far more positive position that its May 2020 updated where it noted sites open were at 65% of production capacity.
- 4 Berkeley's Annual Report (published 30th July 2021) notes that they are seeking to increase production; trying to achieve a 50% increase in 2024/25 compared to 2018/19 levels. This projects a strong outlook for the future.
- 5 Bellway's Trading Update published on the 10th August 2021 noted that completions recorded have increased by 34.8% and were now only 6.9% below 2019 levels.
- 6 Redrow's Trading Update of the 10th February 2021 notes that completions were 20% ahead of forecast. There were some ongoing impacts of self-isolation; but the situation was improving.
- 7 Vistry's Trading Update 7th July 2021 noted they were significantly ahead of their expected position. First half completions had risen 153% compared to 2020 and sales rates had increased. It expects to deliver 40% more homes in FY2021 than in FY2020.

The Council's approach now

- Taking the above together, no COVID-19 discount will be applied in this 5YHLS position. Most developers appear to be operating at or very near to pre-COVID capacity. A vaccine programme has been rolled out in the past year, the housing market is strong, and the future outlooks of developers are upbeat. There remain longer terms risks associated with the pandemic but given the situation and outlook now, the Council considers it unreasonable to apply a similar discount to that which it applied last year.
- Given this conclusion, the Council has not re-analysed local build rates including 2020/21 completions. With developers now back to full capacity, adding these figures in would artificially lower future expected completions. See Appendix 5 for more information.

Conclusions

Overall, the Council has undertaken a thorough review of policy, guidance, and appeal precedent to determine the 'deliverability' of its sites. From this, the Council considers it has a robust but conservative methodology to taking account of a full range of factors. The next section details the findings of the Council from a full deliverability review of its supply trajectory.

The Council's Five-Year Housing Supply: Specific Sites

The below summarises the findings of the Council's full deliverability review of housing supply reviewed in accordance with the methodology set out in Section 3.0. A separate table of housing supply accompanies this position statement detailing year-by-year completions. This includes key site information and a summary detailing why the Council considers each individual site to be deliverable. In addition, the returns from both the Category A and B proformas are included at Appendix 6.

Proforma and consultation feedback

- The Council issued Category A proformas and Category B proformas to relevant developers/landowners/agents. In total, 13 sites have proforma returns which can be viewed at Appendix 6.
- Further feedback was provided regarding the sites' deliverability as part of the consultation of this position statement. This has been considered and taken into account on individual sites.

Category A Sites

The below summarises the Category A supply that the Council has identified. As per the review of policy and guidance in Section 3.0 of this position statement, these are sites that have a detailed planning permission and are presumed to be deliverable. Site-specific delivery rates and site commentary is included in the accompanying Mid Suffolk 5YHLS Trajectory (2021).

Major (Commenced)

In total, the Council has identified 43 major development sites that have already commenced development and are considered to be deliverable. Across the five-year period these are expected to deliver 2,416 units.

Table 4.1 Major Development Sites Ex	spected Five-Year Delivery (Commenced)
--------------------------------------	--

РР Туре	No. Sites	Delivery in Five-Year Period						
		2021/22	2022/23	2023/24	2024/25	2025/26	Total	
Full PP	23	308	221	182	124	60	895	
Reserved Matters	20	377	467	383	238	56	1,521	
Permitted Development	0	0	0	0	0	0	0	
Total	43	685	688	565	362	116	2,416	

Source: Mid Suffolk District Council / Lichfields

Non-Major (Commenced)

In total, the Council has identified 236 non-major development sites that have already commenced development and are considered to be deliverable as of the base date. Across the five-year period these are expected to deliver 376 units. Given these are non-major development sites relating to development of nine or less units, it has been assumed that the majority will be built out in 2021/22.

Table 4.2 Non-Major Development Sites Expected Five-Year Delivery (Commenced)

РР Туре	No. Sites	Delivery in Five-Year Period						
		2021/22	2022/23	2023/24	2024/25	2025/26	Total	
Full PP	164	243	0	0	0	0	243	
Reserved Matters	49	104	0	0	0	0	104	
Permitted Development	23	29	0	0	0	0	29	
Total	236	376	0	0	0	0	376	

Source: Mid Suffolk District Council / Lichfields

Major (Not-Commenced)

In total, the Council has identified 16 major development sites that have not yet commenced development but are considered to be deliverable as of the base date. Across the five-year period these are expected to deliver 690 units.

Table 4.3 Major Development Sites Expected Five-Year Delivery (Not-Commenced)

PP Type	No. Sites	Delivery in Five-Year Period					
		2021/22	2022/23	2023/24	2024/25	2025/26	Total
Full PP	5	31	34	16	13	0	94
Reserved Matters	11	95	198	178	74	51	596
Permitted Development	0	0	0	0	0	0	0
Total	16	126	232	194	87	51	690

Source: Mid Suffolk District Council / Lichfields

Non-Major (Not-Commenced)

- 4.8 In total, the Council has identified non-major development sites that have not yet commenced development but are considered to be deliverable as of the base date. Across the five-year period these are expected to deliver 636 units.
- 4.9 For non-major development, the Council has assumed that non-implemented sites with full planning permission, reserved matters, or permitted development right prior approvals will deliver in Year two (2022/23). Non-major permissions with outline permission are assumed to deliver in Year three (2023/24) to account for the need to gain reserved matters approval before commencement.

Table 4.4 Non-Major Development Sites Expected Five-Year Delivery (Not-Commenced)

PP Type	No. Sites	Delivery in Five-Year Period					
		2021/22	2022/23	2023/24	2024/25	2025/26	Total
Full PP	170	0	331	0	0	0	331
Reserved Matters	31	0	57	0	0	0	57
Outline Permission	72	0	0	170	0	0	170
Permitted Development	41	0	78	0	0	0	78
Total	314	0	466	170	0	0	636

Source: Mid Suffolk District Council / Lichfields

Category B Sites

4.10

4.11

4.12

From the Council's review, there are 16 deliverable Category B sites based on the evidence available. The reasoning for each site is set out in the accompanying Mid Suffolk table of housing supply. Of these, the Council received a proforma for two sites. All 16 sites had a reserved matters application submitted as of the base-date.

Finally, it should be noted that the Council reviewed a further 33 Category B sites (totalling 1,903 units) that currently have an extant outline planning permission: some of which had only recently been approved as of the base date. While proformas were sent to relevant developers/landowners/agents, none were returned. The Council has therefore not considered these as being deliverable for the purposes of this assessment.

Table 4.5 Category B Sites Expected Five-Year Delivery

PP Type	No. Sites	Delivery in Five-Year Period					
		2021/22	2022/23	2023/24	2024/25	2025/26	Total
Outline Permission	16	0	7	230	368	276	881
S106	0	0	0	0	0	0	0
Total	16	0	7	230	368	276	881

Source: Mid Suffolk District Council / Lichfields

The Council's supply from specific sites

Taking the above together, the Council has total deliverable supply of 4,999 units from 625 specific sites. This comprises both Category A and B development from major and non-major sites and 56% of the development is expected to be delivered in the five-year period are on sites that have already commenced as of the base date.

Table 4.6 Mid Suffolk District Council Deliverable Supply

РР Туре	No. Sites	Delivery in	Delivery in Five-Year Period				
		2021/22	2022/23	2023/24	2024/25	2025/26	Total
Category A (Commenced)	279	1,061	688	565	362	116	2,792
Category A (Non-Comm)	330	126	698	364	87	51	1,326
Category B	16	0	7	230	368	276	881
Total	625	1,187	1,393	1,159	817	443	4,999

Source: Mid Suffolk District Council / Lichfields Analysis

The Council's Five-Year Housing Supply: Windfall Allowance

5.1 This section considers the appropriate windfall allowance for Mid Suffolk district in accordance with policy and guidance.

Policy and guidance

The NPPF (2021) permits Council's to include an allowance for windfall (i.e. unplanned for) development. Paragraph 71 states:

"Where an allowance is to be made for windfall sites as part of anticipated supply, there should be compelling evidence that they will provide a reliable source of supply. Any allowance should be realistic having regard to the strategic housing land availability assessment, historic windfall delivery rates and expected future trends..."

The PPG contains little specific guidance for calculating a windfall allowance. In respect of 'housing and economic land availability assessments', it simply states that an allowance may be justified subject to 'compelling' evidence (ID: 3-023). More related to demonstrating a 5YHLS, the PPG also explains what information an APS needs to include (ID: 68-014). This states that APSs should include details of permissions granted for windfall development by year and how this compares with the windfall requirement.

Windfalls: methodology and past rates

- 5.4 The methodology for calculating the districts windfall allowance remains in the main consistent with that in the previous 5YHLS reports. Previous windfall development over the past seven years has been analysed and in doing so the following have been removed from the assessment:
 - Sites in residential gardens (given policy aims to restrict such development subject to policy tests i.e. emerging policy LPo₅); and
 - 2 Major development (i.e. 10 or more dwellings in size) as these sites would be expected to be allocated in the emerging plan and in the future would not be termed 'windfall' supply.
- 5.5 Further to the above, it has been established that the Council does not hold complete records to allow identification of all windfall sites for fewer than ten dwellings granted on appeal.
- 5.6 Reviewing small site windfall completions data from 2014/15 stripping out garden land and major development the Council has on average delivered 95 dpa. This represents 21% of all completions.

Table 5.1 Small Site Windfall Delivery in Mid Suffolk

Monitoring Year	Net Completions	Small Site Windfall Completions (Not including Garden Land or major development)	% of Net Completions
2014/15	416	133	32%
2015/16	304	40	13%
2016/17	305	95	31%
2017/18	426	60	14%
2018/19	690	150	22%
2019/20	433	84	19%
2020/21	563	103	18%
Totals	3,137	655	21%
Average	448	95	21%

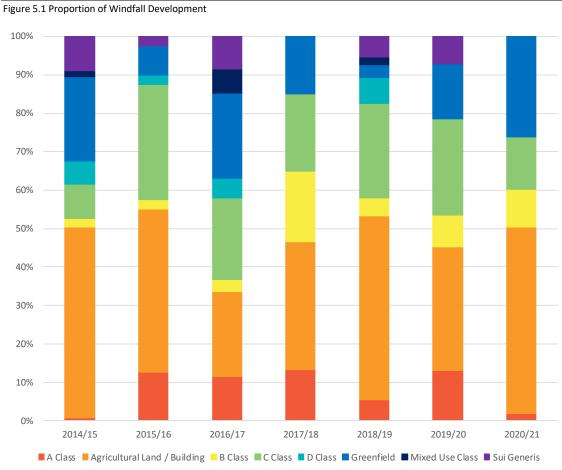
Source: Mid Suffolk District Council / Lichfields Analysis

Sources of windfall

5.8

5.7 Fundamental changes have been made to the Use Classes Order that came into effect on the 1st September 2020. The primary change was the combination of various A, D, and some B class development into a new 'E' Class allowing greater flexibility to move between uses. Furthermore, additional permitted development rights are being implemented – including the ability to demolish vacant office buildings and rebuild them with residential uses and rights to extend purpose-build residential blocks to accommodate new units. At this stage, it is still unclear how these changes will impact future levels of windfalls given there is no previous trend data or a local capacity study to make a robust future projection. To ensure consistency with previous analysis, the Council has monitored windfalls based on the former Use Classes.

Reviewing recent completions, there are a variety of sources of windfall development in the district. Figure 5.1 and Table 5.2 show a breakdown of the sources of windfall development (excluding garden development). As shown in Table 5.2, in the last seven years, the largest proportions of windfall development have come from agricultural buildings/land, sites which have previously been in C-Use Class, and greenfield sites.



Source: Mid Suffolk District Council / Lichfields Analysis *note this graph refers to the previous Use Classes.

Table 5.2 Breakdown of Windfall Development in Mid Suffolk District Since 2014/15

Source of Windfall	Total Delivery	Proportion of Total Windfall development
A Use Class	39	7%
Agricultural Buildings / Land	176	31%
B Use Class	74	13%
C Use Class	128	23%
D Use Class	23	4%
Greenfields	78	14%
Mixed Use Class	78	4%
Sui Generis	25	4%

Source: Mid Suffolk District Council / Lichfields Analysis *note this table refers to the previous use classes.

Given the rural nature of the district and changes in modern agriculture it is reasonable to 5.9 assume that windfall completions on previous agricultural buildings and greenfield sites will continue to provide a consistent source of windfall supply. It is also expected that windfall completions on B Use Class buildings will continue to provide a modest contribution due to permitted development rights, as can development from former C Use Class buildings.

Based on historical trends, the following sources of windfall development have been deemed to 5.10 be inconsistent on an annual basis or very minor in nature. As such they have been removed from the windfall calculation as they are not a reliable source of supply:

- A Use Classes (old use class definition);
- D Use Classes (old use class definition);
- Mixed Use Classes; and
- Sui Generis.

When removing these sources, Figure 5.2 details the windfall completions by year from what the 5.11 Council considers 'reliable' sources of windfall development. On average, the Council has delivered 78 dpa from these sources of windfall; albeit with large peaks of development in 2014/15, 2018/19 and 2020/21.

Figure 5.2 'Reliable' Windfall Development 140 120 100 'Reliable' Windfall Completions 80 60 40 20 33 65 52 121 67 101 0 2014/15 2015/16 2016/17 2017/18 2018/19 2019/20 2020/21

Source: Mid Suffolk District Council / Lichfields Analysis

5.12

Consistent with the previous two 5YHLS position statement (September 2019 and October 2020) the windfall allowance has only been included in years four and five to reflect an assumed three-year implementation period of planning permissions from windfall developments. This is to ensure no double counting occurs with current, live permissions. Based on the analysis above, it is concluded that there is compelling evidence that a conservative windfall allowance of at least 70 dpa in years four and five is justified and reasonable.

While a higher figure than past trends may be justified – for example, accounting for the likely increase from E-Class to C3 as a result of Class MA permitted development – these impacts are as yet unknown in this area and the approach taken is considered more prudent and factors in some of the uncertainty surrounding future windfalls in light of changes to the Use Classes Order and the greater flexibility to move between uses.

Conclusion

On the basis of the above assessment the Council considered there is compelling evidence that a windfall allowance of at least **70 dpa** for years four and five.

The Council's Five-Year Housing Land Supply Position

6.1 The below summarises Mid Suffolk District Council's concluded 5YHLS position for the relevant five-year period from the 1st April 2021 to the 31st March 2026.

Summary

The Council's five-year requirement

As detailed in Section 2.0, the five-year requirement is 2,693 dwellings across the five-year period. This is on the basis of the Standard Method annual requirement of 513 dpa plus a 5% buffer.

Table 6.1	Mid Suffolk	District	Council 5\	HLS Require	ment
I able 0.1	IVIIU JUITUIN	DISTILL	Council 31	TILS NEGULIE	HICHL

Mid Suffolk District Council 5YHLS Requirement				
Annual Requirement	513 dpa			
Basic Five Year Requirement	2,565			
Shortfall	n/a			
Buffer	5%			
Total five-year requirement	2,693 units			

Source: Lichfields Analysis

The Council's deliverable supply

- 6.3 The Council has undertaken a thorough review of its housing supply to identify specific 'deliverable' sites. These have been identified through the Council's annual monitoring process and are supported by 'clear evidence' where necessary.
- As explained in this position statement and evidence in its appendices, the Council's process of identifying and evidencing the 'deliverability' of its sites has taken account of relevant policy, guidance and planning precedent. It has also been informed by a review of local and national lead-in times and build-out rates. Overall, an extremely cautious approach has been taken in respect of reviewing the deliverability of sites as summarised below:
 - As per the methodology at Paragraph 3.13 of this position statement, non-major sites which have commenced development, but where there have been no recorded completions in over a year have been removed from the assessment. The Council has been unable to verify the status of all non-major sites due to the limitations of Covid-19 and to avoid overstating supply these sites have been removed as a cautious approach.
 - Where there are discrepancies with previous completions, i.e. the developer identifies fewer dwellings are left to complete than the Council, the lower figure has been used (i.e. the Needham Chalks Ltd site).
 - 3 Suggested build out rates and lead in times from proforma returns were not uncritically applied. Instead a review of the return was undertaken to consider whether the evidence justified higher than median rates.
- From this exercise, the Council considers it can demonstrate a supply of 4,999 units from specific sites. This position statement also provides compelling evidence that a windfall allowance of at least 70 units in years four and five is also justified. In total, the Council's five-year supply is therefore 5,139 units as detailed in Table 6.2.

Table 6.2 Mid Suffolk District Council Deliverable Supply

Source of Supply	Supply (units)
Category A (Commenced)	2,792
Category A (Not Commenced)	1,326
Category B	881
Windfall Allowance	140
Total Supply	5,139

Source: Mid Suffolk District Council / Lichfields Analysis

The Council's concluded 5YHLS position

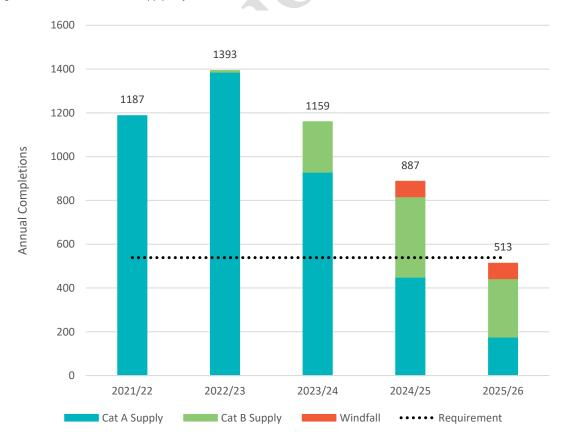
On the basis of the above, the Council can demonstrate 9.54 years supply between the 1st April 2021 to the 31st March 2026 as detailed in Table 6.3.

Table 6.3 Mid Suffolk District Council's 5YHLS Position between 1st April 2021 to 31st March 2026

Five-Year Requirement	2,693 units
Total Supply	5,139 units
Years Supply	9.54 years
Surplus/Deficit	+2,446 units

Source: Mid Suffolk District Council / Lichfields Analysis

Figure 6.1 Mid Suffolk Five-Year Supply Projection



Source: Mid Suffolk District Council / Lichfields

Scenario testing

6.7 While not required by national policy, the Council has considered a number of scenarios in order to stress-test the concluded 5YHLS position.

Scenario 1 – Local Plan requirement

- The Council has submitted a Joint Local Plan with Babergh which is planning for an annual requirement of 535 dpa for Mid Suffolk. This requirement was based on Mid Suffolk Districts' local housing need (assessed using the standard method). The inputs to that calculation change depending on the base year and affordability ratio. At that time, the district's local housing need was slightly higher.
- In accordance with policy and guidance, the current local housing need figure which is below that being advanced in the Joint Local Plan should be used. Notwithstanding, the Council would still be able to demonstrate 9.15- years supply if the Council's Joint Local Plan annual local housing need was used, as it would be if the plan were adopted in its current form. Note that in this scenario, no backlog is added as one has not accrued to date during the proposed plan-period.

Table 6.4 Mid Suffolk District Council's 5YHLS: Stress Test Scenario 1

Five-Year Requirement (Local Plan Requirement +	2,809
5% buffer)	
Total Supply	5,139
Years Supply	9.15 years
Surplus/Deficit	+2,330

Source: Mid Suffolk District Council / Lichfields Analysis

Scenario 2 – 10% buffer

6.10

As detailed in Section 2.0 of this position statement, a 10% buffer would only apply should the Council wish to confirm its supply. In this Scenario, the Council would be able to demonstrate 9.11 years supply as detailed below.

Table 6.5 Mid Suffolk District Council's 5YHLS: Stress Test Scenario 2

Five-Year Requirement (10% buffer)	2,822
Total Supply	5,139
Years Supply	9.11 Years
Surplus/Deficit	+2,318

Source: Mid Suffolk District Council / Lichfields Analysis

Scenario 3 – 20% buffer

As detailed in Section 2.0 of this position statement, a 20% buffer would be imposed on the Council should its 2020 HDT (due to be published in November 2021) measurement be less than 85%. The Council does not anticipate this will occur given the 2020/21 completions recorded. However, should for whatever reason a 20% buffer be imposed the Council would be able to demonstrate 8.35 years supply as detailed below.

Table 6.6 Mid Suffolk District Council's 5YHLS: Stress Test Scenario 3

Five-Year Requirement (20% buffer)	3,078
Total Supply	5,15539
Years Supply	8.35 years
Surplus/Deficit	+2,061

Source: Mid Suffolk District Council / Lichfields Analysis

Scenario 4 – Small sites lapse

There is no explicit requirement in either policy or guidance to apply a lapse rate to small sites, however in some cases LPAs have considered it appropriate. In the case of Mid Suffolk the Council has not applied such a lapse rate to its 5YHLS in previous assessments because a detailed analysis of the supply has removed all sites which have any potential for non-delivery. Notwithstanding, the below sets out three scenarios whereby a lapse rate of either 5%, 10%, or 20% has been applied to all non-major small sites that have not commenced (which currently totals 1,012 units) plus the small sites already removed as per Stage 3 (see Paragraph 3.13 of this position statement) of calculating the Council's total Category A supply (which totals 105 units). These sites are added back in, otherwise the Council would be applying a double lapse rate as part of this exercise.

The below scenario is not advanced by the Council as the basis for its 5YHLS assessment, but the exercise serves as a demonstration of the Council's robust supply.

Table 6.7 Mid Suffolk District Council's 5YHLS: Stress Test Scenario 4

Small Site Lapse Rate	5% SS Lapse	10% SS Lapse	20% SS Lapse
Five-Year Requirement (5% buffer)	2,693	2,693	2,693
Total Supply (Applying SS Lapse)	5,088 units	5,038 units	4,937 units
Years Supply	9.45 years	9.35 years	9.16 years
Surplus/Deficit	+2,395 units	+2,345 units	+2,243 units

Source: Mid Suffolk District Council / Lichfields Analysis *figures rounded

As part of the previous position's consultation, some respondents advocated applying a lapse rate to the small site delivery. The Council has not applied a lapse rate historically and no Inspector has recommended for one to be applied. The test of deliverability is clear, that small sites with an extant permission are presumed deliverable and there is no requirement to apply a lapse rate to this supply.

Furthermore, the Council also stripped out small sites that had commenced with historical permissions (see Stage 3, Paragraph 3.13 of this position statement). These are sites that may have had a material start on site but may not have delivered a unit for a considerable period of time. Doing this, in effect applies a lapse rate given these sites would be treated as deliverable against the policy definition. Thus, the Council is not applying an additional lapse rate, partly to avoid double counting.

6.12

Appendix 1 Glossary of Terms



Annual Position Statement (APS): A document prepared by a Local Planning Authority with engagement with local developers/landowners/interested parties that is submitted to the Planning Inspectorate. This can 'confirm' a Local Planning Authority's Five-Year Housing Land Supply position for up to a year.

A Use Class: This was a former use-class of premises for shops, financial and professional services, restaurants and cafes, drinking establishments or hot food takeaways. Most of the former A Class uses are now Class E.

Build Rate: The annual build-out rate of new dwellings on a site.

B Use Class: Use of premises for business, general industrial or storage and distribution as described in the Town and Country Planning (Use Classes) (Amendment) (England) Regulations 2020.

Condition Discharge Application: A type of application where a condition in a planning permission or a listed building consent requires details of a specified aspect of the development (which was not fully described in the original application) to be approved by the local planning authority before the development can begin. This is also commonly known as 'discharging' conditions.

Core Strategy: The Core Strategy is one of the development plan documents forming part of a local authority's Local Plan (formerly the Local Development Framework). It sets out the long-term vision for the area, the strategic objectives, and the strategic planning policies needed to deliver that vision.

Conditions (or 'planning condition'): A condition imposed on a grant of planning permission (in accordance with the Town and Country Planning Act 1990) or a condition included in a Local Development Order or Neighbourhood Development Order.

C3 Use Class: Use of premises as a 'dwelling house' by a single person or by people living together as a family; or by no more than six people living together as a single household, as described in Town and Country Planning (Use Classes) (Amendment) (England) Regulations 2020.

Deliverable: As defined in Annex 2 of the National Planning Policy Framework (2019):

"To be considered deliverable, sites for housing should be available now, offer a suitable location for development now, and be achievable with a realistic prospect that housing will be delivered on the site within five years. In particular:

a) sites which do not involve major development and have planning permission, and all sites with detailed planning permission, should be considered deliverable until permission expires, unless there is clear evidence that homes will not be delivered within five years (for example because they are no longer viable, there is no longer a demand for the type of units or sites have long term phasing plans).

b) where a site has outline planning permission for major development, has been allocated in a development plan, has a grant of permission in principle, or is identified on a brownfield register, it should only be considered deliverable where there is clear evidence that housing completions will begin on site within five years."

Detailed Planning Permission: A planning permission that can be implemented (i.e. a full planning permission or a site with both an outline permission and reserved matters approval).

Development Plan: A document setting out the local planning authority's policies and proposals for the development and use of land and buildings in the authority's area. This

includes adopted Local Plans and neighbourhood plans, and is defined in section 38 of the Planning and Compulsory Purchase Act 2004.

D Use Class: This was a former use class for use of premises including non-residential institution or for assembly and leisure. D class uses are now either E class, Sui Generis, and F.2 use.

Dwellings per Annum (dpa): The rate at which a site builds out per year.

E Use Class: A new use class covering a wider range of commercial, business and services uses. For example, shops and offices. Described in the Town and Country Planning (Use Classes) (Amendment) (England) Regulations 2020.

First Housing Completion: The date of the first housing completion on site.

Five Year Housing Land Supply (5YHLS): Paragraph 74 of the National Planning Policy Framework (2019) requires Local Planning Authorities to be able to demonstrate five years' worth of housing: known as a Five Year Housing Land Supply.

Housing Delivery Test (HDT): As defined in Annex 2 of the National Planning Policy Framework (2019) as a mechanism which measures net additional dwellings provided in a local authority area against the homes required, using national statistics and local authority data. The Secretary of State should publish the Housing Delivery Test results for each local authority in England every November. The outcome of which determines whether a 5% or 20% buffer is applied to the five-year land supply requirement.

Lead-in Time: This measures the period up to the first housing completion on site from the submission date of the first planning application made for the scheme.

Local Housing Need (LHN): The number of homes identified as being needed through the application of the Standard Method set out in national planning guidance (or, in the context of preparing strategic policies only, this may be calculated using a justified alternative approach as provided for in paragraph 60 of this Framework) as defined in Annex 2 of the National Planning Policy Framework (2019).

Local Plan: Defined in Annex 2 of the National Planning Policy Framework (2019) as a plan for the future development of a local area, drawn up by the local planning authority in consultation with the community. In law this is described as the development plan documents adopted under the Planning and Compulsory Purchase Act 2004. A local plan can consist of either strategic or non-strategic policies, or a combination of the two.

Local Plan Allocation: Sites identified within a Local Plan for housing, industry or other use that identifies a specific area of land to be developed within the time period of the Plan.

Local Planning Authority: The local authority that exercise planning powers (i.e. determines local planning applications and prepares planning policy).

Mixed Use Class: Use of premises which provides a mix of complementary uses, such a residential, community and leisure uses, on a site or within a particular area.

National Planning Policy Framework (NPPF): sets out government's planning policies for England and how these are expected to be applied. The most recent NPPF was published in July 2021.

National Planning Practice Guidance (Guidance): The National Planning Practice Guidance ('PPG') adds further context to the NPPF.

Net Completions: Measures the absolute increase in stock between one year and the next, including other losses and gains (such as conversions, changes of use and demolitions).

Outline Planning Permission: A general application for planning permission to establish that a development is acceptable in principle, subject to subsequent approval of detailed matters.

Pre-Commencement Condition: A condition imposed on a grant of planning permission (in accordance with the Town and Country Planning Act 1990) or a condition included in a Local Development Order or Neighbourhood Development Order which must be discharged prior to commencement of development.

Reserved Matters Application (RM): The application for approval of reserved matters should be made after the grant of outline planning permission and should deal with some or all of the outstanding details of the outline application proposal, including appearance, means of access, landscaping, layout and scale.

Start on Site: The point at which site works commence.

Sui Generis: Uses of land and buildings which do not fall within a specified use class of Town and Country Planning (Use Classes) (Amendment) (England) Regulations 2020.

Windfall Sites: Defined in Annex 2 of the National Planning Policy Framework (2019) as Sites not specifically identified in the development plan.

Windfall Allowance: An allowance made in the five-year land supply for windfall sites (as defined above).

Appendix 2 Standard Method Calculation for Mid Suffolk District Council (2021)



The below details the calculation of the Standard Method figure for Mid Suffolk district in accordance with the latest PPG (see ID: 2a-004).

Step 1 – Setting the baseline

The districts 2014-based housing projections²⁰ are:

- 40,096 households in 2021
- 43,108 households in 2031

Therefore, 4,012 new households are projected in the district during this period. This equates to an average of 401 new households per year.

Step 2 - An adjustment to take account of affordability

The districts median workplace-based affordability ratio (i.e. the ratio of workplace-based earnings to house prices) is 8.47. Given this is over 4, the following adjustment is required.

The adjustment factor is calculated using the following formula:

Figure 6.2 Adjustment Factor Formula - Standard Method

$$Adjustment\ factor = \left(\frac{Local\ affordability\ ratio\ -4}{4}\right)x\ 0.25 + 1$$

Source: National Planning Policy Guidance (ID: 2a-004)

Therefore, the adjustment factor for the district is 1.4075.

Step 3 – Capping the level of any increase

The level of increase of the adjustment factor is capped depending on whether or not the Council has adopted a local plan within the last five-years. Given the Mid Suffolk Core Strategy Review (2012) is more than five-years old, the potential cap is 40% above the higher of:

- a The average household growth for the district calculated in step 1: 401 dpa; or
- b The average housing requirement figure set out in the most recently adopted strategic policies (i.e. the Mid Suffolk Core Strategy Review 2012): 430 dpa.

In the case of Mid Suffolk, the housing requirement from the Mid Suffolk Core Strategy Review (2012) is the greater figure. Therefore, the potential cap is 430 dpa times 1.4 = 602.

The average baseline figure (calculated in Step 1) times the adjustment factor (calculated in Step 2) equals 513 dpa which is below the cap of 420 dpa.

The Standard Method figure for Mid Suffolk District Council with a 2021 base date is therefore 513 dpa.

²⁰ In calculating the standard method more recently published household projections are not used in accordance with the PPG (ref. 2a-005)

Appendix 3 Category A and B Proformas



Mid-Suffolk & Babergh District Councils: Site Deliverability Proforma / Site Questions (2021) – CATEGORY A SITES

Site Address:						
[INSERT]						
Developer/Site Promoter:						
[INSERT]						

Purpose of this proforma:

This proforma has been prepared in order to gather relevant site-specific evidence to allow Mid-Suffolk and Babergh District Councils to prepare the Council's respective five-year housing land supply positions. In accordance with policy and guidance major sites benefitting from a detailed permission (i.e. reserved matters or full permission) are presumed deliverable. Unless otherwise stated we will presume your site is indeed deliverable.

However, to gather as much information as possible, we are seeking the below information to confirm delivery rates and other relevant information.

- 1. Site Planning Status (completed by the Council):
 - Allocation reference: [INSERT]
 - Outline Planning Permission reference: [INSERT]
 - Reserved Matters reference: [INSERT]
 - Full Planning Permission reference: [INSERT]
 - Brownfield Register reference: [INSERT]
 - Permission in Principle reference: [INSERT]
 - No Planning Status/Other (please explain): [INSERT]
- 2. <u>Please provide the delivery intentions and anticipated start and build-out rates (from</u> 1st April to 31st March of each year):

21/22	22/23	23/24	24/25	25/26	5-year period delivery
XX	XX	XX	XX	XX	XX

26/27	27/28	28/29	29/30	30/31	31/32	32/33	33/34	34+
XX	XX							

(please also provide the expected delivery beyond 1st April 2026 if known. This information may also inform the Council's emerging local plan trajectory)

3. What impact, if any, are you anticipating that the COVID-19 pandemic or other delivery risks will have on the number of dwellings to be completed from the 1st April 2021 to the 31st March 2026?

[<mark>INSERT</mark>]

4. <u>In support of the above trajectory, please provide a brief justification for the assumed build rates with refence to factors such as the number of outlets, affordable housing, and market trends:</u>

[<mark>INSERT</mark>]

Signed on behalf of [insert name of developer/site promoter]	
Name	
Position	
Date	



Mid-Suffolk & Babergh District Councils: Site Deliverability Proforma / Site Questions (2020) – CATEGORY B SITES

Site Address:						
[INSERT]						
Developer/Site Promoter:						
[INSERT]						

Purpose of this proforma:

This proforma has been prepared in order to gather relevant site-specific evidence to allow Mid-Suffolk and Babergh District Councils to determine the deliverability of the site in question. The questions below have been tailored to address the deliverability factors cited in Annex 2 of the revised National Planning Policy Framework (2019) and the National Planning Policy Guidance (ID: 68-007). In particular, for major development sites not benefitting from full permission, the Council can only include them within its five-year land supply if there is 'clear evidence' that housing completions will begin on site within five years.

The information sought below is necessary for the Councils to make an effective judgement cas to whether the site in question is deliverable. Therefore, please provide as much detail as possible when responding to the questions. Absent this, the Councils may not be able to conclude the site in question is deliverable. Not all of the questions will be relevant for your site – for example if development has already commenced – but please try to complete as fully as you can.

- 1. Site Planning Status (completed by the Council):
 - Allocation reference: [INSERT]
 - Outline Planning Permission reference: [INSERT]
 - Reserved Matters reference: [INSERT]
 - Full Planning Permission reference: [INSERT]
 - Brownfield Register reference: [INSERT]
 - Permission in Principle reference: [INSERT]
 - No Planning Status/Other (please explain): [INSERT]
- 2. What progress is being made towards the submission of application(s) (i.e. Outline & RM or Full applications) required to be granted before development may lawfully commence?

[INSERT]

(please include any pre-application references, anticipated dates of submission for future applications and justification for why the date anticipated is realistic)

3. What progress is being made on site assessment work and the discharge of conditions required for an application submission and / or before development may lawfully commence?

[<mark>INSERT</mark>]

(please also provide details of relevant pre-commencement conditions that have been discharged – including references – and which pre-commencement conditions still need to be discharged)

4. Please provide details of any house builder(s) secured to develop the site:

[INSERT]

a. What is their track record of building and selling in the local market?

[INSERT]

b. <u>If no house builder is yet in place, what progress has been made and when will one be contracted to build out the site?</u>

[INSERT]

5. <u>Please provide the delivery intentions and anticipated start and build-out rates (from</u> 1st April to 31st March of each year):

21/22	22/23	23/24	24/25	25/26	5-year period delivery
XX	XX	XX	XX	XX	XX

26/27	27/28	28/29	29/30	30/31	31/32	32/33	33/34	34+
XX	XX							

(if the site is expected to deliver both within and beyond the five-year period – please detail the expected delivery beyond 1st April 2026 if known as well. This information may also inform the Council's emerging local plan trajectory.)

In support of the above trajectory, please also provide the following information:

a. When will construction on site likely begin (i.e. opening up works, not when the first house is delivered)?

[INSERT]

b. When is the first house anticipated to be completed?

[INSERT]

c. <u>If relevant, is there a phasing plan for the site?</u>

[INSERT]

(If there is please provide basic details including when each phase is likely to start/complete and how many homes in each phase)

d. How many outlets are likely to be delivering from the site and/or phase?

[INSERT]

e. What level of affordable housing is to be delivered on the site and when are these likely to be delivered? Has a Registered Provider been selected?

[<mark>INSERT</mark>]

f. <u>Please summarise why there is a realistic prospect of achieving the rate of</u> build out assumed for the site.

[INSERT]

g. If the site is already under-construction and you estimate a higher build rate than has been achieved on the site in the most recent years, please explain why this increase is realistic.

[<mark>INSERT</mark>]

- 6. What are the key risks to achieving the trajectory identified above and how are you mitigating against these risks? In particular:
 - a. <u>Has a S106 been agreed with the Council for this site? If not when do you anticipate one to be agreed?</u>

[INSERT]

b. <u>Is the development viable as approved / allocated, or do you anticipate</u> amendments will need to be made?

(<mark>INSERT</mark>)

c. Is the site available for development now?

[INSERT]

d. Are there site ownership, access or other legal constraints that could affect the commencement of development? (i.e. ransom strips, land assembly issues etc).

[INSERT]

e.	What (if any) infrastructure provision is necessary to support / enable the
	development to commence and is there funding in place to deliver it?

[<mark>INSERT</mark>]

(if the development is reliant on or has secured any grant funding for relevant supporting infrastructure please provide details of this here)

f. What could be the impact, if any, of the COVID-19 pandemic be on the delivery of this site or achievement of the build out rate in this five-year period? How are you mitigating against any risks?

[<mark>INSERT</mark>]

g. Are there any other key risks to the delivery of this site not covered above and how will they be mitigated?

[<mark>INSERT</mark>]

Signed on behalf of [insert name of developer/site promoter]	
Name	
Position	
Date	

Appendix 4 Lead-in Time Analysis (Babergh & Mid-Suffolk)



Local Lead-in Time Analysis – 2021

The following provides a review of past lead-in times considering 53 sites (major development) in both Babergh and Mid-Suffolk districts. For this exercise, the developments have been split by the size of the sites (above and below 100 units) and have measured two lead-in times:

- **Lead-in Time (1):** From the date of validation of the first permission (i.e. outline or full planning permission) to the first completion; and
- **Lead-in Time (2):** From the date of approval of the detailed permission (i.e. reserved matters or full planning permission) to the first completion.

Local analysis: sites 100-499 units

Local Lead-in Time Analysis: Sites 100-499 units

PP Ref.	District	Units	PP Type	Submission of 1 st App	Approval of 1 st Detailed PP	First Comp	Lead-in (1)	Lead-in (2)
B/14/00804/FUL	Babergh	166	FULL	19/06/14	15/02/16	31/05/18	4.0	2.3
B/12/01198/OUT	Babergh	100	OUT	10/02/12	16/03/15	31/03/19	7.1	4.0
B/13/00113/OUT	Babergh	112	OUT	25/01/13	15/10/15	23/11/16	3.8	1.1
DC/19/04650/RES DC/17/04052/OUT	Babergh	130	OUT	04/08/17	13/06/18	05/03/20	2.6	1.7
M/2986/15/OUT	Mid Suffolk	130	OUT	21/08/15	14/07/17	18/02/19	3.5	1.6
M/0846/13/OUT	Mid Suffolk	190	OUT	26/03/13	02/06/16	12/01/17	3.8	0.6
M/3310/14/FUL*	Mid Suffolk	276	FULL	17/05/08	17/06/15	03/01/16	7.7	0.5
M/3153/14/FUL	Mid Suffolk	266	FULL	10/01/14	14/12/15	19/01/18	4.0	2.1
M/2722/13/FUL	Mid Suffolk	215	FULL	16/09/13	17/04/15	11/11/15	2.2	0.6
M/4455/16/FUL	Mid Suffolk	300	FULL	22/11/16	17/08/18	18/03/20	3.3	1.6
DC/18/03547/RES M/4963/16/OUT	Mid Suffolk	248	OUT	05/01/17	05/07/18	11/11/19	2.9	1.4
DC/18/01376/RES DC/5010/16/OUT	Mid Suffolk	175	OUT	17/12/16	01/11/17	14/02/20	3.2	2.3
DC/17/02232/FUL	Mid Suffolk	129	FULL	20/05/17	09/07/18	09/03/20	2.8	1.7
Average							3.9	1.7
Median							3.5	1.6

Source: Babergh District Council / Mid-Suffolk District Council / Lichfields Analysis *Following the consultation, the lead-in time for this site was updated.

Local analysis: sites less than 100 units

Local Lead-in Time Analysis: Sites less than 100 units

PP Ref	District	Units	PP	Submission	Approval	First Comp	Lead-in	Lead-in
			Туре	of 1 st App	of 1 st		(1)	(2)
					Detailed PP			
B/14/00499	Babergh	55	FULL	16/04/14	22/02/16	26/10/17	3.5	1.7
B/15/01043/FUL	Babergh	44	FULL	08/06/15	23/03/16	11/09/17	2.3	1.5
B/13/00917	Babergh	43	OUT	08/05/13	18/12/17	31/01/19	5.7	1.1
B/2178/14/FUL	Babergh	34	FULL	07/08/14	24/03/15	23/03/16	1.6	1.0
B/14/01288/FUL	Babergh	78	FULL	10/03/13	28/07/15	15/09/17	4.5	2.1
DC/17/05332/FUL	Babergh	51	FULL	21/10/17	29/06/18	03/03/20	2.4	1.7
DC/19/02020/RES	Babergh							
DC/18/00306/OUT		10	OUT	19/01/18	17/05/18	29/01/20	2.0	1.7
DC/18/04309/RES	Babergh							
DC/18/00200/OUT		32	OUT	13/01/18	18/04/18	12/08/19	1.6	1.3
B/16/00760/FUL	Babergh	65	FULL	06/08/16	15/08/17	12/08/19	3.0	2.0
DC/18/04812/FUL	Babergh	21	FULL	05/11/18	15/11/19	23/03/20	1.4	0.4
DC/19/03185/RES	Babergh							
DC/17/03100/OUT		25	OUT	27/06/17	08/11/17	06/01/20	2.5	2.2
B /16/01038/FUL	Babergh	10	FULL	22/07/16	16/11/17	08/04/19	2.7	1.4
B /14/01375/FUL	Babergh	20	FULL	27/10/14	08/04/16	05/04/19	4.4	3.0
B /03/00074/FUL	Babergh	12	FULL	15/01/03	21/10/03	14/08/19	16.6	15.8
B /17/00950/FUL	Babergh	34	FULL	27/04/17	20/04/18	17/02/20	2.8	1.8
DC/18/02513/RES	Babergh	10	OUT	04/05/17	22/11/17	11/12/10	2.6	2.1
(B /17/01023/OUT)	Mid	19	OUT	04/05/17	22/11/17	11/12/19	2.6	2.1
M /1492/15/FUL	Mid Suffolk	75	FULL	23/04/15	06/07/16	12/06/16	1.1	0.1
1417 14327 1371 01	Mid	7.5	1022	23/04/13	00/07/10	12/00/10	1.1	0.1
M /0210/15/FUL	Suffolk	23	FULL	20/01/15	24/11/15	21/02/17	2.1	1.2
	Mid				, ,			
M/0669/08/OUT	Suffolk	23	OUT	02/01/08	09/05/13	27/10/14	6.8	1.5
	Mid							
M /0254/15/OUT	Suffolk	56	OUT	22/01/15	13/10/16	15/12/17	2.9	1.2
	Mid							
M/2910/11/FUL	Suffolk	90	FULL	30/08/11	13/12/12	19/04/13	1.6	0.4
M /0958/16/FUL	Mid Suffolk	22	E1111	23/02/16	28/09/16	02/02/17	0.0	0.2
IVI /0958/16/FUL		22	FULL	23/02/10	28/09/16	02/02/17	0.9	0.3
M/1662/14/FUL	Mid Suffolk	27	FULL	23/05/14	29/07/15	04/04/18	3.9	2.7
, 1002/14/102	Mid		. 522	23, 33, 1-4	23,37,13	3 1, 3 7, 13	3.5	,
M/2742/14/FUL	Suffolk	62	FULL	26/08/14	26/03/15	18/11/16	2.2	1.6
	Mid							
M/3112/15/OUT	Suffolk	75	OUT	27/08/15	07/11/17	17/07/18	2.9	0.7
	Mid							
M/0683/15/FUL	Suffolk	25	FULL	20/02/15	29/02/16	24/10/18	3.7	2.7
	Mid							
M/1850/13/FUL	Suffolk	70	FULL	25/01/13	20/12/13	31/03/15	2.2	1.3

PP Ref	District	Units	PP Type	Submission of 1 st App	Approval of 1 st Detailed PP	First Comp	Lead-in (1)	Lead-in (2)
M/2279/13/FUL	Mid Suffolk	14	FULL	19/08/13	14/11/13	14/05/15	1.7	1.5
M/1008/11/FUL	Mid Suffolk	17	FULL	18/03/11	23/06/14	04/01/18	6.8	3.5
M/2792/13/FUL	Mid Suffolk	60	FULL	20/09/13	16/12/13	28/09/15	2.0	1.8
DC/19/01602/RES DC/5070/16/OUT	Mid Suffolk	87	OUT	23/12/16	16/10/19	21/10/19	2.8	0.0
M/2112/16/FUL	Mid Suffolk	49	FULL	25/05/16	11/09/17	03/12/19	3.5	2.2
DC/19/03729/RES DC/18/02050/OUT	Mid Suffolk	28	OUT	19/05/18	23/10/19	13/11/19	1.5	0.1
M/4714/16/FUL	Mid Suffolk	28	FULL	18/11/16	01/11/17	14/02/20	3.2	2.3
M/2982/15/FUL	Mid Suffolk	19	FULL	27/08/16	08/04/16	01/04/19	2.6	3.0
M/2028/15/FUL	Mid Suffolk	14	FULL	23/06/15	28/09/18	18/06/19	4.0	0.7
M/2452/14/FUL	Mid Suffolk	11	FULL	08/08/14	01/04/16	28/05/19	4.8	3.2
DC/19/04998/FUL	Mid Suffolk	11	FULL	01/11/19	18/05/20	10/11/20	1.0	0.5
M/0117/17/FUL	Mid Suffolk	10	FULL	12/05/17	19/12/17	30/03/21	3.9	3.3
M/0928/17/FUL	Mid Suffolk	10	FULL	08/03/17	29/03/18	15/03/21	4.0	3.0
Average							3.3	2.0
Median							2.8	1.7

Source: Babergh District Council / Mid-Suffolk District Council / Lichfields Analysis

Summary of Local Findings

Local Lead-in Time Analysis Summary

Site Size	Lead-in	Time (1)	Lead-in	Sample Size	
	Average	Median	Average	Median	
10-99 dwellings	3.3 years	2.8 years	2.0 years	1.7 years	40
100-499 dwellings	3.9 years	3.5 years	1.7 years	1.6 years	13

Source: Babergh District Council / Mid-Suffolk District Council / Lichfields Analysis

National Lead-in Time Evidence: Start to Finish (2nd Edition)

'Start to Finish' (2nd Edition) is a report published by Lichfields in February 2020. It reviews the factors affecting the build-out rates of large sites including the lead-in times. The below graph (extracted from Start to Finish) details the average lead-in times for both the period from validation of the first application to first completion and from approval of the first detailed permission to first completion.



Start to Finish (2nd Edition) – Average timeframes from validation of first application to completion of the first dwelling

Source: Lichfields 2020

Comparing the local data with the national data in 'Start to Finish' it would appear sites in the districts have lead-in times that are similar. In respect of sites under 100 dwellings (or in the case of Start to Finish 50-99) the average lead-in times are identical. For sites 100 to 499 in size, the local evidence suggests a lower lead-in time of 3.3 years compared to 4.0 years in 'Start to Finish'. However, this is likely explained by the fact that the largest site reviewed locally is 300 dwellings.

In lieu of local data, 'Start to Finish' is considered to provide robust lead-in time assumptions for larger sites. This is considered robust on account of how well 'Start to Finish' aligns with data for smaller sites and given the research reviews 97 large sites (above 500 units) in size; while locally there is not sufficient data on such large sites to come to a robust conclusion.

Appendix 5 Build-Out Rate Analysis (Babergh & Mid-Suffolk)



Local Build Rate Analysis – 2021

As set out in the body of the position statement, the assessment of build rate analysis does not include completions recorded in the 2020/21 monitoring year. This is because it was a unique year affected by the COVID-19 pandemic, as illustrated by the below analysis which shows the completions on sites under construction in the 100-499 unit category from the previous October 2020 5YHLS report. It shows that in almost all instances completions fell significantly in 2020/21 and for some sites stopped altogether. As set out in the position statement, this phenomenon is not expected to be repeated at the local or national level with strong market expectations for future housing delivery. On that basis the analysis in this position statement has not updated build rates analysis from last year's 5YHLS reports to factor in completions, or lack thereof, during the Covid-19 pandemic as it is not anticipated to have an ongoing effect.

Local Build Rate Analysis: sites 100-499 units

PP Ref.	District	Units Permitted	Units Completed at 31/03/2020	Dwellings Per Annum (Average to 31/03/2020)	Units Completed at 31/03/2021	Dwellings Per Annum (Average to 31/03/2021)
M/3310/14/FUL	Mid Suffolk	437	433	50.8	435 (+2)	44.6
M/3153/14/FUL	Mid Suffolk	266	77	35.5	79 (+2)	19.1
DC/18/01679/RES	Mid Suffolk	240	30	22.8	123 (+93)	52.4
M/2722/13/FUL	Mid Suffolk	215	194	45.8	194 (+0)	32.3
M/3918/15/RES	Mid Suffolk	190	95	30.3	119 (+24)	28.7
B/14/00804/FUL	Babergh	166	134	26.9	134 (+0)	22.3
B/15/00993/FUL	Babergh	145	14	14.5	14 (+0)	7
M/0156/17/RES	Mid Suffolk	130	70	35.6	92 (+22)	32.3

 ${\it Source: } Babergh \ {\it District Council / Mid-Suffolk District Council / Lichfields Analysis}$

Local Build Rate Analysis – 2020

As per the previous October 2020 5YHLS report, the following details a review of the past delivery rates using 32 sites (major development) in both Babergh and Mid-Suffolk districts. For this exercise, we have divided the developments by the size of the sites in to three categories (10-49 units, 50-99 units and 100-499 units) and only reviewed sites that are at least 50% complete for those of less than 100 units. This is to average out earlier years following commencement where delivery is likely to be less. The median build rates are also shown which accounts for extremes in the data set.

Local analysis: sites 100-499 units

Local Build Rate Analysis: sites 100-499 units

PP Ref.	District	PP Type	Units Permitted	Units Completed	Start to Last Completion (Years)	Dwellings Per Annum (Average)	% of Units Per Annum
	Mid						
M/3310/14/FUL	Suffolk	FULL	437	433	8.52	50.8	12%
M/3153/14/FUL*	Mid Suffolk	FULL	266	77	2.17	35.5	13%
DC/18/01679/RES	Mid Suffolk	FULL	240	30	1.31	22.8	10%
M/2722/13/FUL	Mid Suffolk	FULL	215	194	4.23	45.8	21%
M/3918/15/RES	Mid Suffolk	FULL	190	95	3.13	30.3	16%
B/14/00804/FUL	Babergh	FULL	166	134	4.99	26.9	16%
B/15/00993/FUL	Babergh	FULL	145	14	0.96	14.5	10%
M/0156/17/RES	Mid Suffolk	FULL	130	70	1.97	35.6	27%
Average	32.8	16%					
Median						32.9	15%

Source: Babergh District Council / Mid-Suffolk District Council / Lichfields Analysis *As part of the 2020 report's consultation, it was raised that this site in fact only delivered 77 units with a start date of 'February 2017'. We have assumed completions started on 01/02/17 for the data. This is 2.17 years from the base date of this 5YHLS position. This results in an average build rate of 35.5 dpa.

Local analysis: sites 50 – 99 units

Local Build Rate Analysis: sites 50-99 units

PP Ref.	District	PP Type	Units Permitted	Units Completed	Start to Last Completion (Years)	Dwellings Per Annum (Average)	% of Units Per Annum
	Mid						
M /1709/16/FUL	Suffolk	FULL	89	89	2.47	36.1	41%
B /14/01288/FUL	Babergh	FULL	78	78	2.22	35.1	45%
B /16/01581/RES	Babergh	FULL	77	38*	2.51	15.1	20%
M /1492/15/FUL	Mid Suffolk	FULL	75	67	3.34	20.1	27%
DC/17/02755/RES	Mid Suffolk	FULL	75	66	1.98	33.4	44%
DC/18/00097/RES	Mid Suffolk	FULL	66	44	1.43	30.8	47%
M /2211/16/RES	Mid Suffolk	FULL	56	56	2.54	22.1	39%
B /16/01192/FUL	Babergh	FULL	55	55	1.43	38.4	70%
Average						28.9	42%
Median						32.1	43%

Source: Babergh District Council / Mid-Suffolk District Council / Lichfields Analysis

• This does not quite represent 50% delivery at 49.3% but is included in the average due to limited examples

Local analysis: sites 10 - 49 units

Local Build Rate Analysis: sites 10-49 units

PP Ref.	District	PP Type	Units Permitted	Units Completed	Start to Last Completion (Years)	Dwellings Per Annum (Average)	% of Units Per Annum
B /15/01043/FUL	Babergh	FULL	48	48	1.39	34.4	72%
B /16/01216/RES	Babergh	FULL	30	17	0.84	20.1	67%
B /13/01238/FUL	Babergh	FULL	29	29	2.44	11.9	41%
M /1662/14/FUL	Mid Suffolk	FULL	27	27	2.91	9.3	34%
M /0683/15/	Mid Suffolk	FULL	25	25	2.21	11.3	45%
B /14/01259/FUL	Babergh	FULL	25	25	2.00	12.5	50%
DC/17/06289/FUL	Babergh	FULL	24	18	1.76	10.2	43%
M /0210/15/FUL	Mid Suffolk	FULL	23	23	1.81	12.7	55%
M /0958/16/FUL	Mid Suffolk	FULL	22	22	1.12	19.6	89%
B /16/00817/RES	Babergh	FULL	22	22	1.00	22.0	100%
M /4195/15/FUL	Mid Suffolk	FULL	21	16	2.64	6.1	29%
M /2982/15/FUL	Mid Suffolk	FULL	19	19	1.00	19.0	100%
B /14/01600/FUL	Babergh	FULL	15	15	0.99	15.2	101%
DC/17/04375/FUL	Mid Suffolk	FULL	12	11	1.74	6.3	53%
B /15/00490/FUL	Babergh	FULL	12	12	0.87	13.8	115%
DC/17/06283/RES	Mid Suffolk	FULL	10	10	1.26	7.9	79%
Average	Average						
Median						12.5	65%

Source: Babergh District Council / Mid-Suffolk District Council / Lichfields Analysis

Summary of Local Findings

Local Build Rate Analysis Summary

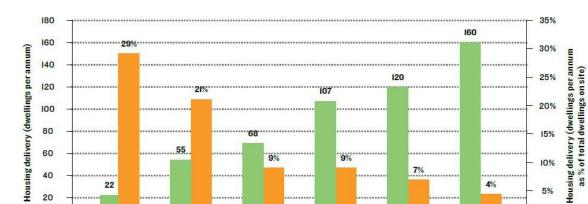
Site Size	Build Rate Averages	Build Rate Medians	Sample Size
10-49 dwellings	14.1 dpa	12.5 dpa	16
50-99 dwellings	28.9 dpa	32.1 dpa	8
100-499 dwellings	32.8 dpa	3.9 dpa	8

Source: Babergh District Council / Mid-Suffolk District Council / Lichfields Analysis

National Lead-in Time Evidence: Start to Finish (2nd Edition)

'Start to Finish' (2nd Edition) is a report published by Lichfields in February 2020. It reviews the factors affecting the build-out rates of large sites including the lead-in times. Figure 6.3 below details the average build rates for varying site sizes. Figure 6.4 also shows the variation the

across the Start to Finish data; including the minimum, mean, median and maximum build rates by site size.



Site Size (dwellings)

1,000-1,499

1.500-1.999

4%

2.000+

Figure 6.3 Start to Finish (2nd Edition) – Build our rate by size of site (dpa)

Housing delivery (dwellings per annum) Housing delivery (dwellings per annum as % of total dwellings on site) Source: Lichfields analysis

100-499

Source: Lichfields 2020

40

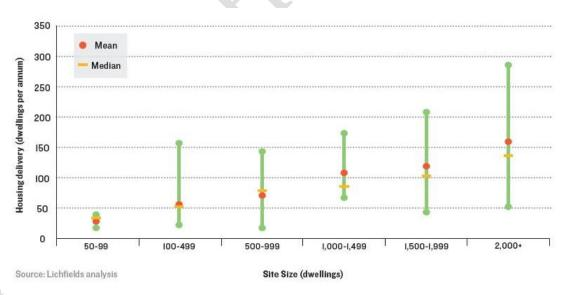
20 0

22

50-99

Figure 6.4 Start to Finish (2nd Edition) - National Build Rate Analysis: Data variation including minimum, mean, median, and maximum build-out rates by size of site (dpa)

500-999



Source: Lichfields 2020

Assessing the local data alongside the national data in 'Start to Finish' again it would appear sites in the districts deliver at comparable rates. In lieu of local data, 'Start to Finish' provides robust average build rates for larger sites. Also akin to 'Start to Finish' the Council's median rates are generally below that of the arithmetic mean.

Appendix 6 Proforma Returns



Mid-Suffolk & Babergh District Councils: Site Deliverability Proforma / Site Questions (2021) – CATEGORY B SITES

Site Address:

Land off Church Rd Access Via Garden of 'The Firs' Thurston

Developer/Site Promoter:

TBC: Land owner currently Alistair Thompson and Gill Sudderby

Purpose of this proforma:

This proforma has been prepared in order to gather relevant site-specific evidence to allow Mid-Suffolk and Babergh District Councils to determine the deliverability of the site in question. The questions below have been tailored to address the deliverability factors cited in Annex 2 of the revised National Planning Policy Framework (2021) and the National Planning Policy Guidance (ID: 68-007). In particular, for major development sites not benefitting from full permission, the Council can only include them within its five-year land supply if there is 'clear evidence' that housing completions will begin on site within five years.

The information sought below is necessary for the Councils to make an effective judgement as to whether the site in question is deliverable. Therefore, please provide as much detail as possible when responding to the questions. Absent this, the Councils may not be able to conclude the site in question is deliverable. Not all of the questions will be relevant for your site – for example if development has already commenced – but please try to complete as fully as you can.

- 1. Site Planning Status (completed by the Council):
 - Allocation reference:
 - Outline Planning Permission reference: DC/17/02782/OUT
 - Reserved Matters reference:
 - Full Planning Permission reference:
 - Brownfield Register reference:
 - Permission in Principle reference:
 - No Planning Status/Other (please explain):
- 2. What progress is being made towards the submission of application(s) (i.e. Outline & RM or Full applications) required to be granted before development may lawfully commence?

Currently in discussions with land owners

(please include any pre-application references, anticipated dates of submission for future applications and justification for why the date anticipated is realistic)

3. What progress is being made on site assessment work and the discharge of conditions required for an application submission and / or before development may lawfully commence?

Client obtaining quotes for these

(please also provide details of relevant pre-commencement conditions that have been discharged – including references – and which pre-commencement conditions still need to be discharged)

4. Please provide details of any house builder(s) secured to develop the site:

N/A

a. What is their track record of building and selling in the local market?

TBC

b. <u>If no house builder is yet in place, what progress has been made and when</u> will one be contracted to build out the site?

Unknown

5. <u>Please provide the delivery intentions and anticipated start and build-out rates (from</u> 1st April to 31st March of each year):

21/22	22/23	23/24	24/25	25/26	5-year period delivery
	<mark>15</mark>				

26/27	27/28	28/29	29/30	30/31	31/32	32/33	33/34	34+

(if the site is expected to deliver both within and beyond the five-year period – please detail the expected delivery beyond 1st April 2026 if known as well. This information may also inform the Council's emerging local plan trajectory.)

In support of the above trajectory, please also provide the following information:

a. When will construction on site likely begin (i.e. opening up works, not when the first house is delivered)?

Feb 2022 - TBC

b. When is the first house anticipated to be completed

TBC

c. <u>If relevant, is there a phasing plan for the site?</u>

TBC

(If there is please provide basic details including when each phase is likely to start/complete and how many homes in each phase)

d. How many outlets are likely to be delivering from the site and/or phase?

TBC

e. What level of affordable housing is to be delivered on the site and when are these likely to be delivered? Has a Registered Provider been selected?

5:15 - No

f. Please summarise why there is a realistic prospect of achieving the rate of build out assumed for the site.

TBC

g. If the site is already under-construction and you estimate a higher build rate than has been achieved on the site in the most recent years, please explain why this increase is realistic.

N/A

- 6. What are the key risks to achieving the trajectory identified above and how are you mitigating against these risks? In particular:
 - a. <u>Has a S106 been agreed with the Council for this site? If not when do you anticipate one to be agreed?</u>

Yes

b. <u>Is the development viable as approved / allocated, or do you anticipate amendments will need to be made?</u>

Currently being assessed

c. Is the site available for development now?

No

d. Are there site ownership, access or other legal constraints that could affect the commencement of development? (i.e. ransom strips, land assembly issues etc).

Currently being assessed

e. What (if any) infrastructure provision is necessary to support / enable the development to commence and is there funding in place to deliver it?

TBC

(if the development is reliant on or has secured any grant funding for relevant supporting infrastructure please provide details of this here)

f. What could be the impact, if any, of the COVID-19 pandemic be on the delivery of this site or achievement of the build out rate in this five-year period? How are you mitigating against any risks?

TBC

g. Are there any other key risks to the delivery of this site not covered above and how will they be mitigated?

TBC

Signed on behalf of	Patrick Allen & Associates
Name	S. Parkin
Position	Administrator
Date	06.09.2021

Mid-Suffolk & Babergh District Councils: Site Deliverability Proforma / Site Questions (2021) – CATEGORY A SITES

Site Address:

GREAT BRICETT BUSINESS PARK, THE STREET, GT. BRICETT

Developer/Site Promoter:

DEVELOPER TO BE APPOINTED / NO SITE PROMOTER INVOLVED

Purpose of this proforma:

This proforma has been prepared in order to gather relevant site-specific evidence to allow Mid-Suffolk and Babergh District Councils to prepare the Council's respective five-year housing land supply positions. In accordance with policy and guidance major sites benefitting from a detailed permission (i.e. reserved matters or full permission) are presumed deliverable. Unless otherwise stated we will presume your site is indeed deliverable.

However, to gather as much information as possible, we are seeking the below information to confirm delivery rates and other relevant information.

- 1. <u>Site Planning Status (completed by the Council):</u>
 - Allocation reference: N/A
 - Outline Planning Permission reference: DC/17/03568/OUT
 - Reserved Matters reference: N/A
 - Full Planning Permission reference: N/A
 - Brownfield Register reference: Not known (if any)
 - Permission in Principle reference: N/A
 - No Planning Status/Other (please explain): N/A
- 2. <u>Please provide the delivery intentions and anticipated start and build-out rates (from</u> 1st April to 31st March of each year):

21/22	22/23	23/24	24/25	25/26	5-year period delivery
	25	26			51

26/27	27/28	28/29	29/30	30/31	31/32	32/33	33/34	34+

(please also provide the expected delivery beyond 1st April 2026 if known. This information may also inform the Council's emerging local plan trajectory)

3. What impact, if any, are you anticipating that the COVID-19 pandemic or other delivery risks will have on the number of dwellings to be completed from the 1st April 2021 to the 31st March 2026?

NONE

4. <u>In support of the above trajectory, please provide a brief justification for the assumed build rates with refence to factors such as the number of outlets, affordable housing, and market trends:</u>

INDICATIONS GIVEN BY POTENTIAL DEVELOPERS

Signed on behalf of the Owner	MR. JOHN COOPER
Name	RYAN JONES
Position	AGENT
Date	31st JULY 2021

Mid-Suffolk & Babergh District Councils: Site Deliverability Proforma / Site Questions (2021) – CATEGORY B SITES

Site Address:	
Land North of The Street, Woolpit	
Developer/Site Promoter:	
Hopkins Homes	

Purpose of this proforma:

This proforma has been prepared in order to gather relevant site-specific evidence to allow Mid-Suffolk and Babergh District Councils to determine the deliverability of the site in question. The questions below have been tailored to address the deliverability factors cited in Annex 2 of the revised National Planning Policy Framework (2021) and the National Planning Policy Guidance (ID: 68-007). In particular, for major development sites not benefitting from full permission, the Council can only include them within its five-year land supply if there is 'clear evidence' that housing completions will begin on site within five years.

The information sought below is necessary for the Councils to make an effective judgement as to whether the site in question is deliverable. Therefore, please provide as much detail as possible when responding to the questions. Absent this, the Councils may not be able to conclude the site in question is deliverable. Not all of the questions will be relevant for your site – for example if development has already commenced – but please try to complete as fully as you can.

- 1. Site Planning Status (completed by the Council):
 - Allocation reference: [LA095]
 - Outline Planning Permission reference: [DC/18/04247]
 - Reserved Matters reference: [DC/21/01132]
 - Full Planning Permission reference: [INSERT]
 - Brownfield Register reference: [INSERT]
 - Permission in Principle reference: [INSERT]
 - No Planning Status/Other (please explain): [INSERT]
- 2. What progress is being made towards the submission of application(s) (i.e. Outline & RM or Full applications) required to be granted before development may lawfully commence?

Following grant of outline planning permission for the southern portion of the site, an application for the approval of reserved matters (ref: DC/21/01132) was submitted in February 2021, alongside separate applications to discharge planning conditions required to be submitted concurrently with any reserved matters application. Whilst some conditions have been discharged, the approval of reserved matters is pending determination.

(please include any pre-application references, anticipated dates of submission for future applications and justification for why the date anticipated is realistic)

3. What progress is being made on site assessment work and the discharge of conditions required for an application submission and / or before development may lawfully commence?

It is Hopkins Homes' intention to commence development in Autumn 2022, subject to approval of the pending reserved matters application. Pre-commencement conditions associated with the outline planning consent (ref: DC/18/04247) and any attached to any reserved matters consent, will be discharged prior to commencement of development.

(please also provide details of relevant pre-commencement conditions that have been discharged – including references – and which pre-commencement conditions still need to be discharged)

4. Please provide details of any house builder(s) secured to develop the site:

Hopkins Homes

a. What is their track record of building and selling in the local market?

Hopkins Homes are a prominent local housebuilder with a proven track record of housing delivery in Mid-Suffolk and Babergh Districts

b. <u>If no house builder is yet in place, what progress has been made and when</u> will one be contracted to build out the site?

N/A

5. <u>Please provide the delivery intentions and anticipated start and build-out rates (from 1st April to 31st March of each year):</u>

21/22	22/23	23/24	24/25	25/26	5-year period delivery
XX	XX	<mark>31</mark>	<mark>50</mark>	<mark>50</mark>	<mark>131</mark>

Ī	26/27	27/28	28/29	29/30	30/31	31/32	32/33	33/34	34+
	<mark>50</mark>	<mark>50</mark>	<mark>50</mark>	<mark>19</mark>	XX	XX	XX	XX	XX

(if the site is expected to deliver both within and beyond the five-year period – please detail the expected delivery beyond 1st April 2026 if known as well. This information may also inform the Council's emerging local plan trajectory.)

In support of the above trajectory, please also provide the following information:

a. When will construction on site likely begin (i.e. opening up works, not when the first house is delivered)?

Autumn 2022

b. When is the first house anticipated to be completed?

End of 2023

c. If relevant, is there a phasing plan for the site?

N/A

(If there is please provide basic details including when each phase is likely to start/complete and how many homes in each phase)

d. How many outlets are likely to be delivering from the site and/or phase?

One

e. What level of affordable housing is to be delivered on the site and when are these likely to be delivered? Has a Registered Provider been selected?

The viability assessment prepared to accompany planning application DC/18/04247 determined that the proposed development can be delivered, subject to an appropriate reduction in affordable housing to 20%, acknowledging the significant financial investment required to deliver the level of infrastructure associated with delivering the proposals outlined in application reference DC/18/04247. This means that 60no. affordable dwellings are secured as part of application reference DC/18/04247. Hopkins Homes will seek to provide further affordable homes through development of the remainder of the site.

f. <u>Please summarise why there is a realistic prospect of achieving the rate of</u> build out assumed for the site.

There are no legal restrictions affecting development of the site. The site is not subject to any known abnormal costs that would affect viability.

g. If the site is already under-construction and you estimate a higher build rate than has been achieved on the site in the most recent years, please explain why this increase is realistic.

N/A

- 6. What are the key risks to achieving the trajectory identified above and how are you mitigating against these risks? In particular:
 - a. <u>Has a S106 been agreed with the Council for this site? If not when do you</u> anticipate one to be agreed?

A Section 106 agreement has been agreed in relation to the extant planning permission for the southern portion of the site.

b. <u>Is the development viable as approved / allocated, or do you anticipate</u> amendments will need to be made?

The development as proposed within the outline planning permission (ref: DC/18/04247) and pending reserved matters application (ref: DC/21/01132) is considered viable and no amendments are anticipated.

c. Is the site available for development now?

Yes. Hopkins Homes own the land covered by outline planning application (ref DC/18/04247), with the remainder of the proposed allocation area under an option agreement between the landowner and Hopkins Homes.

d. Are there site ownership, access or other legal constraints that could affect the commencement of development? (i.e. ransom strips, land assembly issues etc).

No

e. What (if any) infrastructure provision is necessary to support / enable the development to commence and is there funding in place to deliver it?

Contributions towards significant off-site improvements to the A14 Junction 47 have been secured through the Section 106 Agreement associated with the outline planning permission.

(if the development is reliant on or has secured any grant funding for relevant supporting infrastructure please provide details of this here)

f. What could be the impact, if any, of the COVID-19 pandemic be on the delivery of this site or achievement of the build out rate in this five-year period? How are you mitigating against any risks?

None anticipated.

g. Are there any other key risks to the delivery of this site not covered above and how will they be mitigated?

N/A

Signed on behalf of [insert name of developer/site promoter]	Hopkins Homes c/o Bidwells		

Name	James Alflatt
Position	Partner
Date	10.09.2021

To: Subject:

BMSDC Planning delivery

RE: Babergh and Mid Suffolk 5 year housing land supply evidence request -Land

adj. The Principal's House, Stoke Road, Thorndon - our ref: 4292

M04

EXTERNAL EMAIL: Don't click any links or open attachments unless you trust the sender and know the content is safe. Click here for more information or help from Suffolk IT

Dear Bron

Apologies that I hadn't got back to you with your query regarding The Principal's House. I realise that I have missed your deadline of 20th August but I have only just got back from holiday.

If it is of help, the site is being actively marketed as present and I believe a client of ours may well be purchasing it. If they do, they will be looking to bring it forward with a Reserved Matters submission later this year or Spring next year and they will, I am sure, be expecting to get on site with it during 2022. I am not sure what the Affordable allocation will be finally as this will be down to a bit of negotiation, no doubt.

I hope that is helpful and apologies for not getting back to you.

If you have any queries please give me a call.

Best wishes

Paul Scarlett

BROWN & SCARLETT LTD 1 Old Hall Barns Thurston Road Pakenham Suffolk IP31 2NG

Registered in England (9352953) VAT REG NO. 282 8025 54
Registered office address: Greenwood House, Greenwood Court, Skyliner Way, Bury St Edmunds, Suffolk, IP32 7GY

Mid-Suffolk & Babergh District Councils: Site Deliverability Proforma / Site Questions (2021) – CATEGORY B SITES

Site Address:	
Land at Beyton Road, Thurston	
Developer/Site Promoter:	
Bloor Homes	

Purpose of this proforma:

This proforma has been prepared in order to gather relevant site-specific evidence to allow Mid-Suffolk and Babergh District Councils to determine the deliverability of the site in question. The questions below have been tailored to address the deliverability factors cited in Annex 2 of the revised National Planning Policy Framework (2021) and the National Planning Policy Guidance (ID: 68-007). In particular, for major development sites not benefitting from full permission, the Council can only include them within its five-year land supply if there is 'clear evidence' that housing completions will begin on site within five years.

The information sought below is necessary for the Councils to make an effective judgement as to whether the site in question is deliverable. Therefore, please provide as much detail as possible when responding to the questions. Absent this, the Councils may not be able to conclude the site in question is deliverable. Not all of the questions will be relevant for your site – for example if development has already commenced – but please try to complete as fully as you can.

- 1. Site Planning Status (completed by the Council):
 - Allocation reference: LA087
 - Outline Planning Permission reference: DC/19/03486 (Mid Suffolk) and DC/19/1519/OUT (West Suffolk)
 - Reserved Matters reference: DC/20/05894 (Mid Suffolk) and DC/20/2262/RM (West Suffolk)
 - Full Planning Permission reference: N/a
 - Brownfield Register reference: N/a
 - Permission in Principle reference: N/a
 - No Planning Status/Other (please explain): N/a
- What progress is being made towards the submission of application(s) (i.e. Outline & RM or Full applications) required to be granted before development may lawfully commence?

Outline planning application approved for up to 210 homes and associated highway improvements by both Mid and West Suffolk Councils (highway improvements to Fishwick Corner located in West Suffolk). Reserved Matters for the highway improvements have been approved by West Suffolk on 11th August 2021. Reserved Matters for the majority of the scheme

were submitted to Mid Suffolk Council on 24th December 2020, with a decision pending and is due to be heard, with an Officers Recommendation for Approval, at Committee on 1st September 2021.

(please include any pre-application references, anticipated dates of submission for future applications and justification for why the date anticipated is realistic)

3. What progress is being made on site assessment work and the discharge of conditions required for an application submission and / or before development may lawfully commence?

Applications to discharge all pre-commencement conditions have been submitted, as set out below.

Condition	Reference	Status
	Mid Suffolk	
8	DC/21/02698	Pending
10	DC/21/00975	Pending
11, 12, 13	DC/21/00974	Pending
14	DC/21/00301	Pending
15	DC/21/00418	Pending
16	DC/21/02505	Discharged
21	DC/21/03228	Pending
22	DC/21/00302	Discharged
23	DC/21/00976	Pending
27	DC/21/02407	Pending
28	DC/21/02506	Discharged
	West Suffolk	
9	DCON(F)/19/1519	Pending
10	DCON(C)/19/1519	Discharged
14	DCON(A)/19/1519	Discharged
15	DCON(B)/19/1519	Discharged
25	DCON(D)/19/1519	Discharged
28	DCON(E)/19/1519	Discharged

(please also provide details of relevant pre-commencement conditions that have been discharged – including references – and which pre-commencement conditions still need to be discharged)

4. Please provide details of any house builder(s) secured to develop the site:

Bloor Homes control the site and, as an established house builder, will be developing it.

a. What is their track record of building and selling in the local market?

Bloor Homes has been operating the Eastern Regional Office for over thirty years, delivering new homes and communities within Suffolk, Essex, Norfolk and Cambridgeshire. Bloor Homes is currently delivering new homes at Haughley and Stowupland (comprising 3 phases) within Mid Suffolk. Across the border, Bloor Homes is delivering new homes at Acton (Babergh District Council) and Marham Park (West Suffolk Council).

b. <u>If no house builder is yet in place, what progress has been made and when</u> will one be contracted to build out the site?

N/a

5. <u>Please provide the delivery intentions and anticipated start and build-out rates (from 1st April to 31st March of each year):</u>

21/22	22/23	23/24	24/25	25/26	5-year period delivery
5	60	60	60	25	210

26/27	27/28	28/29	29/30	30/31	31/32	32/33	33/34	34+
	1	•	-	-	-	-	•	-

(if the site is expected to deliver both within and beyond the five-year period – please detail the expected delivery beyond 1st April 2026 if known as well. This information may also inform the Council's emerging local plan trajectory.)

In support of the above trajectory, please also provide the following information:

a. When will construction on site likely begin (i.e. opening up works, not when the first house is delivered)?

Late 2021.

b. When is the first house anticipated to be completed?

Spring 2022.

c. If relevant, is there a phasing plan for the site?

The Reserved Matters for the Site comprises 210 dwellings, in accordance with the Outline Permission. The Site is proposed to be delivered as a single phase by Bloor Homes, as the sole house builder.

(If there is please provide basic details including when each phase is likely to start/complete and how many homes in each phase)

d. How many outlets are likely to be delivering from the site and/or phase?

1.

e. What level of affordable housing is to be delivered on the site and when are these likely to be delivered? Has a Registered Provider been selected?

35% affordable housing in accordance with Local Planning Policy will be secured on site. The affordable housing will be delivered in accordance with the timetable and requirements of the S106 secured under the Outline Permission. Bloor Homes have a dedicated Housing Partnership Team who secures the Registered Provider and have an established track record of doing so within Mid Suffolk and the wider area of Suffolk.

f. <u>Please summarise why there is a realistic prospect of achieving the rate of</u> build out assumed for the site.

Delivery rate is realistic based on the previous experience of Bloor Homes on similar sized schemes within Mid Suffolk and the wider area of Suffolk.

g. If the site is already under-construction and you estimate a higher build rate than has been achieved on the site in the most recent years, please explain why this increase is realistic.

N/a

- 6. What are the key risks to achieving the trajectory identified above and how are you mitigating against these risks? In particular:
 - a. <u>Has a S106 been agreed with the Council for this site? If not when do you</u> anticipate one to be agreed?

Yes, S106 was agreed under the Outline Permission.

b. <u>Is the development viable as approved / allocated, or do you anticipate</u> amendments will need to be made?

Yes, the development as submitted for Outline Permission and Reserved Matters Submission is viable.

c. <u>Is the site available for development now?</u>

Yes, as demonstrated by the approved and submitted applications.

d. Are there site ownership, access or other legal constraints that could affect the commencement of development? (i.e. ransom strips, land assembly issues etc).

e. What (if any) infrastructure provision is necessary to support / enable the development to commence and is there funding in place to deliver it?

All infrastructure required has been agreed within the approved Outline Planning Permission and funding mechanisms agreed.

(if the development is reliant on or has secured any grant funding for relevant supporting infrastructure please provide details of this here)

f. What could be the impact, if any, of the COVID-19 pandemic be on the delivery of this site or achievement of the build out rate in this five-year period? How are you mitigating against any risks?

At the moment we are not anticipating there to be an impact on build but the progress of build will be led by market conditions which are closely monitored. The build rate will be adjusted accordingly.

g. Are there any other key risks to the delivery of this site not covered above and how will they be mitigated?

No.

Signed on behalf of Bloor Homes	E.Gladwin
Name	Emma Gladwin
Position	Agent, Strutt & Parker
Date	19/08/2021

Site Address:	
Old Norwich Road, Whitton	
Developer/Site Promoter:	
Bellway Homes	

Purpose of this proforma:

This proforma has been prepared in order to gather relevant site-specific evidence to allow Mid-Suffolk and Babergh District Councils to prepare the Council's respective five-year housing land supply positions. In accordance with policy and guidance major sites benefitting from a detailed permission (i.e. reserved matters or full permission) are presumed deliverable. Unless otherwise stated we will presume your site is indeed deliverable.

However, to gather as much information as possible, we are seeking the below information to confirm delivery rates and other relevant information.

- 1. Site Planning Status (completed by the Council):
 - Allocation reference: [INSERT]
 - Outline Planning Permission reference: [INSERT]
 - Reserved Matters reference: [INSERT]
 - Full Planning Permission reference: [INSERT]
 - Brownfield Register reference: [INSERT]
 - Permission in Principle reference: [INSERT]
 - No Planning Status/Other (please explain): [INSERT]
- 2. <u>Please provide the delivery intentions and anticipated start and build-out rates (from</u> 1st April to 31st March of each year):

21/22	22/23	23/24	24/25	25/26	5-year period delivery
0	51	60	62	17	XX

26/27	27/28	28/29	29/30	30/31	31/32	32/33	33/34	34+
XX	XX							

(please also provide the expected delivery beyond 1st April 2026 if known. This information may also inform the Council's emerging local plan trajectory)

3. What impact, if any, are you anticipating that the COVID-19 pandemic or other delivery risks will have on the number of dwellings to be completed from the 1st April 2021 to the 31st March 2026?

Delays to materials being delivered and work force levels. Mitigate these as issues arise.

4. <u>In support of the above trajectory, please provide a brief justification for the assumed build rates with refence to factors such as the number of outlets, affordable housing, and market trends:</u>

[<mark>INSERT</mark>]

Signed on behalf of [insert name of developer/site promoter]	J. (. Carvell
Name	Sarah Cornwell
Position	Senior Planner
Date	31.8.2021

Site Address:

[Land adjacent Greenacres, Garden House Lane, Rickinghall Superior]

Developer/Site Promoter:

[Ruby Homes]

Purpose of this proforma:

This proforma has been prepared in order to gather relevant site-specific evidence to allow Mid-Suffolk and Babergh District Councils to determine the deliverability of the site in question. The questions below have been tailored to address the deliverability factors cited in Annex 2 of the revised National Planning Policy Framework (2021) and the National Planning Policy Guidance (ID: 68-007). In particular, for major development sites not benefitting from full permission, the Council can only include them within its five-year land supply if there is 'clear evidence' that housing completions will begin on site within five years.

The information sought below is necessary for the Councils to make an effective judgement as to whether the site in question is deliverable. Therefore, please provide as much detail as possible when responding to the questions. Absent this, the Councils may not be able to conclude the site in question is deliverable. Not all of the questions will be relevant for your site – for example if development has already commenced – but please try to complete as fully as you can.

1. Site Planning Status (completed by the Council):

- Allocation reference: [LA050]
- Outline Planning Permission reference: [3858/16/OUT]
- Reserved Matters reference: [TBC]
- Full Planning Permission reference: [INSERT]
- Brownfield Register reference: [INSERT]
- Permission in Principle reference: [INSERT]
- No Planning Status/Other (please explain): [INSERT]
- 2. What progress is being made towards the submission of application(s) (i.e. Outline & RM or Full applications) required to be granted before development may lawfully commence?

Ruby Homes have entered into an agreement to purchase the land subject to reserved matter approval, which obliges them to submit a reserved matters application prior to the date specific in the outline planning permission (19th November 2021); a reserved matters application is currently being prepared, and will be submitted imminently.

(please include any pre-application references, anticipated dates of submission for future applications and justification for why the date anticipated is realistic)

3. What progress is being made on site assessment work and the discharge of conditions required for an application submission and / or before development may lawfully commence?

Ruby Homes will shortly be seeking to discharge pre-commencement planning conditions.

(please also provide details of relevant pre-commencement conditions that have been discharged – including references – and which pre-commencement conditions still need to be discharged)

4. Please provide details of any house builder(s) secured to develop the site:

Ruby Homes (East Anglia Ltd)

a. What is their track record of building and selling in the local market?

They have built out a number of residential developments in the local area, particularly around Stowmarket and Ipswich.

b. <u>If no house builder is yet in place, what progress has been made and when will one be contracted to build out the site?</u>

N/A

5. <u>Please provide the delivery intentions and anticipated start and build-out rates (from 1st April to 31st March of each year):</u>

21/22	22/23	23/24	24/25	25/26	5-year period
					delivery
<mark>-</mark>	<mark>11</mark>	<mark>21</mark>	<mark>10</mark>	<u>-</u>	<mark>42</mark>

26/27	27/28	28/29	29/30	30/31	31/32	32/33	33/34	34+
XX	XX							

(if the site is expected to deliver both within and beyond the five-year period – please detail the expected delivery beyond 1st April 2026 if known as well. This information may also inform the Council's emerging local plan trajectory.)

<u>In support of the above trajectory, please also provide the following information:</u>

a. When will construction on site likely begin (i.e. opening up works, not when the first house is delivered)?

July 2022

b. When is the first house anticipated to be completed?

November 2022

c. If relevant, is there a phasing plan for the site?

N/A

(If there is please provide basic details including when each phase is likely to start/complete and how many homes in each phase)

d. How many outlets are likely to be delivering from the site and/or phase?

1

e. What level of affordable housing is to be delivered on the site and when are these likely to be delivered? Has a Registered Provider been selected?

15 - Within 2023/24

f. Please summarise why there is a realistic prospect of achieving the rate of build out assumed for the site.

A developer is under contract to submit a reserved matters application, and thereafter obliged to purchase the land. Their intention is then to progress development swiftly, in order to provide them with a return in their investment.

g. If the site is already under-construction and you estimate a higher build rate than has been achieved on the site in the most recent years, please explain why this increase is realistic.

N/A

- 6. What are the key risks to achieving the trajectory identified above and how are you mitigating against these risks? In particular:
 - a. <u>Has a S106 been agreed with the Council for this site? If not when do you</u> anticipate one to be agreed?

Yes

b. <u>Is the development viable as approved / allocated, or do you anticipate</u> amendments will need to be made?

Viable as approved

c. Is the site available for development now?

Yes

d.	Are there site ownership, access or other legal constraints that could affect
	the commencement of development? (i.e. ransom strips, land assembly
	issues etc).

No

e. What (if any) infrastructure provision is necessary to support / enable the development to commence and is there funding in place to deliver it?

Only the provision of a footpath on highway land, which is easily achievable.

(if the development is reliant on or has secured any grant funding for relevant supporting infrastructure please provide details of this here)

f. What could be the impact, if any, of the COVID-19 pandemic be on the delivery of this site or achievement of the build out rate in this five-year period? How are you mitigating against any risks?

None anticipated

g. Are there any other key risks to the delivery of this site not covered above and how will they be mitigated?

No

Signed on behalf of Mr E Harvey, land owner	10 lls
Name	Tim Waller
Position	Director, Waller Planning
Date	11 th August 2021

Site Address:

Kingsbrook Place, Station Road, Elmswell (Former Bacon Factory)

Developer/Site Promoter:

Taylor Wimpey

Purpose of this proforma:

This proforma has been prepared in order to gather relevant site-specific evidence to allow Mid-Suffolk and Babergh District Councils to prepare the Council's respective five-year housing land supply positions. In accordance with policy and guidance major sites benefitting from a detailed permission (i.e. reserved matters or full permission) are presumed deliverable. Unless otherwise stated we will presume your site is indeed deliverable.

However, to gather as much information as possible, we are seeking the below information to confirm delivery rates and other relevant information.

- 1. <u>Site Planning Status (completed by the Council):</u>
 - Allocation reference: [INSERT]
 - Outline Planning Permission reference: [INSERT]
 - Reserved Matters reference: [INSERT]
 - Full Planning Permission reference: [INSERT]
 - Brownfield Register reference: [INSERT]
 - Permission in Principle reference: [INSERT]
 - No Planning Status/Other (please explain): [INSERT]
- 2. <u>Please provide the delivery intentions and anticipated start and build-out rates (from 1st April to 31st March of each year):</u>

21/22	22/23	23/24	24/25	25/26	5-year period delivery
38	00	00	00	00	00

26/27	27/28	28/29	29/30	30/31	31/32	32/33	33/34	34+
00	00	00	00	00	00	00	00	00

(please also provide the expected delivery beyond 1st April 2026 if known. This information may also inform the Council's emerging local plan trajectory)

3. What impact, if any, are you anticipating that the COVID-19 pandemic or other delivery risks will have on the number of dwellings to be completed from the 1st April 2021 to the 31st March 2026?

Availability of Materials, Potential Labour shortages

4. <u>In support of the above trajectory, please provide a brief justification for the assumed build rates with refence to factors such as the number of outlets, affordable housing, and market trends:</u>

There is a single Sales Outlet which is due to allow us to sell the remaining 38 houses (all private). The number of homes is consistent with current projections.

Signed on behalf of Taylor Wimpey	
Name	Andrew Wright
Position	Design and Planning Manager
Date	02 August 2021

Site Address:

Land to the North and West of School Road, Elmswell

Developer/Site Promoter:

Christchurch Land & Estates (Elmswell South) Limited / Bloor Homes

Purpose of this proforma:

This proforma has been prepared in order to gather relevant site-specific evidence to allow Mid-Suffolk and Babergh District Councils to prepare the Council's respective five-year housing land supply positions. In accordance with policy and guidance major sites benefitting from a detailed permission (i.e. reserved matters or full permission) are presumed deliverable. Unless otherwise stated we will presume your site is indeed deliverable.

However, to gather as much information as possible, we are seeking the below information to confirm delivery rates and other relevant information.

- 1. Site Planning Status (completed by the Council):
 - Allocation reference: [INSERT]
 - Outline Planning Permission reference: [INSERT]
 - Reserved Matters reference: [INSERT]
 - Full Planning Permission reference: [INSERT]
 - Brownfield Register reference: [INSERT]
 - Permission in Principle reference: [INSERT]
 - No Planning Status/Other (please explain): [INSERT]

The site is allocated in the emerging Local Plan currently at examination.

An outline planning application has been made for 86 dwellings (DC/18/02146). The site enjoys the benefit of the planning committee resolution to approve, earlier this year.

The reserved matters application has been prepared and is soon to be submitted.

2. <u>Please provide the delivery intentions and anticipated start and build-out rates (from 1st April to 31st March of each year):</u>

21/22	22/23	23/24	24/25	25/26	5-year period delivery
XX	86	XX	XX	XX	XX

It is hoped that the reserved matters application will be submitted shortly, together with the discharge of planning conditions.

The developers (Bloor Homes), we understand, wish to commence on site "next year".

The planning application is for 86 dwellings (including affordable).

We would be hopeful, as we have expressed in the trajectory, that the "build" period would be in the order of 12/24 months.

26/27	27/28	28/29	29/30	30/31	31/32	32/33	33/34	34+
XX	XX							

(please also provide the expected delivery beyond 1st April 2026 if known. This information may also inform the Council's emerging local plan trajectory)

3. What impact, if any, are you anticipating that the COVID-19 pandemic or other delivery risks will have on the number of dwellings to be completed from the 1st April 2021 to the 31st March 2026?

We do not anticipate any impacts because of Covid.

4. <u>In support of the above trajectory, please provide a brief justification for the assumed build rates with refence to factors such as the number of outlets, affordable housing, and market trends:</u>

This is a site with the benefit of a resolution to approve at planning committee for 86 dwellings.

This includes affordable housing.

As indicated, we believe the trajectory to "build" over a 12/24 month period to be an accurate estimate.

Signed on behalf of [insert name of developer/site promoter]	
Name	
Position	
Date	

Site Address:

Site 3C and 3D Land South of Gun Cotton Way, Stowmarket

Developer/Site Promoter:

Bellway Homes Ltd.

Purpose of this proforma:

This proforma has been prepared in order to gather relevant site-specific evidence to allow Mid-Suffolk and Babergh District Councils to prepare the Council's respective five-year housing land supply positions. In accordance with policy and guidance major sites benefitting from a detailed permission (i.e. reserved matters or full permission) are presumed deliverable. Unless otherwise stated we will presume your site is indeed deliverable.

However, to gather as much information as possible, we are seeking the below information to confirm delivery rates and other relevant information.

- 1. <u>Site Planning Status (completed by the Council):</u>
 - Allocation reference: [INSERT]
 - Outline Planning Permission reference: [INSERT]
 - Reserved Matters reference: [INSERT]
 - Full Planning Permission reference: DC/20/04723
 - Brownfield Register reference: [INSERT]
 - Permission in Principle reference: [INSERT]
 - No Planning Status/Other (please explain): [INSERT]
- 2. <u>Please provide the delivery intentions and anticipated start and build-out rates (from</u> 1st April to 31st March of each year):

21/22	22/23	23/24	24/25	25/26	5-year period delivery
26	48	48	19	XX	XX

26/27	27/28	28/29	29/30	30/31	31/32	32/33	33/34	34+
XX	XX							

(please also provide the expected delivery beyond 1st April 2026 if known. This information may also inform the Council's emerging local plan trajectory)

Classification: Internal

3. What impact, if any, are you anticipating that the COVID-19 pandemic or other delivery risks will have on the number of dwellings to be completed from the 1st April 2021 to the 31st March 2026?

Shortage of materials may delay delivery.

4. <u>In support of the above trajectory, please provide a brief justification for the assumed build rates with referce to factors such as the number of outlets, affordable housing, and market trends:</u>

On average we have assumed 36 private dwellings and 12 affordable dwellings per full year.

Signed on behalf of Bellway Homes Ltd.	
Name	Laura Dudley-Smith
Position	Associated Director – Strutt & Parker
Date	20 th August 2021

Classification: Internal

Site Address:

DC/19/02090 - Land To The East Of, Ixworth Road, Thurston, Suffolk

Developer/Site Promoter:

Gladman Developments Ltd

Purpose of this proforma:

This proforma has been prepared in order to gather relevant site-specific evidence to allow Mid-Suffolk and Babergh District Councils to determine the deliverability of the site in question. The questions below have been tailored to address the deliverability factors cited in Annex 2 of the revised National Planning Policy Framework (2021) and the National Planning Policy Guidance (ID: 68-007). In particular, for major development sites not benefitting from full permission, the Council can only include them within its five-year land supply if there is 'clear evidence' that housing completions will begin on site within five years.

The information sought below is necessary for the Councils to make an effective judgement as to whether the site in question is deliverable. Therefore, please provide as much detail as possible when responding to the questions. Absent this, the Councils may not be able to conclude the site in question is deliverable. Not all of the questions will be relevant for your site – for example if development has already commenced – but please try to complete as fully as you can.

- 1. Site Planning Status (completed by the Council):
 - Allocation reference: [INSERT]
 - Outline Planning Permission reference: [INSERT]
 - Reserved Matters reference: [INSERT]
 - Full Planning Permission reference: [INSERT]
 - Brownfield Register reference: [INSERT]
 - Permission in Principle reference: [INSERT]
 - No Planning Status/Other (please explain): [INSERT]
- 2. What progress is being made towards the submission of application(s) (i.e. Outline & RM or Full applications) required to be granted before development may lawfully commence?

Section 106 document awaiting completion.

(please include any pre-application references, anticipated dates of submission for future applications and justification for why the date anticipated is realistic)

3. What progress is being made on site assessment work and the discharge of conditions required for an application submission and / or before development may lawfully commence?

[INSERT]

(please also provide details of relevant pre-commencement conditions that have been discharged – including references – and which pre-commencement conditions still need to be discharged)

4. Please provide details of any house builder(s) secured to develop the site:

Site has been marketed, site awaiting completion of legal document

- a. What is their track record of building and selling in the local market?
- b. <u>If no house builder is yet in place, what progress has been made and when will one be contracted to build out the site?</u>

As above, site has been marketed. Sale will complete once permission is issused.

5. <u>Please provide the delivery intentions and anticipated start and build-out rates (from 1st April to 31st March of each year):</u>

21/22	22/23	23/24	24/25	25/26	5-year period delivery
	40	40	40	40	160

26/27	27/28	28/29	29/30	30/31	31/32	32/33	33/34	34+
50	XX	XX						

(if the site is expected to deliver both within and beyond the five-year period – please detail the expected delivery beyond 1st April 2026 if known as well. This information may also inform the Council's emerging local plan trajectory.)

In support of the above trajectory, please also provide the following information:

a. When will construction on site likely begin (i.e. opening up works, not when the first house is delivered)?

Following completion of legal agreement and sale.

b. When is the first house anticipated to be completed?

Following completion of legal agreement and sale. Will be able to complete in 21/22 should this happen.

c. If relevant, is there a phasing plan for the site?

No.

(If there is please provide basic details including when each phase is likely to start/complete and how many homes in each phase)

d. How many outlets are likely to be delivering from the site and/or phase?

1 assumed.

e. What level of affordable housing is to be delivered on the site and when are these likely to be delivered? Has a Registered Provider been selected?

35%. No RP selected.

f. Please summarise why there is a realistic prospect of achieving the rate of build out assumed for the site.

Likely to be a volume housebuilder undertaking construction.

g. If the site is already under-construction and you estimate a higher build rate than has been achieved on the site in the most recent years, please explain why this increase is realistic.

n/a

- 6. What are the key risks to achieving the trajectory identified above and how are you mitigating against these risks? In particular:
 - a. <u>Has a S106 been agreed with the Council for this site? If not when do you anticipate one to be agreed?</u>

Document able to complete imminently.

b. <u>Is the development viable as approved / allocated, or do you anticipate amendments will need to be made?</u>

Viable as proposed.

c. Is the site available for development now?

Yes

d.	Are there site ownership, access or other legal constraints that could affect
	the commencement of development? (i.e. ransom strips, land assembly
	issues etc).

No

e. What (if any) infrastructure provision is necessary to support / enable the development to commence and is there funding in place to deliver it?

n/a

(if the development is reliant on or has secured any grant funding for relevant supporting infrastructure please provide details of this here)

f. What could be the impact, if any, of the COVID-19 pandemic be on the delivery of this site or achievement of the build out rate in this five-year period? How are you mitigating against any risks?

n/a

g. Are there any other key risks to the delivery of this site not covered above and how will they be mitigated?

No

Signed on behalf of [insert name of developer/site promoter]	Gladman Developments Ltd.
Name	Stuart Carvel
Position	Planning Director
Date	27/08/2021

Site Address:

Former Needham Chalks, Ipswich Road, Needham Market

Developer/Site Promoter:

Hopkins Homes Limited

Purpose of this proforma:

This proforma has been prepared in order to gather relevant site-specific evidence to allow Mid-Suffolk and Babergh District Councils to prepare the Council's respective five-year housing land supply positions. In accordance with policy and guidance major sites benefitting from a detailed permission (i.e. reserved matters or full permission) are presumed deliverable. Unless otherwise stated we will presume your site is indeed deliverable.

However, to gather as much information as possible, we are seeking the below information to confirm delivery rates and other relevant information.

- 1. Site Planning Status (completed by the Council):
 - Allocation reference: [INSERT]
 - Outline Planning Permission reference: 3153/14
 - Reserved Matters reference: [INSERT]
 - Full Planning Permission reference: [INSERT]
 - Brownfield Register reference: [INSERT]
 - Permission in Principle reference: [INSERT]
 - No Planning Status/Other (please explain): [INSERT]
- 2. <u>Please provide the delivery intentions and anticipated start and build-out rates (from</u> 1st April to 31st March of each year):

21/22	22/23	23/24	24/25	25/26	5-year period
					delivery
<mark>42</mark>	<mark>36</mark>	<mark>36</mark>	<mark>36</mark>	9	<mark>159</mark>

26/27	27/28	28/29	29/30	30/31	31/32	32/33	33/34	34+
XX	XX							

(please also provide the expected delivery beyond 1st April 2026 if known. This information may also inform the Council's emerging local plan trajectory)

3. What impact, if any, are you anticipating that the COVID-19 pandemic or other delivery risks will have on the number of dwellings to be completed from the 1st April 2021 to the 31st March 2026?

[None]

4. <u>In support of the above trajectory, please provide a brief justification for the assumed build rates with refence to factors such as the number of outlets, affordable housing, and market trends:</u>

[In depth previous sales and market knowledge – site now nearing completion]

Signed on behalf of [insert name of developer/site promoter]	
Name	Chris Smith
Position	Development Planner
Date	20th August 2021

Site Address:	
Land South of Union Road, Onehouse	
Developer/Site Promoter:	
Hopkins Homes Limited	

Purpose of this proforma:

This proforma has been prepared in order to gather relevant site-specific evidence to allow Mid-Suffolk and Babergh District Councils to prepare the Council's respective five-year housing land supply positions. In accordance with policy and guidance major sites benefitting from a detailed permission (i.e. reserved matters or full permission) are presumed deliverable. Unless otherwise stated we will presume your site is indeed deliverable.

However, to gather as much information as possible, we are seeking the below information to confirm delivery rates and other relevant information.

- 1. Site Planning Status (completed by the Council):
 - Allocation reference: [INSERT]
 - Outline Planning Permission reference: 4455/16
 - Reserved Matters reference: [INSERT]
 - Full Planning Permission reference: [INSERT]
 - Brownfield Register reference: [INSERT]
 - Permission in Principle reference: [INSERT]
 - No Planning Status/Other (please explain): [INSERT]
- 2. <u>Please provide the delivery intentions and anticipated start and build-out rates (from</u> 1st April to 31st March of each year):

21/22	22/23	23/24	24/25	25/26	5-year period delivery
<mark>58</mark>	<mark>46</mark>	<mark>36</mark>	<mark>36</mark>	<mark>36</mark>	<mark>212</mark>

26/27	27/28	28/29	29/30	30/31	31/32	32/33	33/34	34+
<mark>36</mark>	<mark>36</mark>	<mark>6</mark>	XX	XX	XX	XX	XX	XX

(please also provide the expected delivery beyond 1st April 2026 if known. This information may also inform the Council's emerging local plan trajectory)

3. What impact, if any, are you anticipating that the COVID-19 pandemic or other delivery risks will have on the number of dwellings to be completed from the 1st April 2021 to the 31st March 2026?

[None]

4. <u>In support of the above trajectory, please provide a brief justification for the assumed build rates with refence to factors such as the number of outlets, affordable housing, and market trends:</u>

[In depth previous sales and market knowledge]

Signed on behalf of [insert name of developer/site promoter]	
Name	Chris Smith
Position	Development Planner
Date	20 th August 2021

Site Address: Land at Highfield, Norton Road, Thurston Developer/Site Promoter: Hopkins Homes Limited

Purpose of this proforma:

This proforma has been prepared in order to gather relevant site-specific evidence to allow Mid-Suffolk and Babergh District Councils to prepare the Council's respective five-year housing land supply positions. In accordance with policy and guidance major sites benefitting from a detailed permission (i.e. reserved matters or full permission) are presumed deliverable. Unless otherwise stated we will presume your site is indeed deliverable.

However, to gather as much information as possible, we are seeking the below information to confirm delivery rates and other relevant information.

- 1. Site Planning Status (completed by the Council):
 - Allocation reference: [INSERT]
 - Outline Planning Permission reference:
 - Reserved Matters reference: DC/18/01376
 - Full Planning Permission reference: [INSERT]
 - Brownfield Register reference: [INSERT]
 - Permission in Principle reference: [INSERT]
 - No Planning Status/Other (please explain): [INSERT]
- 2. <u>Please provide the delivery intentions and anticipated start and build-out rates (from</u> 1st April to 31st March of each year):

21/22	22/23	23/24	24/25	25/26	5-year period delivery
<mark>45</mark>	<mark>57</mark>	<mark>18</mark>	XX	XX	<mark>120</mark>

26/27	27/28	28/29	29/30	30/31	31/32	32/33	33/34	34+
XX	XX							

(please also provide the expected delivery beyond 1st April 2026 if known. This information may also inform the Council's emerging local plan trajectory)

3. What impact, if any, are you anticipating that the COVID-19 pandemic or other delivery risks will have on the number of dwellings to be completed from the 1st April 2021 to the 31st March 2026?

[None]

4. <u>In support of the above trajectory, please provide a brief justification for the assumed build rates with refence to factors such as the number of outlets, affordable housing, and market trends:</u>

[In depth previous sales and market knowledge – site now nearing completion]

Signed on behalf of [insert name of developer/site promoter]	
Name	Chris Smith
Position	Development Planner
Date	20th August 2021

Site Address:

Land South Of The Street, Stoneham Aspal, IP14 6AN

Developer/Site Promoter:

Capel Properties Ltd

Purpose of this proforma:

This proforma has been prepared in order to gather relevant site-specific evidence to allow Mid-Suffolk and Babergh District Councils to determine the deliverability of the site in question. The questions below have been tailored to address the deliverability factors cited in Annex 2 of the revised National Planning Policy Framework (2021) and the National Planning Policy Guidance (ID: 68-007). In particular, for major development sites not benefitting from full permission, the Council can only include them within its five-year land supply if there is 'clear evidence' that housing completions will begin on site within five years.

The information sought below is necessary for the Councils to make an effective judgement as to whether the site in question is deliverable. Therefore, please provide as much detail as possible when responding to the questions. Absent this, the Councils may not be able to conclude the site in question is deliverable. Not all of the questions will be relevant for your site – for example if development has already commenced – but please try to complete as fully as you can.

- 1. Site Planning Status (completed by the Council):
 - Allocation reference:
 - Outline Planning Permission reference:
 - Reserved Matters reference:
 - Full Planning Permission reference:
 - Brownfield Register reference:
 - Permission in Principle reference:
 - No Planning Status/Other (please explain): Resolution to grant DC/19/02299
- What progress is being made towards the submission of application(s) (i.e. Outline & RM or Full applications) required to be granted before development may lawfully commence?

Currently in discussions with land owners

(please include any pre-application references, anticipated dates of submission for future applications and justification for why the date anticipated is realistic)

3. What progress is being made on site assessment work and the discharge of conditions required for an application submission and / or before development may lawfully commence?

Client obtaining quotes for these

(please also provide details of relevant pre-commencement conditions that have been discharged – including references – and which pre-commencement conditions still need to be discharged)

4. Please provide details of any house builder(s) secured to develop the site:

TBC

a. What is their track record of building and selling in the local market?

TBC

b. <u>If no house builder is yet in place, what progress has been made and when</u> will one be contracted to build out the site?

TBC

5. <u>Please provide the delivery intentions and anticipated start and build-out rates (from</u> 1st April to 31st March of each year):

	21/22	22/23	23/24	24/25	25/26	5-year period delivery
Ī	XX	XX	XX	XX	XX	46 TBC

ı	20/27	27/20	20/20	20/20	20/24	24/22	20/22	22/24	24.
	26/27	27/28	28/29	29/30	30/31	31/32	32/33	33/34	34+
	XX	XX							

(if the site is expected to deliver both within and beyond the five-year period – please detail the expected delivery beyond 1st April 2026 if known as well. This information may also inform the Council's emerging local plan trajectory.)

In support of the above trajectory, please also provide the following information:

a. When will construction on site likely begin (i.e. opening up works, not when the first house is delivered)?

April 2022 TBC

b. When is the first house anticipated to be completed?

TBC

c. If relevant, is there a phasing plan for the site?

TBC

(If there is please provide basic details including when each phase is likely to start/complete and how many homes in each phase)

d. How many outlets are likely to be delivering from the site and/or phase?

TBC

e. What level of affordable housing is to be delivered on the site and when are these likely to be delivered? Has a Registered Provider been selected?

TBC

f. <u>Please summarise why there is a realistic prospect of achieving the rate of</u> build out assumed for the site.

TBC

g. If the site is already under-construction and you estimate a higher build rate than has been achieved on the site in the most recent years, please explain why this increase is realistic.

N/A

- 6. What are the key risks to achieving the trajectory identified above and how are you mitigating against these risks? In particular:
 - a. <u>Has a S106 been agreed with the Council for this site? If not when do you anticipate one to be agreed?</u>

TBC

b. <u>Is the development viable as approved / allocated, or do you anticipate</u> amendments will need to be made?

Currently being assessed

c. <u>Is the site available for development now?</u>

No

d. Are there site ownership, access or other legal constraints that could affect the commencement of development? (i.e. ransom strips, land assembly issues etc).

Currently being assessed

e. What (if any) infrastructure provision is necessary to support / enable the development to commence and is there funding in place to deliver it?

TBC

(if the development is reliant on or has secured any grant funding for relevant supporting infrastructure please provide details of this here)

f. What could be the impact, if any, of the COVID-19 pandemic be on the delivery of this site or achievement of the build out rate in this five-year period? How are you mitigating against any risks?

TBC

g. Are there any other key risks to the delivery of this site not covered above and how will they be mitigated?

TBC

Signed on behalf of Capel Properties Ltd	
Name	Sarah Parkin
Position	Administrator for and on behalf of Patrick Allen & Assosiates
Date	30.09.2021

Site Address:
Land off Ixworth Road, Thurston
Developer:
Persimmon Homes

Purpose of this proforma:

This proforma has been prepared in order to gather relevant site-specific evidence to allow Mid-Suffolk and Babergh District Councils to prepare the Council's respective five-year housing land supply positions. In accordance with policy and guidance major sites benefitting from a detailed permission (i.e. reserved matters or full permission) are presumed deliverable. Unless otherwise stated we will presume your site is indeed deliverable.

However, to gather as much information as possible, we are seeking the below information to confirm delivery rates and other relevant information.

1. <u>Site Planning Status (completed by the Council):</u>

• Outline Planning Permission reference: 4963/16

Reserved Matters reference: DC/18/03547

2. <u>Please provide the delivery intentions and anticipated start and build-out rates (from 1st April to 31st March of each year):</u>

21/22	22/23	23/24	24/25	25/26	5-year period delivery
80	70	-	-	-	248

26/27	27/28	28/29	29/30	30/31	31/32	32/33	33/34	34+
-	ı	ı	-	-	-	•	ı	-

(please also provide the expected delivery beyond 1st April 2026 if known. This information may also inform the Council's emerging local plan trajectory)

3. What impact, if any, are you anticipating that the COVID-19 pandemic or other delivery risks will have on the number of dwellings to be completed from the 1st April 2021 to the 31st March 2026?

Apart from an initial site shut down in the first lockdown, the development has not been affected by the pandemic and construction is well under way with sales strong.

4. <u>In support of the above trajectory, please provide a brief justification for the assumed build rates with refence to factors such as the number of outlets, affordable housing, and market trends:</u>

The site is owned and being developed by Persimmon Homes. One of our key strengths is delivery. 98 Units have been completed since commencing development in November 2019, and we are confident in delivering the units on this site within the timeframes outlined above.

Signed on behalf of Persimmon Homes	Sulla
Name	Stuart McAdam
Position	Planning Manager
Date	28.09.21

Site Address:
Eye Airfield, Castleton Way, Eye
Developer/Site Promoter:
Persimmon Homes

Purpose of this proforma:

This proforma has been prepared in order to gather relevant site-specific evidence to allow Mid-Suffolk and Babergh District Councils to determine the deliverability of the site in question. The questions below have been tailored to address the deliverability factors cited in Annex 2 of the revised National Planning Policy Framework (2021) and the National Planning Policy Guidance (ID: 68-007). In particular, for major development sites not benefitting from full permission, the Council can only include them within its five-year land supply if there is 'clear evidence' that housing completions will begin on site within five years.

The information sought below is necessary for the Councils to make an effective judgement as to whether the site in question is deliverable. Therefore, please provide as much detail as possible when responding to the questions. Absent this, the Councils may not be able to conclude the site in question is deliverable. Not all of the questions will be relevant for your site – for example if development has already commenced – but please try to complete as fully as you can.

- 1. Site Planning Status (completed by the Council):
 - Allocation reference: Policy 4 of the Eye Neighbourhood Plan
 - Outline Planning Permission reference: 3563/15
- 2. What progress is being made towards the submission of application(s) (i.e. Outline & RM or Full applications) required to be granted before development may lawfully commence?

A Reserved Matters application (Ref. DC/21/00609/RM) for Phase 1 comprising 138 dwellings was submitted on 5th February 2021. Following initial feedback from the District and Town Council, a series of meetings have been held between Persimmon and the District and Town Council. The meetings were positive with further helpful feedback and an amended layout has been agreed in principle. Amendments are currently being made to the elevations and a revised planning pack will be submitted to the Council in the week commencing 4th October 2021. The hope is that the application can be presented to the Planning Committee in November 2021.

3. What progress is being made on site assessment work and the discharge of conditions required for an application submission and / or before development may lawfully commence?

The planning application is accompanied by a suite of supporting documents.

4. Please provide details of any house builder(s) secured to develop the site:

Persimmon Homes will develop this site.

a. What is their track record of building and selling in the local market?

Excellent

b. <u>If no house builder is yet in place, what progress has been made and when</u> will one be contracted to build out the site?

Persimmon Homes will build out the site.

5. <u>Please provide the delivery intentions and anticipated start and build-out rates (from</u> 1st April to 31st March of each year):

21/22	22/23	23/24	24/25	25/26	5-year period delivery
0	50	50	38	-	138

26/27	27/28	28/29	29/30	30/31	31/32	32/33	33/34	34+
-	-	-	-	-	-	-	-	-

(if the site is expected to deliver both within and beyond the five-year period – please detail the expected delivery beyond 1st April 2026 if known as well. This information may also inform the Council's emerging local plan trajectory.)

In support of the above trajectory, please also provide the following information:

a. When will construction on site likely begin (i.e. opening up works, not when the first house is delivered)?

January 2022.

b. When is the first house anticipated to be completed?

July 2022

c. <u>If relevant, is there a phasing plan for the site?</u>

The development will be built out in two Phases. Phase 1 (the current phase) is for 138 dwellings and Phase 2 (127 dwellings) will be submitted in 2022/23.

d. How many outlets are likely to be delivering from the site and/or phase?

One.

e. What level of affordable housing is to be delivered on the site and when are these likely to be delivered? Has a Registered Provider been selected?

20% as stated in the s106. RP not yet assigned.

f. <u>Please summarise why there is a realistic prospect of achieving the rate of</u> build out assumed for the site.

There are no viability issues with the site and no major constraints that would stall development. Unless there is a significant change in the housing market, viability will not affect Persimmon's ability to deliver housing within 5 years. The Covid-19 pandemic has not had a detrimental impact on sales thus far.

g. If the site is already under-construction and you estimate a higher build rate than has been achieved on the site in the most recent years, please explain why this increase is realistic.

n/a

- 6. What are the key risks to achieving the trajectory identified above and how are you mitigating against these risks? In particular:
 - a. <u>Has a S106 been agreed with the Council for this site? If not when do you</u> anticipate one to be agreed?

The s106 has been secured as part of the outline application.

b. <u>Is the development viable as approved / allocated, or do you anticipate</u> amendments will need to be made?

There are no viability issues on this site. The s106 requirements have been established at the outline planning stage and 20% affordable housing is provided in line with the s106. Unless there is a significant change in the housing market, viability will not affect Persimmon's ability to deliver housing within 5 years.

c. <u>Is the site available for develop</u>ment now?

Yes - Pending achieving approval of the reserved matters and finalising contractual issues with the landowner.

d. Are there site ownership, access or other legal constraints that could affect the commencement of development? (i.e. ransom strips, land assembly issues etc).

No.

e. What (if any) infrastructure provision is necessary to support / enable the development to commence and is there funding in place to deliver it?

There are no significant infrastructure requirements associated with this site.

f. What could be the impact, if any, of the COVID-19 pandemic be on the delivery of this site or achievement of the build out rate in this five-year period? How are you mitigating against any risks?

Unless there is a significant change in the housing market as a result of the Covid-19 pandemic which results in a significant downturn in the economy this will not affect Persimmon's ability to deliver housing within 5 years. It is difficult to assess what impact may arise at this stage.

g. Are there any other key risks to the delivery of this site not covered above and how will they be mitigated?

No.

Signed on behalf of Persimmon Homes	Dustdan
Name	Stuart McAdam
Position	Planning Manager
Date	28.09.21

Mid-Suffolk & Babergh District Councils: Site Deliverability Proforma / Site Questions (2021) – CATEGORY B SITES

Site Address:

Land off Ellen Aldous Avenue, Hadleigh (Hadleigh Phase 2)

Developer:

Persimmon Homes

Purpose of this proforma:

This proforma has been prepared in order to gather relevant site-specific evidence to allow Mid-Suffolk and Babergh District Councils to determine the deliverability of the site in question. The questions below have been tailored to address the deliverability factors cited in Annex 2 of the revised National Planning Policy Framework (2021) and the National Planning Policy Guidance (ID: 68-007). In particular, for major development sites not benefitting from full permission, the Council can only include them within its five-year land supply if there is 'clear evidence' that housing completions will begin on site within five years.

The information sought below is necessary for the Councils to make an effective judgement as to whether the site in question is deliverable. Therefore, please provide as much detail as possible when responding to the questions. Absent this, the Councils may not be able to conclude the site in question is deliverable. Not all of the questions will be relevant for your site – for example if development has already commenced – but please try to complete as fully as you can.

1. Site Planning Status:

Allocation reference: Core Strategy CS6/Emerging Joint Local Plan LA028

2. What progress is being made towards the submission of application(s) (i.e. Outline & RM or Full applications) required to be granted before development may lawfully commence?

A planning application (Ref DC/19/05419) was submitted in September 2019 for 250 dwellings and an amendment to increase to 273 dwellings in December 2020. The application remains outstanding.

There is officer support for the proposals but the s106 contributions are still the subject of discussion with the LPA and Suffolk County Council. This matter needs to be resolved before taking the report to the Planning Committee. Persimmon hope that all outstanding issues can be finalised in the coming weeks.

3. What progress is being made on site assessment work and the discharge of conditions required for an application submission and / or before development may lawfully commence?

The application is accompanied by a suite of supporting documents and an archaeological investigation has been carried out on the site.

4. Please provide details of any house builder(s) secured to develop the site:

Persimmon Homes will develop this site which will lead on from the Phase 1b (Weavers Meadow) development.

a. What is their track record of building and selling in the local market?

Excellent.

b. <u>If no house builder is yet in place, what progress has been made and when will one be contracted to build out the site?</u>

Persimmon Homes will develop the site.

5. <u>Please provide the delivery intentions and anticipated start and build-out rates (from 1st April to 31st March of each year):</u>

21/22	22/23	23/24	24/25	25/26	5-year
					period delivery
11	80	80	80	22	273

26/27	27/28	28/29	29/30	30/31	31/32	32/33	33/34	34+
-	-	-	-	-	-	-	-	-

(if the site is expected to deliver both within and beyond the five-year period – please detail the expected delivery beyond 1st April 2026 if known as well. This information may also inform the Council's emerging local plan trajectory.)

In support of the above trajectory, please also provide the following information:

a. When will construction on site likely begin (i.e. opening up works, not when the first house is delivered)?

Assuming a resolution to grant permission is given in November 2021, we would move swiftly to conclude the s106 (an initial draft has been prepared) with a view to commencing on site in early 2022.

b. When is the first house anticipated to be completed?

Autumn 2022.

c. If relevant, is there a phasing plan for the site?

The development would be built out in one phase.

d. How many outlets are likely to be delivering from the site and/or phase?

Two – Charles Church in the north (89 homes) and Persimmon in the south (184 homes).

e. What level of affordable housing is to be delivered on the site and when are these likely to be delivered? Has a Registered Provider been selected?

Policy compliant 35%.

f. <u>Please summarise why there is a realistic prospect of achieving the rate of build out assumed for the site.</u>

There are no viability issues with the site and no major constraints that would stall development. Unless there is a significant change in the housing market, viability will not affect Persimmon's ability to deliver housing within 5 years. The Covid-19 pandemic has not had a detrimental impact on sales thus far.

g. If the site is already under-construction and you estimate a higher build rate than has been achieved on the site in the most recent years, please explain why this increase is realistic.

n/a

- 6. What are the key risks to achieving the trajectory identified above and how are you mitigating against these risks? In particular:
 - a. <u>Has a S106 been agreed with the Council for this site? If not when do you anticipate one to be agreed?</u>

The s106 is still under discussion.

b. <u>Is the development viable as approved / allocated, or do you anticipate amendments will need to be made?</u>

There are no viability issues on this site. Unless there is a significant change in the housing market, viability will not affect Persimmon's ability to deliver housing within 5 years.

c. Is the site available for development now?

Yes. Persimmon Homes own a large part of the site and will commence development as soon planning permission is granted and all the precommencement conditions are approved.

d. Are there site ownership, access or other legal constraints that could affect the commencement of development? (i.e. ransom strips, land assembly issues etc).

No.

e. What (if any) infrastructure provision is necessary to support / enable the development to commence and is there funding in place to deliver it?

There are no significant infrastructure requirements associated with this site.

f. What could be the impact, if any, of the COVID-19 pandemic be on the delivery of this site or achievement of the build out rate in this five-year period? How are you mitigating against any risks?

Unless there is a significant change in the housing market as a result of the Covid-19 pandemic which results in a significant downturn in the economy this will not affect Persimmon's ability to deliver housing within the next 5 years. It is difficult to assess what impact may arise at this stage

g. Are there any other key risks to the delivery of this site not covered above and how will they be mitigated?

Only the final discussions in respect of the s106 where there is still some disagreement.

Signed on behalf of Persimmon Homes	Sulla
Name	Stuart McAdam
Position	Planning Manager
Date	28.09.21



Birmingham 0121 713 1530 birmingham@lichfields.uk

Edinburgh 0131 285 0670 edinburgh@lichfields.uk

Manchester 0161 837 6130 manchester@lichfields.uk Bristol
0117 403 1980
bristol@lichfields.uk

Leeds 0113 397 1397 leeds@lichfields.uk

Newcastle 0191 261 5685 newcastle@lichfields.uk Cardiff 029 2043 5880 cardiff@lichfields.uk

London 020 7837 4477 london@lichfields.uk

Thames Valley
0118 334 1920
thamesvalley@lichfields.uk

Mid-Suffolk District Council 5YH	LS
Calcualtion of Requirement	
Standard Method	513
Backlog	~
Buffer	5%
Five-Year Requirement	2,693
Supply	
Cat A (Commenced)	2,801
Cat A (Not Commenced)	1,326
Cat B	872
Windfall	140
Total Supply	5,139
Years Supply	9.54
Surplus / Deficit	2,446

Scenario Testing	
Scenario Test 1 Local Plan Figur	e
Proposed Local Plan Req	535
Backlog	0
Buffer	5%
Five-Year Requirement	2,809
Total Supply	5,139
Years Supply	9.15
Surplus / Deficit	2,330

Scenario Test 2 (10% Buffer)	
Standard Method	513
Backlog	^
Buffer	10%
Five-Year Requirement	2,822
Total Supply	5,139
Years Supply	9.11
Surplus / Deficit	2,318
Scenario Test 3 (20% Buffer)	3,53.
	513
Scenario Test 3 (20% Buffer)	
Scenario Test 3 (20% Buffer) Standard Method	513
Scenario Test 3 (20% Buffer) Standard Method Backlog	513
Scenario Test 3 (20% Buffer) Standard Method Backlog Buffer	513 20% 3,078
Scenario Test 3 (20% Buffer) Standard Method Backlog Buffer Five-Year Requirement	513

Scenario Test 4 (SS Lapse)						
5% SS Lapse (Supply)	5,088					
Years Supply	9.45					
Surplus/Shortfall	2,395					
10% SS Lapse (Supply)	5,038					
Years Supply	9.35					
Surplus/Shortfall	2,345					
20% SS Lapse (Supply)	4,937					
Years Supply	9.16					
Surplus/Shortfall	2,243					

Supply Breakdown						
Catagon, A Commonad						
Category A Commenced Year	2021/22	2022/23	2023/24	2024/25	2025/26	Total
Major: Full Planning permission	308	2022/23	182	124	60	895
Major: Reserved Matters	377	467	383	238	65	1,530
Major: Permitted Development	0	0	0	0	03	1,330
·	243	0	0	0	0	243
Non-Major: Full Planning permission	_	0	0			
Non-Major: Reserved Matters consent	104			0	0	104
Non-Major: Permitted Development	29	0	0	0	0	29
Total	1,061	688	565	362	125	2,801
	376					
Category A Not Commenced						<u> </u>
Year	2021/22	2022/23	2023/24	2024/25	2025/26	Total
Major: Full Planning permission	31	34		13	0	94
Major: Reserved Matters	95	198	178	74	51	596
Major: Permitted Development	0	0	0	0	0	0
Non-Major: Full Planning permission	0	331	0	0	0	331
Non-Major: Reserved Matters consent	0	57	0	0	0	57
Non-Major: Outline consent	0	0	170	0	0	170
Non-Major: Permitted Development	0	78	0	0	0	78
Total	126	698	364	87	51	1,326
Category B						
Year	2021/22	2022/23	2023/24	2024/25	2025/26	Total
Outline	0	7	230	368	267	872
S106	0	0	0	0	0	0
Total	0	7	230	368	267	872
Windfall Allowance						
Year						
Total	2021/22	2022/23	2023/24	2024/25	2025/26	Total
Total	2021/22	2022/23	2023/24 0	2024/25 70	2025/26 70	
Total Supply				-		Total 140



	_					- "												
Local Plan Allocation Ref / EC Ref	PP Reference	Development Status	Parish	Site Address	Date of Approval	Dwellings Approved	Net Outstanding Dwellings	Not Started	Commenced	2021/22	2022/23	2023/24	2024/25	2025/26	Total	Council's Assessment of Deliverability	Conclusion	Proforma Return?
anning permission																		
anning permission																The site is under construction and median build-rates		
				Former Masons Cement Wks,												have been applied. As development commenced on		
~	M /3310/14/FUL	FUL permission	Great Blakenham	Land btwn Gipping and Bramford Rd	17/06/2015	437	2	٥	2	2	2	0	0 0			the dwelling(s) before April 2021, it is reasonable to 2 assume completion in 2021/22.	Deliverable.	
		·		Land To The South Of Union												The site is under construction and median build-rates		
				Road Onehouse												have been applied. Proforma returned suggesting higher rates. Cautious approach applied.		
LA036	M /4455/16/FUL	FUL permission	Onehouse	IP14 3EH	17/08/2018	300	286	0	286	5	33	33 3	3 33	33	1		Deliverable.	Yes - M13
																The site is under construction and median build-rates		
																have been applied. We note the remaining completions figure for the council and developer differ		
				Needham Chalks Ltd,												(i.e. the lower figure). This aligns with the developers		
~	M /3153/14/FUL	FUL permission	Needham Market	Ipswich Rd Land at Chilton Leys, Bury Rd	14/12/2015	266	201	187	14	1	33	33 3	3 33	27	1	759 records to err on the side of caution.	Deliverable.	Yes - M12
~	M /2722/13/FUL	FUL permission	Stowmarket	(also in parishes of Haughley	17/04/2015	215	21	0	21	1 :	21	0	0 0			The site is under construction and median build-rates 21 and lead-in times (2) have been applied.	Deliverable.	
14000	DC /47 /02222 /FUII	FIIIii	Thurston	Land On The West Side Of Barton Road	05/07/2010	120	120	127			22	22 2	2 20		1	The site is under construction and median build-rates	Deliverable.	
LA090	DC/17/02232/FUL	FUL permission	Inurston	Former MSDC Offices &	05/07/2018	129	128	127		L .	33	33 3	3 25	1	1	28 have been applied. The site is under construction and median build-rates	Deliverable.	+
~	DC/18/05104/FUL	FUL permission	Needham Market	Associated Land 1	10/10/2019	94	94	75	19	9	25	32 3	2 5	(and lead-in times (2) have been applied.	Deliverable.	
~	M /1492/15/FUL	FUL permission	Combs	Land W of Farriers Rd, Edgecomb Park, Hybird App	06/07/2016	75	9	٥	9		9	0	0 0			The site is under construction and median build-rates and lead-in times (2) have been applied.	Deliverable.	
		·		Land at Meadow Lane												The site is under construction and median build-rates		
LA084	M /4942/16/FUL	FUL permission	Thurston	Thurston Land At Church Road And	08/01/2019	64	64	63	1	1	32	32	0 0	(64 have been applied. The site is under construction and median build-rates	Deliverable.	+
~	DC/19/01947/FUL	FUL permission	Stowupland	Gipping Road	21/02/2020	53	4	0	4	1	4	0	0 0) (4 and lead-in times (2) have been applied.	Deliverable.	
~	M /2112/16/FUL	FUL permission	Woolpit	Land on the East Side of Green Road,	28/09/2018	49	43	9	34	1	13	13 1	3 4			The site is under construction and median build-rates have been applied.	Deliverable.	
		TOE permission	Woodpic	Land South West Of				,			13	10 1				The site is under construction and median build-rates		
LS01. 72	DC/18/03114/FUL	FUL permission	Somersham	Main Road Site At Needham Market	22/04/2020	42	42	41	1	1	3	13 1	3 13	(and lead-in times (2) have been applied.	Deliverable.	
LA031	DC/18/04811/FUL	FUL permission	Needham Market	Middle School	10/12/2019	41	41	27	14	1	8	13 1	3 7	, (The site is under construction and median build-rates and lead-in times (2) have been applied.	Deliverable.	
~	M /1795/16/FUL	FUL permission	Stowmarket	Wade House (former Care Home)	01/11/2016	38	20	37	1	,	12	12 1	2			The site is under construction and median build-rates	Deliverable.	
	INI/1/93/10/FUL	FOL permission	Stowmarket	Land south east of	01/11/2016	30	30	3/			15	15 1	2 (1		have been applied. The site is under construction and median build-rates	Deliverable.	
~	M /4195/15/FUL	FUL permission	Palgrave	Lion Road	18/11/2016	21	2	0	- 7	2	2	0	0 0	(and lead-in times (2) have been applied.	Deliverable.	
~	M /1008/11/FUL	FUL permission	Badwell Ash	Land adj to Donard Back Lane	16/12/2016	17	7	5	2	2	7	0	0 0			The site is under construction and median build-rates 7 and lead-in times (2) have been applied.	Deliverable.	
																The site is under construction and median build-rates		
	M /2020/45 /5UU	FIIIii	Charrier	Land off Constitut Band West	04/03/2016	14	4.4		13		12					have been applied. Recent applications to discharge	Dalimanahla	
	M /2028/15/FUL	FUL permission	Stowmarket	Land off Creeting Road West Land east of Norton Road	04/03/2016	14	14	1	13	5	13	1	U C	1		The site is under construction and median build-rates	Deliverable.	+
~	M /4974/16/FUL	FUL permission	Tostock	(south of Fiddlers Creek, north	17/07/2017	14	14	6	8	3	13	1	0 0) (14 have been applied.	Deliverable.	
~	DC/17/04375/FUL	FUL permission	Laxfield	(south side of 13 Noyes	23/11/2017	12	1	0	1	1	1	0	0 0			The site is under construction and median build-rates 1 and lead-in times (2) have been applied.	Deliverable.	
	/2 . 2 . /			Land south of Bury Road	10/05/0015											The site is under construction and median build-rates		
	M /2480/16/FUL	FUL permission	Wortham	Wortham Land On West Side Of	12/05/2017	12	12	1	11	L	12	U	U C	(12 and lead-in times (2) have been applied. The site is under construction and median build-rates	Deliverable.	+
~	DC/19/04998/FUL	FUL permission	Laxfield	Bickers Hill Road	18/05/2020	11	6	5	1	1	2	4	0 0) (6 and lead-in times (2) have been applied.	Deliverable.	
~	M /2452/14/FUL	FUL permission	Onehouse	Land at Red Willows Ind' Estate, Finborough Rd	01/04/2016	11	9	ا	9		9	0	0 0			The site is under construction and median build-rates 9 and lead-in times (2) have been applied.	Deliverable.	
		·		Land At Church Road												The site is under construction and median build-rates		
~	M /0117/17/FUL	FUL permission	Stowupland	Stowupland Land Off	19/12/2017	10	10	6		1	10	0	0 0	(10 and lead-in times (2) have been applied. The site is under construction and median build-rates	Deliverable.	+
~	M /0928/17/FUL	FUL permission	Barham	Norwich Road	29/03/2018	10	10	9	1	1 :	10	0	0 0	(and lead-in times (2) have been applied.	Deliverable.	
ved Matters																		
				Land To The West Of												The site is under construction and median build-rates		
				Ixworth Road Thurston												and lead-in times (2) have been applied; these are more conservative than the developers proposed		
LA088	DC/18/03547/RES	RES permission	Thurston	Suffolk	18/06/2019	248	197	0	197	7	33	33 3	3 33	33	1	timeline.	Deliverable.	Yes - M16
~	DC/18/01679/RES	RES permission	Elmswell	Land adjacent to Wetherden Road	25/10/2019	240	117		117	7	22	22 2	2 10		1	The site is under construction and median build-rates	Deliverable.	
	DC/18/016/9/RES	KES permission	EIIIISWEII	Rodu	25/10/2018	240	117	0	117	<u> </u>	33	33 3	5 10		1	17 and lead-in times (2) have been applied. The site is under construction and median build-rates	Deliverable.	
																and lead-in times (2) have been applied. We note the		
																remaining completions figure for the council and developer differ (i.e. the lower figure). This aligns with		
																the developers records to err on the side of caution.		
				Former Grampian/Harris Factory												Discharge of conditions and S106a applications relating		
~	M /3918/15/RES	RES permission	Elmswell	St. Edmund Drive	02/06/2016	190	71	55	16	5	33	5	0 0		:	to outline discharged since approval (e.g. refs 20/01718, 20/05389).	Deliverable.	Yes - M8
																Phase 2a of Chilton Leys. (Outline - ref. 5007/16). The		
																site is overall 600 units. Previous proforma noted that there would only be one outlet operating from this		
																phase. Therefore assumed 33 dpa (i.e. the median for		
																sites 99 - 499 despite this being for smaller sized sites). Delivery expected to be in conjuction with Phase 2b (as		
																per previous proforma) which is assumed to delvier		
																from seperate outlet. Combined would lead to an		
				Land North Of Chilton Leys												output of 66 dpa max; which is below average for a site of this size (600 units) in Start to Finish: 68 dpa.		
				Chilton Leys	.													
~	DC/18/03111/RES	RES permission	Stowmarket	Stowmarket	02/11/2018	175	161	152	g	9	34	34 3	4 34	25	1	61	Deliverable.	

															The site is under construction and median build-rates		
															and lead-in times (2) have been applied. We note the remaining completions figure for the council and		
				Land to the south of											developer differ (i.e. the lower figure of 120). This		
				Norton Road											aligns with the developers records to err on the side of		
	DC/18/01376/RES	RES permission	Thurston	Thurston Land On The West Side Of	12/10/2018	175	141	0	141	33	33	33	21	0	120 caution.	Deliverable.	Yes - M14
	DC/18/01487/RES	RES permission	Great Blakenham	Stowmarket Road	27/06/2018	130	110	108	2	33	33	33	11	0	The site is under construction and median build-rates 110 and lead-in times (2) have been applied.	Deliverable.	
				Land adjacent to											The site is under construction and median build-rates		
	M /0156/17/RES	RES permission	Bramford	Bramford Playing Field, Land South Of	14/07/2017	130	38	22	16	33	5	0	0	0	38 and lead-in times (2) have been applied. The site is under construction and median build-rates	Deliverable.	
A094	DC/19/05196/RES	RES permission	Woolpit	Old Stowmarket Road	16/04/2020	115	115	114	1	12	33	33	33	4	and lead-in times (2) have been applied.	Deliverable.	
1052	DC /40 /02 405 /DEC	DEC	51	Land To The East Of Ashfield	00/07/2020	100	405	405			22	22	22		The site is under construction and median build-rates	Dell' contri	
A062	DC/19/02495/RES	RES permission	Elmswell	Road Land East Of King George's Field	09/07/2020	106	106	105	1	4	33	33	33	3	106 and lead-in times (2) have been applied. The site is under construction and median build-rates	Deliverable.	
A067	DC/19/05958/RES	RES permission	Haughley	Green Road	29/04/2020	98	98	97	1	7	32	32	27	0	98 and lead-in times (2) have been applied. Phase 1 Land on the North side of Norton Road (ref. M	Deliverable.	
				Land On The North Side Of											Phase 1 Land on the North side of Norton Road (ref. M /5070/16/OUT). The site is under construction and		
				Norton Road											median build-rates and lead-in times (2) have been		
	DC/19/01602/RES	RES permission	Thurston	Thurston	16/10/2019	87	77	76	1	24	32	21	0	0	77 applied.	Deliverable.	
100	DC/19/05317/RES	RES permission	Stowupland	Land To The West Of Thorney Green Road	28/05/2020	85	85	84	1	5	32	32	16	0	The site is under construction and median build-rates and lead-in times (2) have been applied.	Deliverable.	
			· ·	Land between Gipping Road					-						The site is under construction and median build-rates		
	DC/17/02755/RES	RES permission	Stowupland	and Church Road (Phase 1) Land To The West Of	07/11/2017	75	11	4	7	11	0	0	0	0	11 and lead-in times (2) have been applied. The site is under construction and median build-rates	Deliverable.	
104	DC/19/05627/RES	RES permission	Haughley	Fishponds Way	04/03/2020	65	65	64	1	12	32	21	0	0	and lead-in times (2) have been applied.	Deliverable.	
				Land To The East Of											The site is under construction and median build-rates		
	DC/18/04267/RES	RES permission	Elmswell	Borley Crescent Land West Of Wattisfield Road	26/06/2019	60	60	59	1	32	28	U	U	U	60 and lead-in times (2) have been applied. The site is under construction and median build-rates	Deliverable.	
A091	DC/19/04273/RES	RES permission	Walsham le Willows	s Walsham Le Willows	19/02/2020	60	60	46	14	13	32	15	0	0	and lead-in times (2) have been applied.	Deliverable.	
	DC/17/06092/RES	RES permission	Gislingham	Land On The South Side Of Thornham Road	01/06/2018	40	24	30	1	13	13	-			The site is under construction and median build-rates	Deliverable.	
	DC/11/00032/KES	nes permission	Gislingham	Land At Back Hills	01/06/2018	40	31	30	1	13	13	5	U	U	31 and lead-in times (2) have been applied. The site is under construction and median build-rates	Deliverable.	
A049	DC/19/05152/RES	RES permission	Botesdale	Botesdale	28/05/2020	40	40	39	1	2	13	13	12	0	40 and lead-in times (2) have been applied.	Deliverable.	
	DC/19/03729/RES	RES permission	Needham Market	Land Off Luff Meadow	23/10/2019	28	11		11	10	1	0	0	0	The site is under construction and median build-rates and lead-in times (2) have been applied.	Deliverable.	
		NEO PERMISSION	- Trecunant Warker	Land To The East Of						- 10					The site is under construction and median build-rates	Denverable.	
01. 70	DC/19/03840/RES	RES permission	Rattlesden	Rising Sun Hill	29/09/2020	22	22	21	1	0	10	12	0	0	and lead-in times (2) have been applied.	Deliverable.	
d Development Rights																	
	~	~	~	~	~ ~		~	~	~	~	~	~	~	~	0 ~	~	
Planning permission																	
	DC/19/02401/FUL	EIII normission	Raulham	Lower Barn Farm	12/07/2019	0	0			0					As development has commenced on the dwelling(s)	n/a	2/2
	DC/19/02401/FUL	FUL permission	Baylham	Lower Street Land Off Pear Tree Place Great	12/07/2019	9	9	8	1	9	U	U	U	U	9 before April 2021, it is reasonable to assume As development has commenced on the dwelling(s)	n/a	n/a
	DC/19/04912/FUL	FUL permission	Great Finborough	Finborough	08/07/2020	9	9	2	7	9	0	0	0	0	9 before April 2021, it is reasonable to assume	n/a	n/a
				Thurston Granary											As development has commenced on the dwelling(s) before April 2021, it is reasonable to assume		
				Station Hill											completion in 2021/22. Recent applications to		
	M /3181/13/FUL	FUL permission	Thurston	Thurston	I .					_	0	0	0	0			
		1 OF berinission			19/05/2015	9	9	1	8	9					9 discharge conditions.	n/a	n/a
	DC/17/02025/5UI	<u> </u>	Padwall Ach	Land at Broadway		9	9	1	8	9	0	0		0	As development has commenced on the dwelling(s)		,
	DC/17/03035/FUL	FUL permission	Badwell Ash		19/05/2015	6	2	0	2	2	0	0	0	0	ü	n/a n/a	n/a n/a
	DC/17/03035/FUL DC/19/02138/FUL	<u> </u>	Badwell Ash Rattlesden	Land at Broadway Back Lane Land Adjacent To 12 & 13 St Nicholas Close		6	2	0 0	2	2	0	0	0	0	As development has commenced on the dwelling(s) 2 before April 2021, it is reasonable to assume As development has commenced on the dwelling(s) 6 before April 2021, it is reasonable to assume		,
	DC/19/02138/FUL	FUL permission FUL permission	Rattlesden	Land at Broadway Back Lane Land Adjacent To 12 & 13 St Nicholas Close Land North Of	14/09/2017	6	9 2 6	0	2	2 6	0	0	0	0	As development has commenced on the dwelling(s) 2 before April 2021, it is reasonable to assume As development has commenced on the dwelling(s) 6 before April 2021, it is reasonable to assume As development has commenced on the dwelling(s)	n/a n/a	n/a n/a
		FUL permission		Land at Broadway Back Lane Land Adjacent To 12 & 13 St Nicholas Close	14/09/2017	6 6	9 2 6	0 0	8 2 6	6	0 0	0	0	0	As development has commenced on the dwelling(s) 2 before April 2021, it is reasonable to assume As development has commenced on the dwelling(s) 6 before April 2021, it is reasonable to assume	n/a	n/a
	DC/19/02138/FUL	FUL permission FUL permission	Rattlesden	Land at Broadway Back Lane Land Adjacent To 12 & 13 St Nicholas Close Land North Of Brettenham Road Breccles Rectory Road	14/09/2017	6 6 6	9 2 6 6	0 0 0	8 2 6 6	6 4	0 0 0	0 0 0	0 0 0	0 0 0	As development has commenced on the dwelling(s) 2 before April 2021, it is reasonable to assume As development has commenced on the dwelling(s) 6 before April 2021, it is reasonable to assume As development has commenced on the dwelling(s) 6 before April 2021, it is reasonable to assume As development has commenced on the dwelling(s) before April 2021, it is reasonable to assume	n/a n/a	n/a n/a
	DC/19/02138/FUL DC/19/02595/FUL DC/17/05926/FUL	FUL permission FUL permission FUL permission FUL permission	Rattlesden Buxhall	Land at Broadway Back Lane Land Adjacent To 12 & 13 St Nicholas Close Land North Of Brettenham Road Breccles Rectory Road Land On The South Side Of	14/09/2017 19/06/2019 10/09/2019 29/05/2018	6 6 6	9 2 6 4	0 0 0	8 2 6 6 4	9 2 6 6 4	0 0 0	0	0 0 0 0	0 0 0 0	As development has commenced on the dwelling(s) 2 before April 2021, it is reasonable to assume As development has commenced on the dwelling(s) 6 before April 2021, it is reasonable to assume As development has commenced on the dwelling(s) 6 before April 2021, it is reasonable to assume As development has commenced on the dwelling(s) 4 before April 2021, it is reasonable to assume As development has commenced on the dwelling(s) 4 before April 2021, it is reasonable to assume As development has commenced on the dwelling(s)	n/a n/a n/a	n/a n/a n/a n/a
	DC/19/02138/FUL DC/19/02595/FUL DC/17/05926/FUL DC/19/00549/FUL	FUL permission FUL permission FUL permission FUL permission FUL permission	Rattlesden Buxhall Mellis Norton	Land at Broadway Back Lane Land Adjacent To 12 & 13 St Nicholas Close Land North Of Brettenham Road Breccles Rectory Road Land On The South Side Of Halfboys Corner Farm	14/09/2017 19/06/2019 10/09/2019 29/05/2018 29/03/2019	6 6 6 6	9 2 6 4 5	0 0 0 0	6 6 4	6 6 4	0 0 0 0 0 0	0 0 0 0 0 0	0 0 0 0 0 0	0 0 0 0 0 0	As development has commenced on the dwelling(s) 2 before April 2021, it is reasonable to assume As development has commenced on the dwelling(s) 6 before April 2021, it is reasonable to assume As development has commenced on the dwelling(s) 6 before April 2021, it is reasonable to assume As development has commenced on the dwelling(s) 4 before April 2021, it is reasonable to assume As development has commenced on the dwelling(s) 5 before April 2021, it is reasonable to assume As development has commenced on the dwelling(s) 5 before April 2021, it is reasonable to assume As development has commenced on the dwelling(s)	n/a n/a n/a n/a n/a	n/a n/a n/a n/a n/a
	DC/19/02138/FUL DC/19/02595/FUL DC/17/05926/FUL	FUL permission FUL permission FUL permission FUL permission	Rattlesden Buxhall Mellis	Land at Broadway Back Lane Land Adjacent To 12 & 13 St Nicholas Close Land North Of Brettenham Road Breccles Rectory Road Land On The South Side Of Halfboys Corner Farm Green Street	14/09/2017 19/06/2019 10/09/2019 29/05/2018	6 6 6 6 5	9 2 6 4 5 5	0 0 0 0 4	8 2 6 6 4 1	9 2 6 6 4 5	0 0 0 0 0 0 0 0 0	0 0 0 0 0 0 0	0 0 0 0 0 0 0 0	0 0 0 0 0 0 0	As development has commenced on the dwelling(s) 2 before April 2021, it is reasonable to assume As development has commenced on the dwelling(s) 6 before April 2021, it is reasonable to assume As development has commenced on the dwelling(s) 6 before April 2021, it is reasonable to assume As development has commenced on the dwelling(s) 4 before April 2021, it is reasonable to assume As development has commenced on the dwelling(s) 5 before April 2021, it is reasonable to assume As development has commenced on the dwelling(s) 5 before April 2021, it is reasonable to assume As development has commenced on the dwelling(s) 5 before April 2021, it is reasonable to assume	n/a n/a n/a n/a	n/a n/a n/a n/a
	DC/19/02138/FUL DC/19/02595/FUL DC/17/05926/FUL DC/19/00549/FUL	FUL permission FUL permission FUL permission FUL permission FUL permission	Rattlesden Buxhall Mellis Norton	Land at Broadway Back Lane Land Adjacent To 12 & 13 St Nicholas Close Land North Of Brettenham Road Breccles Rectory Road Land On The South Side Of Halfboys Corner Farm	14/09/2017 19/06/2019 10/09/2019 29/05/2018 29/03/2019	6 6 6 5 5	9 2 6 6 4 5	0 0 0 0 4 2	8 2 6 6 4 1	9 2 6 6 4 5	0 0 0 0 0 0 0 0 0	0 0 0 0 0 0 0 0	0 0 0 0 0 0 0 0	0 0 0 0 0 0 0	As development has commenced on the dwelling(s) 2 before April 2021, it is reasonable to assume As development has commenced on the dwelling(s) 6 before April 2021, it is reasonable to assume As development has commenced on the dwelling(s) 6 before April 2021, it is reasonable to assume As development has commenced on the dwelling(s) 4 before April 2021, it is reasonable to assume As development has commenced on the dwelling(s) 5 before April 2021, it is reasonable to assume As development has commenced on the dwelling(s) 5 before April 2021, it is reasonable to assume As development has commenced on the dwelling(s)	n/a n/a n/a n/a n/a	n/a n/a n/a n/a n/a
	DC/19/02138/FUL DC/19/02595/FUL DC/17/05926/FUL DC/19/00549/FUL	FUL permission FUL permission FUL permission FUL permission FUL permission	Rattlesden Buxhall Mellis Norton	Land at Broadway Back Lane Land Adjacent To 12 & 13 St Nicholas Close Land North Of Brettenham Road Breccles Rectory Road Land On The South Side Of Halfboys Corner Farm Green Street The Granary Kiln Farm Kiln Lane	14/09/2017 19/06/2019 10/09/2019 29/05/2018 29/03/2019	9 6 6 6 5 5	9 2 6 6 4 5 5	1 0 0 0 0 4 2	8 2 6 6 4 1 3	9 2 6 6 4 5 5	0 0 0 0 0 0 0 0 0	0 0 0 0 0 0 0 0 0 0 0 0 0 0 0 0 0 0 0 0	0 0 0 0 0 0 0 0 0	0 0 0 0 0 0 0 0 0	As development has commenced on the dwelling(s) 2 before April 2021, it is reasonable to assume As development has commenced on the dwelling(s) 6 before April 2021, it is reasonable to assume As development has commenced on the dwelling(s) 6 before April 2021, it is reasonable to assume As development has commenced on the dwelling(s) 4 before April 2021, it is reasonable to assume As development has commenced on the dwelling(s) 5 before April 2021, it is reasonable to assume As development has commenced on the dwelling(s) 5 before April 2021, it is reasonable to assume As development has commenced on the dwelling(s) 5 before April 2021, it is reasonable to assume As development has commenced on the dwelling(s) before April 2021, it is reasonable to assume 1 completion in 2021/22.	n/a n/a n/a n/a n/a	n/a n/a n/a n/a n/a
	DC/19/02138/FUL DC/19/02595/FUL DC/17/05926/FUL DC/19/00549/FUL DC/19/03339/FUL M /4962/16/FUL	FUL permission	Rattlesden Buxhall Mellis Norton Hoxne Stowlangtoft	Land at Broadway Back Lane Land Adjacent To 12 & 13 St Nicholas Close Land North Of Brettenham Road Breccles Rectory Road Land On The South Side Of Halfboys Corner Farm Green Street The Granary Kiln Farm Kiln Lane Land adj Autumn Meadow	14/09/2017 19/06/2019 10/09/2019 29/05/2018 29/03/2019 08/11/2019 04/07/2017	9 6 6 6 5 5	9 2 6 6 4 5 5	1 0 0 0 0 4 2	8 2 6 6 4 1 3	9 2 6 6 4 5 5	0 0 0 0 0 0 0 0 0 0 0 0 0 0 0 0 0 0 0 0	0 0 0 0 0 0 0 0 0 0 0 0 0 0 0 0 0 0 0 0	0 0 0 0 0 0 0 0 0 0 0 0 0 0 0 0 0 0 0 0	0 0 0 0 0 0 0 0 0 0 0 0 0 0 0 0 0 0 0 0	As development has commenced on the dwelling(s) before April 2021, it is reasonable to assume As development has commenced on the dwelling(s) before April 2021, it is reasonable to assume As development has commenced on the dwelling(s) before April 2021, it is reasonable to assume As development has commenced on the dwelling(s) before April 2021, it is reasonable to assume As development has commenced on the dwelling(s) before April 2021, it is reasonable to assume As development has commenced on the dwelling(s) before April 2021, it is reasonable to assume As development has commenced on the dwelling(s) before April 2021, it is reasonable to assume As development has commenced on the dwelling(s) before April 2021, it is reasonable to assume 1 completion in 2021/22. As development has commenced on the dwelling(s)	n/a n/a n/a n/a n/a	n/a n/a n/a n/a n/a n/a n/a
	DC/19/02138/FUL DC/19/02595/FUL DC/17/05926/FUL DC/19/00549/FUL DC/19/03339/FUL	FUL permission FUL permission FUL permission FUL permission FUL permission FUL permission	Rattlesden Buxhall Mellis Norton Hoxne	Land at Broadway Back Lane Land Adjacent To 12 & 13 St Nicholas Close Land North Of Brettenham Road Breccles Rectory Road Land On The South Side Of Halfboys Corner Farm Green Street The Granary Kiln Lane Land adj Autumn Meadow Church Lane Primrose Hill Farm	14/09/2017 19/06/2019 10/09/2019 29/05/2018 29/03/2019 08/11/2019	9 6 6 6 5 5	9 2 6 6 4 5 5	1 0 0 0 0 4 2	8 2 6 6 4 1 3	9 2 6 6 4 5 5	0 0 0 0 0 0 0 0 0 0 0 0 0 0 0 0 0 0 0 0	0 0 0 0 0 0 0 0 0 0 0 0 0 0 0 0 0 0 0 0	0 0 0 0 0 0 0 0 0 0 0 0 0 0 0 0 0 0 0 0	0 0 0 0 0 0 0 0 0 0 0 0 0 0 0 0 0 0 0 0	As development has commenced on the dwelling(s) 2 before April 2021, it is reasonable to assume As development has commenced on the dwelling(s) 6 before April 2021, it is reasonable to assume As development has commenced on the dwelling(s) 6 before April 2021, it is reasonable to assume As development has commenced on the dwelling(s) 4 before April 2021, it is reasonable to assume As development has commenced on the dwelling(s) 5 before April 2021, it is reasonable to assume As development has commenced on the dwelling(s) 5 before April 2021, it is reasonable to assume As development has commenced on the dwelling(s) before April 2021, it is reasonable to assume 1 completion in 2021/22. As development has commenced on the dwelling(s) 1 before April 2021, it is reasonable to assume As development has commenced on the dwelling(s)	n/a n/a n/a n/a n/a	n/a
	DC/19/02138/FUL DC/19/02595/FUL DC/17/05926/FUL DC/19/00549/FUL DC/19/03339/FUL M /4962/16/FUL	FUL permission	Rattlesden Buxhall Mellis Norton Hoxne Stowlangtoft	Land at Broadway Back Lane Land Adjacent To 12 & 13 St Nicholas Close Land North Of Brettenham Road Breccles Rectory Road Land On The South Side Of Halfboys Corner Farm Green Street The Granary Kiln Farm Kiln Lane Land adj Autumn Meadow Church Lane Primrose Hill Farm (Threshing Barn)	14/09/2017 19/06/2019 10/09/2019 29/05/2018 29/03/2019 08/11/2019 04/07/2017	9 6 6 6 5 5 1 1	9 2 6 4 5 5	1 0 0 0 0 4 2 0	8 2 6 6 4 1 3 1	9 2 6 6 4 5 5 1 1	0 0 0 0 0 0 0 0 0 0 0 0 0 0 0 0 0 0 0 0	0 0 0 0 0 0 0 0 0 0 0 0 0 0 0 0 0 0 0 0	0 0 0 0 0 0 0 0 0 0 0 0 0 0 0 0 0 0 0 0	0 0 0 0 0 0 0 0 0 0 0 0 0 0 0 0 0 0 0 0	As development has commenced on the dwelling(s) 2 before April 2021, it is reasonable to assume As development has commenced on the dwelling(s) 6 before April 2021, it is reasonable to assume As development has commenced on the dwelling(s) 6 before April 2021, it is reasonable to assume As development has commenced on the dwelling(s) 4 before April 2021, it is reasonable to assume As development has commenced on the dwelling(s) 5 before April 2021, it is reasonable to assume As development has commenced on the dwelling(s) 5 before April 2021, it is reasonable to assume As development has commenced on the dwelling(s) before April 2021, it is reasonable to assume 1 completion in 2021/22. As development has commenced on the dwelling(s) before April 2021, it is reasonable to assume As development has commenced on the dwelling(s) before April 2021, it is reasonable to assume As development has commenced on the dwelling(s) before April 2021, it is reasonable to assume	n/a n/a n/a n/a n/a	n/a n/a n/a n/a n/a n/a n/a
	DC/19/02138/FUL DC/19/02595/FUL DC/17/05926/FUL DC/19/00549/FUL DC/19/03339/FUL M /4962/16/FUL M /0615/17/FUL M /0821/17/FUL	FUL permission	Rattlesden Buxhall Mellis Norton Hoxne Stowlangtoft Bedfield Hemingstone	Land at Broadway Back Lane Land Adjacent To 12 & 13 St Nicholas Close Land North Of Brettenham Road Breccles Rectory Road Land On The South Side Of Halfboys Corner Farm Green Street The Granary Kiln Lane Land adj Autumn Meadow Church Lane Primrose Hill Farm	14/09/2017 19/06/2019 10/09/2019 29/05/2018 29/03/2019 08/11/2019 04/07/2017 20/04/2017	9 6 6 6 5 5 1 1 1	9 2 6 4 5 5 1 1 1	1 0 0 0 0 4 2 0 0	8 2 6 6 4 1 3 1 1	9 2 6 6 4 5 5 5	0 0 0 0 0 0 0 0 0 0 0 0 0 0 0 0 0 0 0 0	0 0 0 0 0 0 0 0 0 0 0 0 0 0 0 0 0 0 0 0	0 0 0 0 0 0 0 0 0 0 0 0 0 0 0 0 0 0 0 0	0 0 0 0 0 0 0 0 0 0 0 0 0 0 0 0 0 0 0 0	As development has commenced on the dwelling(s) 2 before April 2021, it is reasonable to assume As development has commenced on the dwelling(s) 6 before April 2021, it is reasonable to assume As development has commenced on the dwelling(s) 6 before April 2021, it is reasonable to assume As development has commenced on the dwelling(s) 4 before April 2021, it is reasonable to assume As development has commenced on the dwelling(s) 5 before April 2021, it is reasonable to assume As development has commenced on the dwelling(s) 5 before April 2021, it is reasonable to assume As development has commenced on the dwelling(s) before April 2021, it is reasonable to assume 1 completion in 2021/22. As development has commenced on the dwelling(s) before April 2021, it is reasonable to assume As development has commenced on the dwelling(s) before April 2021, it is reasonable to assume As development has commenced on the dwelling(s) before April 2021, it is reasonable to assume As development has commenced on the dwelling(s)	n/a n/a n/a n/a n/a n/a n/a n/a n/a	n/a n/a n/a n/a n/a n/a n/a n/a n/a
	DC/19/02138/FUL DC/19/02595/FUL DC/17/05926/FUL DC/19/00549/FUL DC/19/03339/FUL M /4962/16/FUL M /0615/17/FUL M /0821/17/FUL DC/17/05440/FUL	FUL permission	Rattlesden Buxhall Mellis Norton Hoxne Stowlangtoft Bedfield Hemingstone Eye	Land at Broadway Back Lane Land Adjacent To 12 & 13 St Nicholas Close Land North Of Brettenham Road Breccles Rectory Road Land On The South Side Of Halfboys Corner Farm Green Street The Granary Kiln Farm Kiln Lane Land adj Autumn Meadow Church Lane Primrose Hill Farm (Threshing Barn) Land Between Broad Street And Dove Lane Land At Stanton Street	14/09/2017 19/06/2019 10/09/2019 29/05/2018 29/03/2019 08/11/2019 04/07/2017 20/04/2017 20/04/2017 16/04/2018	9 6 6 6 5 5 1 1 1 4	9 2 6 4 5 5 1 1 1	1 0 0 0 0 4 2 2 0 0	8 2 6 6 4 1 3 3	9 2 6 6 4 5 5 1 1 1	0 0 0 0 0 0 0 0 0 0 0 0 0 0 0 0 0 0 0 0	0 0 0 0 0 0	0 0 0 0 0 0 0 0 0 0 0 0 0 0 0 0 0 0 0 0	0 0 0 0 0 0 0 0 0 0 0 0 0 0 0 0 0 0 0 0	As development has commenced on the dwelling(s) before April 2021, it is reasonable to assume As development has commenced on the dwelling(s) before April 2021, it is reasonable to assume As development has commenced on the dwelling(s) before April 2021, it is reasonable to assume As development has commenced on the dwelling(s) before April 2021, it is reasonable to assume As development has commenced on the dwelling(s) before April 2021, it is reasonable to assume As development has commenced on the dwelling(s) before April 2021, it is reasonable to assume As development has commenced on the dwelling(s) before April 2021, it is reasonable to assume 1 completion in 2021/22. As development has commenced on the dwelling(s) before April 2021, it is reasonable to assume 1 completion in 2021/22. As development has commenced on the dwelling(s) before April 2021, it is reasonable to assume As development has commenced on the dwelling(s) before April 2021, it is reasonable to assume As development has commenced on the dwelling(s)	n/a	n/a
	DC/19/02138/FUL DC/19/02595/FUL DC/17/05926/FUL DC/19/00549/FUL DC/19/03339/FUL M /4962/16/FUL M /0615/17/FUL M /0821/17/FUL	FUL permission	Rattlesden Buxhall Mellis Norton Hoxne Stowlangtoft Bedfield Hemingstone	Land at Broadway Back Lane Land Adjacent To 12 & 13 St Nicholas Close Land North Of Brettenham Road Breccles Rectory Road Land On The South Side Of Halfboys Corner Farm Green Street The Granary Kiln Farm Kiln Lane Land adj Autumn Meadow Church Lane Primrose Hill Farm (Threshing Barn) Land Between Broad Street And Dove Lane Land At Stanton Street lxworth Road	14/09/2017 19/06/2019 10/09/2019 29/05/2018 29/03/2019 08/11/2019 04/07/2017 20/04/2017	9 6 6 6 5 5 1 1 1 4	9 2 6 4 5 5 1 1 1 4	1 0 0 0 0 4 2 2 0 0 0	8 2 6 6 4 1 1 3 1 1 1	9 2 6 6 4 5 5 5 1 1 1	0 0 0 0 0 0 0 0 0 0 0 0 0 0 0 0 0 0 0 0	0 0 0 0 0 0	0 0 0 0 0 0 0 0 0 0 0 0 0 0 0 0 0 0 0 0	0 0 0 0 0 0 0 0 0 0 0 0 0 0 0 0 0 0 0 0	As development has commenced on the dwelling(s) 2 before April 2021, it is reasonable to assume As development has commenced on the dwelling(s) 6 before April 2021, it is reasonable to assume As development has commenced on the dwelling(s) 6 before April 2021, it is reasonable to assume As development has commenced on the dwelling(s) 4 before April 2021, it is reasonable to assume As development has commenced on the dwelling(s) 5 before April 2021, it is reasonable to assume As development has commenced on the dwelling(s) 5 before April 2021, it is reasonable to assume As development has commenced on the dwelling(s) before April 2021, it is reasonable to assume 1 completion in 2021/22. As development has commenced on the dwelling(s) before April 2021, it is reasonable to assume As development has commenced on the dwelling(s) before April 2021, it is reasonable to assume As development has commenced on the dwelling(s) before April 2021, it is reasonable to assume As development has commenced on the dwelling(s) before April 2021, it is reasonable to assume As development has commenced on the dwelling(s) before April 2021, it is reasonable to assume As development has commenced on the dwelling(s) before April 2021, it is reasonable to assume As development has commenced on the dwelling(s)	n/a	n/a
	DC/19/02138/FUL DC/19/02595/FUL DC/17/05926/FUL DC/19/00549/FUL DC/19/03339/FUL M /4962/16/FUL M /0615/17/FUL M /0821/17/FUL DC/17/05440/FUL	FUL permission	Rattlesden Buxhall Mellis Norton Hoxne Stowlangtoft Bedfield Hemingstone Eye	Land at Broadway Back Lane Land Adjacent To 12 & 13 St Nicholas Close Land North Of Brettenham Road Breccles Rectory Road Land On The South Side Of Halfboys Corner Farm Green Street The Granary Kiln Farm Kiln Lane Land adj Autumn Meadow Church Lane Primrose Hill Farm (Threshing Barn) Land Between Broad Street And Dove Lane Land At Stanton Street	14/09/2017 19/06/2019 10/09/2019 29/05/2018 29/03/2019 08/11/2019 04/07/2017 20/04/2017 20/04/2017 16/04/2018	9 6 6 6 5 5 5 1 1 1 4 4	9 2 6 6 4 5 5 5 1 1 1 4 4 3	1 0 0 0 0 4 2 2 0 0 0 3	8 2 6 6 4 1 1 1 1 1 3	9 2 6 6 4 5 5 5 1 1 1 4 3	0 0 0 0 0 0 0 0 0 0 0 0 0 0 0 0 0 0 0 0	0 0 0 0 0 0 0	0 0 0 0 0 0 0 0 0 0 0 0 0 0 0 0 0 0 0 0	0 0 0 0 0 0 0 0 0 0 0 0 0 0 0 0 0 0 0 0	As development has commenced on the dwelling(s) before April 2021, it is reasonable to assume As development has commenced on the dwelling(s) before April 2021, it is reasonable to assume As development has commenced on the dwelling(s) before April 2021, it is reasonable to assume As development has commenced on the dwelling(s) before April 2021, it is reasonable to assume As development has commenced on the dwelling(s) before April 2021, it is reasonable to assume As development has commenced on the dwelling(s) before April 2021, it is reasonable to assume As development has commenced on the dwelling(s) before April 2021, it is reasonable to assume 1 completion in 2021/22. As development has commenced on the dwelling(s) before April 2021, it is reasonable to assume 1 completion in 2021/22. As development has commenced on the dwelling(s) before April 2021, it is reasonable to assume As development has commenced on the dwelling(s) before April 2021, it is reasonable to assume As development has commenced on the dwelling(s)	n/a	n/a
	DC/19/02138/FUL DC/19/02595/FUL DC/17/05926/FUL DC/19/00549/FUL DC/19/03339/FUL M /4962/16/FUL M /0615/17/FUL M /0821/17/FUL DC/17/05440/FUL DC/18/00684/FUL DC/19/00782/FUL	FUL permission	Rattlesden Buxhall Mellis Norton Hoxne Stowlangtoft Bedfield Hemingstone Eye Norton Beyton	Land at Broadway Back Lane Land Adjacent To 12 & 13 St Nicholas Close Land North Of Brettenham Road Breccles Rectory Road Land On The South Side Of Halfboys Corner Farm Green Street The Granary Kiln Farm Kiln Lane Land adj Autumn Meadow Church Lane Primrose Hill Farm (Threshing Barn) Land At Stanton Street Ixworth Road Land Adj Guerdon Cottage Drinkstone Road Poplar Farm	14/09/2017 19/06/2019 10/09/2019 29/05/2018 29/03/2019 08/11/2019 04/07/2017 20/04/2017 20/04/2017 16/04/2018 17/04/2018 08/04/2019	9 6 6 6 5 5 1 1 1 4 4	9 2 6 6 4 5 5 5 1 1 1 4 4	1 0 0 0 0 4 2 2 0 0 0 0	8 2 6 6 4 1 1 1 1 1 1	9 2 6 6 4 5 5 5 1 1 1 4 3	0 0 0 0 0 0 0 0 0 0 0 0 0 0 0 0 0 0 0 0	0 0 0 0 0 0 0 0	0 0 0 0 0 0 0 0 0 0 0 0 0 0 0 0 0 0 0 0	0 0 0 0 0 0 0 0 0 0 0 0 0 0 0 0 0 0 0 0	As development has commenced on the dwelling(s) before April 2021, it is reasonable to assume As development has commenced on the dwelling(s) before April 2021, it is reasonable to assume As development has commenced on the dwelling(s) before April 2021, it is reasonable to assume As development has commenced on the dwelling(s) before April 2021, it is reasonable to assume As development has commenced on the dwelling(s) before April 2021, it is reasonable to assume As development has commenced on the dwelling(s) before April 2021, it is reasonable to assume As development has commenced on the dwelling(s) before April 2021, it is reasonable to assume 1 completion in 2021/22. As development has commenced on the dwelling(s) before April 2021, it is reasonable to assume As development has commenced on the dwelling(s) before April 2021, it is reasonable to assume As development has commenced on the dwelling(s) before April 2021, it is reasonable to assume As development has commenced on the dwelling(s) before April 2021, it is reasonable to assume As development has commenced on the dwelling(s) before April 2021, it is reasonable to assume As development has commenced on the dwelling(s) before April 2021, it is reasonable to assume As development has commenced on the dwelling(s) before April 2021, it is reasonable to assume As development has commenced on the dwelling(s)	n/a	n/a
	DC/19/02138/FUL DC/19/02595/FUL DC/17/05926/FUL DC/19/00549/FUL DC/19/03339/FUL M /4962/16/FUL M /0615/17/FUL M /0821/17/FUL DC/17/05440/FUL DC/18/00684/FUL	FUL permission	Rattlesden Buxhall Mellis Norton Hoxne Stowlangtoft Bedfield Hemingstone Eye Norton	Land at Broadway Back Lane Land Adjacent To 12 & 13 St Nicholas Close Land North Of Brettenham Road Breccles Rectory Road Land On The South Side Of Halfboys Corner Farm Green Street The Granary Kiln Farm Kiln Lane Land adj Autumn Meadow Church Lane Primrose Hill Farm (Threshing Barn) Land Between Broad Street And Dove Lane Land Adj Guerdon Cottage Drinkstone Road Poplar Farm All Saints Road	14/09/2017 19/06/2019 10/09/2019 29/05/2018 29/03/2019 08/11/2019 04/07/2017 20/04/2017 20/04/2017 16/04/2018	9 6 6 6 5 5 1 1 1 4 4	9 2 6 6 4 5 5 5 1 1 1 4 3 3	1 0 0 0 0 0 4 2 0 0 0 0 3	8 2 6 6 4 1 1 1 1 1 1 2	9 2 6 6 4 5 5 5 1 1 1 4 3	0 0 0 0 0 0 0 0	0 0 0 0 0 0 0 0 0	0 0 0 0 0 0 0 0 0 0 0 0 0 0 0 0 0 0 0 0	0 0 0 0 0 0 0 0 0 0 0 0 0 0 0 0 0 0 0 0	As development has commenced on the dwelling(s) 2 before April 2021, it is reasonable to assume As development has commenced on the dwelling(s) 6 before April 2021, it is reasonable to assume As development has commenced on the dwelling(s) 6 before April 2021, it is reasonable to assume As development has commenced on the dwelling(s) 4 before April 2021, it is reasonable to assume As development has commenced on the dwelling(s) 5 before April 2021, it is reasonable to assume As development has commenced on the dwelling(s) 5 before April 2021, it is reasonable to assume As development has commenced on the dwelling(s) before April 2021, it is reasonable to assume 1 completion in 2021/22. As development has commenced on the dwelling(s) before April 2021, it is reasonable to assume As development has commenced on the dwelling(s) 1 before April 2021, it is reasonable to assume As development has commenced on the dwelling(s) 5 before April 2021, it is reasonable to assume As development has commenced on the dwelling(s) 5 before April 2021, it is reasonable to assume As development has commenced on the dwelling(s) 5 before April 2021, it is reasonable to assume As development has commenced on the dwelling(s) 5 before April 2021, it is reasonable to assume As development has commenced on the dwelling(s) 5 before April 2021, it is reasonable to assume As development has commenced on the dwelling(s) 5 before April 2021, it is reasonable to assume As development has commenced on the dwelling(s)	n/a	n/a
	DC/19/02138/FUL DC/19/02595/FUL DC/17/05926/FUL DC/19/00549/FUL DC/19/03339/FUL M /4962/16/FUL M /0615/17/FUL M /0821/17/FUL DC/17/05440/FUL DC/18/00684/FUL DC/19/00782/FUL	FUL permission	Rattlesden Buxhall Mellis Norton Hoxne Stowlangtoft Bedfield Hemingstone Eye Norton Beyton	Land at Broadway Back Lane Land Adjacent To 12 & 13 St Nicholas Close Land North Of Brettenham Road Breccles Rectory Road Land On The South Side Of Halfboys Corner Farm Green Street The Granary Kiln Farm Kiln Lane Land adj Autumn Meadow Church Lane Primrose Hill Farm (Threshing Barn) Land Between Broad Street And Dove Lane Land Adj Guerdon Cottage Drinkstone Road Poplar Farm All Saints Road Rookery Farm Barns Worlingworth Road	14/09/2017 19/06/2019 10/09/2019 29/05/2018 29/03/2019 08/11/2019 04/07/2017 20/04/2017 20/04/2017 16/04/2018 17/04/2018 08/04/2019	9 6 6 6 5 5 1 1 1 4 4 4	9 2 6 6 4 5 5 5 1 1 1 4 3 3 1 4	1 0 0 0 0 0 4 2 0 0 0 0 0 0 0	8 2 6 6 4 1 1 1 1 1 2	9 2 6 6 4 5 5 5 1 1 1 4 3 1	0 0 0 0 0 0 0 0 0	0 0 0 0 0 0 0 0 0	0 0 0 0 0 0 0 0 0 0 0 0 0 0 0 0 0 0 0 0	0 0 0 0 0 0 0 0 0 0 0 0 0 0 0 0 0 0 0 0	As development has commenced on the dwelling(s) before April 2021, it is reasonable to assume As development has commenced on the dwelling(s) before April 2021, it is reasonable to assume As development has commenced on the dwelling(s) before April 2021, it is reasonable to assume As development has commenced on the dwelling(s) before April 2021, it is reasonable to assume As development has commenced on the dwelling(s) before April 2021, it is reasonable to assume As development has commenced on the dwelling(s) before April 2021, it is reasonable to assume As development has commenced on the dwelling(s) before April 2021, it is reasonable to assume As development has commenced on the dwelling(s) before April 2021, it is reasonable to assume completion in 2021/22. As development has commenced on the dwelling(s) before April 2021, it is reasonable to assume As development has commenced on the dwelling(s) before April 2021, it is reasonable to assume As development has commenced on the dwelling(s) before April 2021, it is reasonable to assume As development has commenced on the dwelling(s) before April 2021, it is reasonable to assume As development has commenced on the dwelling(s) before April 2021, it is reasonable to assume As development has commenced on the dwelling(s) before April 2021, it is reasonable to assume As development has commenced on the dwelling(s) before April 2021, it is reasonable to assume As development has commenced on the dwelling(s) before April 2021, it is reasonable to assume As development has commenced on the dwelling(s)	n/a	n/a
	DC/19/02138/FUL DC/19/02595/FUL DC/17/05926/FUL DC/19/00549/FUL DC/19/03339/FUL M /4962/16/FUL M /0615/17/FUL M /0821/17/FUL DC/17/05440/FUL DC/18/00684/FUL DC/19/00782/FUL DC/20/01232/FUL DC/20/03820/FUL	FUL permission	Rattlesden Buxhall Mellis Norton Hoxne Stowlangtoft Bedfield Hemingstone Eye Norton Beyton Creeting St Mary Wilby	Land at Broadway Back Lane Land Adjacent To 12 & 13 St Nicholas Close Land North Of Brettenham Road Breccles Rectory Road Land On The South Side Of Halfboys Corner Farm Green Street The Granary Kiln Farm Kiln Lane Land adj Autumn Meadow Church Lane Primrose Hill Farm (Threshing Barn) Land Between Broad Street And Dove Lane Land At Stanton Street lxworth Road Poplar Farm All Saints Road Rookery Farm Barns Worlingworth Road Lodge Farm	14/09/2017 19/06/2019 10/09/2019 29/05/2018 29/03/2019 08/11/2019 04/07/2017 20/04/2017 20/04/2017 16/04/2018 17/04/2018 08/04/2019 09/07/2020 10/11/2020	9 6 6 6 5 5 5 1 1 1 4 4 4	9 2 6 6 4 5 5 5 1 1 1 4 3 3 1 4	1 0 0 0 0 0 4 2 0 0 0 0 3 0 0	8 2 6 6 4 1 1 3 1 1 1 2	9 2 6 6 4 5 5 5 1 1 1 4 4 4 4	0 0 0 0 0 0 0 0 0	0 0 0 0 0 0 0 0 0 0	0 0 0 0 0 0 0 0 0 0 0 0 0 0 0 0 0 0 0 0		As development has commenced on the dwelling(s) before April 2021, it is reasonable to assume As development has commenced on the dwelling(s) before April 2021, it is reasonable to assume As development has commenced on the dwelling(s) before April 2021, it is reasonable to assume As development has commenced on the dwelling(s) before April 2021, it is reasonable to assume As development has commenced on the dwelling(s) before April 2021, it is reasonable to assume As development has commenced on the dwelling(s) before April 2021, it is reasonable to assume As development has commenced on the dwelling(s) before April 2021, it is reasonable to assume 1 completion in 2021/22. As development has commenced on the dwelling(s) before April 2021, it is reasonable to assume 1 completion in 2021/22. As development has commenced on the dwelling(s) before April 2021, it is reasonable to assume As development has commenced on the dwelling(s) before April 2021, it is reasonable to assume As development has commenced on the dwelling(s) before April 2021, it is reasonable to assume As development has commenced on the dwelling(s) before April 2021, it is reasonable to assume As development has commenced on the dwelling(s) before April 2021, it is reasonable to assume As development has commenced on the dwelling(s) before April 2021, it is reasonable to assume As development has commenced on the dwelling(s) before April 2021, it is reasonable to assume As development has commenced on the dwelling(s)	n/a	n/a
	DC/19/02138/FUL DC/19/02595/FUL DC/17/05926/FUL DC/19/00549/FUL DC/19/03339/FUL M /4962/16/FUL M /0615/17/FUL M /0821/17/FUL DC/17/05440/FUL DC/18/00684/FUL DC/19/00782/FUL DC/20/01232/FUL	FUL permission	Rattlesden Buxhall Mellis Norton Hoxne Stowlangtoft Bedfield Hemingstone Eye Norton Beyton Creeting St Mary	Land at Broadway Back Lane Land Adjacent To 12 & 13 St Nicholas Close Land North Of Brettenham Road Breccles Rectory Road Land On The South Side Of Halfboys Corner Farm Green Street The Granary Kiln Farm Kiln Lane Land adj Autumn Meadow Church Lane Primrose Hill Farm (Threshing Barn) Land Between Broad Street And Dove Lane Land Adj Guerdon Cottage Drinkstone Road Poplar Farm All Saints Road Rookery Farm Barns Worlingworth Road	14/09/2017 19/06/2019 10/09/2019 29/05/2018 29/03/2019 08/11/2019 04/07/2017 20/04/2017 20/04/2018 17/04/2018 08/04/2019 09/07/2020	9 6 6 6 5 5 5 1 1 1 4 4 4 4	9 2 6 4 5 5 5 1 1 1 4 3 3 1 4 4	1 0 0 0 0 0 4 2 0 0 0 0 3 0 0 0	8 2 6 6 4 1 1 3 1 1 1 2 1	9 2 6 6 4 5 5 5 1 1 1 4 4 4 4	0 0 0 0 0 0 0 0 0 0	0 0 0 0 0 0 0 0 0 0	0 0 0 0 0 0 0 0 0		As development has commenced on the dwelling(s) before April 2021, it is reasonable to assume As development has commenced on the dwelling(s) before April 2021, it is reasonable to assume As development has commenced on the dwelling(s) before April 2021, it is reasonable to assume As development has commenced on the dwelling(s) before April 2021, it is reasonable to assume As development has commenced on the dwelling(s) before April 2021, it is reasonable to assume As development has commenced on the dwelling(s) before April 2021, it is reasonable to assume As development has commenced on the dwelling(s) before April 2021, it is reasonable to assume As development has commenced on the dwelling(s) before April 2021, it is reasonable to assume completion in 2021/22. As development has commenced on the dwelling(s) before April 2021, it is reasonable to assume As development has commenced on the dwelling(s) before April 2021, it is reasonable to assume As development has commenced on the dwelling(s) before April 2021, it is reasonable to assume As development has commenced on the dwelling(s) before April 2021, it is reasonable to assume As development has commenced on the dwelling(s) before April 2021, it is reasonable to assume As development has commenced on the dwelling(s) before April 2021, it is reasonable to assume As development has commenced on the dwelling(s) before April 2021, it is reasonable to assume As development has commenced on the dwelling(s) before April 2021, it is reasonable to assume As development has commenced on the dwelling(s)	n/a	n/a
	DC/19/02138/FUL DC/19/02595/FUL DC/17/05926/FUL DC/19/00549/FUL DC/19/03339/FUL M /4962/16/FUL M /0615/17/FUL M /0821/17/FUL DC/17/05440/FUL DC/18/00684/FUL DC/19/00782/FUL DC/20/01232/FUL DC/20/03820/FUL	FUL permission	Rattlesden Buxhall Mellis Norton Hoxne Stowlangtoft Bedfield Hemingstone Eye Norton Beyton Creeting St Mary Wilby	Land at Broadway Back Lane Land Adjacent To 12 & 13 St Nicholas Close Land North Of Brettenham Road Breccles Rectory Road Land On The South Side Of Halfboys Corner Farm Green Street The Granary Kiln Farm Kiln Lane Land adj Autumn Meadow Church Lane Primrose Hill Farm (Threshing Barn) Land Between Broad Street And Dove Lane Land Adj Guerdon Cottage Drinkstone Road Poplar Farm All Saints Road Rookery Farm Barns Worlingworth Road Lodge Farm Back Street The Limes Diss Road	14/09/2017 19/06/2019 10/09/2019 29/05/2018 29/03/2019 08/11/2019 04/07/2017 20/04/2017 20/04/2017 16/04/2018 17/04/2018 08/04/2019 09/07/2020 10/11/2020	9 6 6 6 5 5 5 1 1 1 4 4 4 4 4	9 2 6 6 4 5 5 5 1 1 1 4 3 3 1 4 4 2	1 0 0 0 0 4 2 0 0 0 0 3 0 0 0 0 2 3 0 0	8 2 6 6 4 1 1 3 1 1 2 1 2	9 2 6 6 4 5 5 5 1 1 1 4 4 4 4 2	0 0 0 0 0 0 0 0 0 0 0	0 0 0 0 0 0 0 0 0 0 0			As development has commenced on the dwelling(s) before April 2021, it is reasonable to assume As development has commenced on the dwelling(s) before April 2021, it is reasonable to assume As development has commenced on the dwelling(s) before April 2021, it is reasonable to assume As development has commenced on the dwelling(s) before April 2021, it is reasonable to assume As development has commenced on the dwelling(s) before April 2021, it is reasonable to assume As development has commenced on the dwelling(s) before April 2021, it is reasonable to assume As development has commenced on the dwelling(s) before April 2021, it is reasonable to assume As development has commenced on the dwelling(s) before April 2021, it is reasonable to assume completion in 2021/22. As development has commenced on the dwelling(s) before April 2021, it is reasonable to assume As development has commenced on the dwelling(s) before April 2021, it is reasonable to assume As development has commenced on the dwelling(s) before April 2021, it is reasonable to assume As development has commenced on the dwelling(s) before April 2021, it is reasonable to assume As development has commenced on the dwelling(s) before April 2021, it is reasonable to assume As development has commenced on the dwelling(s) before April 2021, it is reasonable to assume As development has commenced on the dwelling(s) before April 2021, it is reasonable to assume As development has commenced on the dwelling(s) before April 2021, it is reasonable to assume As development has commenced on the dwelling(s) before April 2021, it is reasonable to assume As development has commenced on the dwelling(s) before April 2021, it is reasonable to assume As development has commenced on the dwelling(s) before April 2021, it is reasonable to assume As development has commenced on the dwelling(s)	n/a	n/a
	DC/19/02138/FUL DC/19/02595/FUL DC/17/05926/FUL DC/19/00549/FUL DC/19/03339/FUL M /4962/16/FUL M /0615/17/FUL M /0821/17/FUL DC/17/05440/FUL DC/18/00684/FUL DC/19/00782/FUL DC/20/01232/FUL DC/20/03820/FUL DC/17/05075/FUL DC/17/05076/FUL	FUL permission FUL permission	Rattlesden Buxhall Mellis Norton Hoxne Stowlangtoft Bedfield Hemingstone Eye Norton Beyton Creeting St Mary Wilby Gislingham Botesdale	Land at Broadway Back Lane Land Adjacent To 12 & 13 St Nicholas Close Land North Of Brettenham Road Breccles Rectory Road Land On The South Side Of Halfboys Corner Farm Green Street The Granary Kiln Farm Kiln Lane Land adj Autumn Meadow Church Lane Primrose Hill Farm (Threshing Barn) Land Between Broad Street And Dove Lane Land Adj Guerdon Cottage Drinkstone Road Poplar Farm All Saints Road Rookery Farm Barns Worlingworth Road Lodge Farm Back Street The Limes Diss Road St Johns House	14/09/2017 19/06/2019 10/09/2019 29/05/2018 29/03/2019 08/11/2019 04/07/2017 20/04/2017 20/04/2017 16/04/2018 17/04/2018 08/04/2019 09/07/2020 10/11/2020 01/12/2017 11/01/2018	9 6 6 6 5 5 5 1 1 1 4 4 4 4 4	9 2 6 6 4 5 5 5 1 1 1 4 3 3 1 4 4 2 2	1 0 0 0 0 4 2 0 0 0 0 0 0 0 0 0 0 0 0 0 0	8 2 6 6 4 1 1 1 1 1 2 1 2	9 2 6 6 4 5 5 5 1 1 1 4 4 4 4 2	0 0 0 0 0 0 0 0 0 0 0	0 0 0 0 0 0 0 0 0 0 0			As development has commenced on the dwelling(s) before April 2021, it is reasonable to assume As development has commenced on the dwelling(s) before April 2021, it is reasonable to assume As development has commenced on the dwelling(s) before April 2021, it is reasonable to assume As development has commenced on the dwelling(s) before April 2021, it is reasonable to assume As development has commenced on the dwelling(s) before April 2021, it is reasonable to assume As development has commenced on the dwelling(s) before April 2021, it is reasonable to assume As development has commenced on the dwelling(s) before April 2021, it is reasonable to assume As development has commenced on the dwelling(s) before April 2021, it is reasonable to assume 1 completion in 2021/22. As development has commenced on the dwelling(s) before April 2021, it is reasonable to assume As development has commenced on the dwelling(s) before April 2021, it is reasonable to assume As development has commenced on the dwelling(s) before April 2021, it is reasonable to assume As development has commenced on the dwelling(s) before April 2021, it is reasonable to assume As development has commenced on the dwelling(s) before April 2021, it is reasonable to assume As development has commenced on the dwelling(s) before April 2021, it is reasonable to assume As development has commenced on the dwelling(s) before April 2021, it is reasonable to assume As development has commenced on the dwelling(s) before April 2021, it is reasonable to assume As development has commenced on the dwelling(s) before April 2021, it is reasonable to assume As development has commenced on the dwelling(s) before April 2021, it is reasonable to assume As development has commenced on the dwelling(s)	n/a	n/a
	DC/19/02138/FUL DC/19/02595/FUL DC/17/05926/FUL DC/19/00549/FUL DC/19/03339/FUL M /4962/16/FUL M /0615/17/FUL M /0821/17/FUL DC/17/05440/FUL DC/18/00684/FUL DC/19/00782/FUL DC/20/01232/FUL DC/20/03820/FUL DC/17/05075/FUL	FUL permission	Rattlesden Buxhall Mellis Norton Hoxne Stowlangtoft Bedfield Hemingstone Eye Norton Beyton Creeting St Mary Wilby Gislingham	Land at Broadway Back Lane Land Adjacent To 12 & 13 St Nicholas Close Land North Of Brettenham Road Breccles Rectory Road Land On The South Side Of Halfboys Corner Farm Green Street The Granary Kiln Farm Kiln Lane Land adj Autumn Meadow Church Lane Primrose Hill Farm (Threshing Barn) Land Between Broad Street And Dove Lane Land Adj Guerdon Cottage Drinkstone Road Poplar Farm All Saints Road Rookery Farm Barns Worlingworth Road Lodge Farm Back Street The Limes Diss Road	14/09/2017 19/06/2019 10/09/2019 29/05/2018 29/03/2019 08/11/2019 04/07/2017 20/04/2017 20/04/2017 16/04/2018 17/04/2018 08/04/2019 09/07/2020 10/11/2020 01/12/2017	9 6 6 6 5 5 1 1 1 4 4 4 4 4 3 3	9 2 6 6 4 5 5 5 1 1 1 4 4 2 1 1 1 1	1 0 0 0 0 4 2 0 0 0 0 0 0 0 0 0 0 0 0 0 0	8 2 6 6 4 1 1 1 1 1 2 1 2	9 2 6 6 4 5 5 5 1 1 1 4 4 4 2 1	0 0 0 0 0 0 0 0 0 0 0 0	0 0 0 0 0 0 0 0 0 0 0 0			As development has commenced on the dwelling(s) before April 2021, it is reasonable to assume As development has commenced on the dwelling(s) before April 2021, it is reasonable to assume As development has commenced on the dwelling(s) before April 2021, it is reasonable to assume As development has commenced on the dwelling(s) before April 2021, it is reasonable to assume As development has commenced on the dwelling(s) before April 2021, it is reasonable to assume As development has commenced on the dwelling(s) before April 2021, it is reasonable to assume As development has commenced on the dwelling(s) before April 2021, it is reasonable to assume As development has commenced on the dwelling(s) before April 2021, it is reasonable to assume completion in 2021/22. As development has commenced on the dwelling(s) before April 2021, it is reasonable to assume As development has commenced on the dwelling(s) before April 2021, it is reasonable to assume As development has commenced on the dwelling(s) before April 2021, it is reasonable to assume As development has commenced on the dwelling(s) before April 2021, it is reasonable to assume As development has commenced on the dwelling(s) before April 2021, it is reasonable to assume As development has commenced on the dwelling(s) before April 2021, it is reasonable to assume As development has commenced on the dwelling(s) before April 2021, it is reasonable to assume As development has commenced on the dwelling(s) before April 2021, it is reasonable to assume As development has commenced on the dwelling(s) before April 2021, it is reasonable to assume As development has commenced on the dwelling(s) before April 2021, it is reasonable to assume As development has commenced on the dwelling(s) before April 2021, it is reasonable to assume As development has commenced on the dwelling(s)	n/a	n/a
	DC/19/02138/FUL DC/19/02595/FUL DC/17/05926/FUL DC/19/00549/FUL DC/19/03339/FUL M /4962/16/FUL M /0615/17/FUL M /0821/17/FUL DC/17/05440/FUL DC/18/00684/FUL DC/19/00782/FUL DC/20/01232/FUL DC/20/03820/FUL DC/17/05075/FUL DC/17/05076/FUL	FUL permission FUL permission	Rattlesden Buxhall Mellis Norton Hoxne Stowlangtoft Bedfield Hemingstone Eye Norton Beyton Creeting St Mary Wilby Gislingham Botesdale	Land at Broadway Back Lane Land Adjacent To 12 & 13 St Nicholas Close Land North Of Brettenham Road Breccles Rectory Road Land On The South Side Of Halfboys Corner Farm Green Street The Granary Kiln Farm Kiln Lane Land adj Autumn Meadow Church Lane Primrose Hill Farm (Threshing Barn) Land Between Broad Street And Dove Lane Land Adj Guerdon Cottage Drinkstone Road Poplar Farm All Saints Road Rookery Farm Barns Worlingworth Road Lodge Farm Back Street The Limes Diss Road St Johns House Church Road	14/09/2017 19/06/2019 10/09/2019 29/05/2018 29/03/2019 08/11/2019 04/07/2017 20/04/2017 20/04/2017 16/04/2018 17/04/2018 08/04/2019 09/07/2020 10/11/2020 01/12/2017 11/01/2018	9 6 6 6 5 5 1 1 1 4 4 4 4 3 3 3	9 2 6 6 4 5 5 5 1 1 1 4 4 2 1 1 1 1 1	1 0 0 0 0 4 2 0 0 0 0 0 0 0 2 3 3 0 0 0	8 2 6 6 4 1 1 1 1 1 2 1 2 1	9 2 6 6 4 5 5 5 1 1 1 4 4 4 2 1 1	0 0 0 0 0 0 0 0 0 0 0 0 0				As development has commenced on the dwelling(s) 2 before April 2021, it is reasonable to assume As development has commenced on the dwelling(s) 6 before April 2021, it is reasonable to assume As development has commenced on the dwelling(s) 6 before April 2021, it is reasonable to assume As development has commenced on the dwelling(s) 4 before April 2021, it is reasonable to assume As development has commenced on the dwelling(s) 5 before April 2021, it is reasonable to assume As development has commenced on the dwelling(s) 5 before April 2021, it is reasonable to assume As development has commenced on the dwelling(s) before April 2021, it is reasonable to assume 1 completion in 2021/22. As development has commenced on the dwelling(s) before April 2021, it is reasonable to assume As development has commenced on the dwelling(s) 1 before April 2021, it is reasonable to assume As development has commenced on the dwelling(s) 5 before April 2021, it is reasonable to assume As development has commenced on the dwelling(s) 5 before April 2021, it is reasonable to assume As development has commenced on the dwelling(s) 5 before April 2021, it is reasonable to assume As development has commenced on the dwelling(s) 5 before April 2021, it is reasonable to assume As development has commenced on the dwelling(s) 5 before April 2021, it is reasonable to assume As development has commenced on the dwelling(s) 5 before April 2021, it is reasonable to assume As development has commenced on the dwelling(s) 5 before April 2021, it is reasonable to assume As development has commenced on the dwelling(s) 5 before April 2021, it is reasonable to assume As development has commenced on the dwelling(s) 5 before April 2021, it is reasonable to assume As development has commenced on the dwelling(s) 5 before April 2021, it is reasonable to assume As development has commenced on the dwelling(s) 5 before April 2021, it is reasonable to assume	n/a	n/a

				lead to the Newb Of	T T								As development has someoned as the divalling/s)		
~	DC/18/03996/FUL	FUL permission	Norton	Land To The North Of Ashfield Road	01/02/2019	3	2	1 3	0	0	0	o	As development has commenced on the dwelling(s) 3 before April 2021, it is reasonable to assume	n/a	n/a
~	DC/18/04782/FUL	FUL permission	Creeting St Mary	The Bungalow Flordon Road	24/12/2018	4	2	0 3	0	0		0	As development has commenced on the dwelling(s) 3 before April 2021, it is reasonable to assume	n/a	n/a
	DC/18/04/82/FUL	POL permission	Creeting 3t Iviary	Land South East Of	24/12/2016	4	3	0 3	-	- 0	1	U	As development has commenced on the dwelling(s)	lija	- II/a
~	DC/19/00075/FUL	FUL permission	Creeting St Mary	All Saints Road Trie Cassyn	07/03/2019	3 1	0	1 1	0	0	0	0	1 before April 2021, it is reasonable to assume As development has commenced on the dwelling(s)	n/a	n/a
~	DC/19/03104/FUL	FUL permission	Fressingfield	Heath Road	10/10/2019	3	2	1 3	0	0	0	0	3 before April 2021, it is reasonable to assume	n/a	n/a
~	DC/19/03680/FUL	FUL permission	Thorndon	land north west of Rose Cottage,	15/11/2019	3 1	ا	1 1	0	0	0	0	As development has commenced on the dwelling(s) 1 before April 2021, it is reasonable to assume	n/a	n/a
~	DC/19/05810/FUL	FIII parmission	Elmswell	Land At Kiln Farm Cottage Kiln Lane	06/02/2020	2	2	1 2	0	0		0	As development has commenced on the dwelling(s) 3 before April 2021, it is reasonable to assume	n/a	n/a
		FUL permission	Liniswen	Springfield House		3	2		-	<u> </u>			As development has commenced on the dwelling(s)	1	11/4
~	M /1090/17/FUL	FUL permission	Worlingworth	Shop Street Yew Tree Farm	05/05/2017	3 1	0	1 1	0	0	0	0	1 before April 2021, it is reasonable to assume As development has commenced on the dwelling(s)	n/a	n/a
~	DC/17/05227/FUL	FUL permission	Laxfield	Station Road	13/03/2018	2 1	0	1 1	0	0	0	0	1 before April 2021, it is reasonable to assume	n/a	n/a
~	DC/18/01001/FUL	FUL permission	Creeting St Mary	3 All Saints Road Creeting St Mary,	10/07/2018	2	0	2 2	0	0	0	0	As development has commenced on the dwelling(s) 2 before April 2021, it is reasonable to assume	n/a	n/a
~	DC/18/04463/FUL	FUL permission	Thurston	Land Adjacent Rojulina Hollow Lane	30/11/2018	2	1	1 2	0	0	0	0	As development has commenced on the dwelling(s) 2 before April 2021, it is reasonable to assume	n/a	n/a
		·		Swan Inn									As development has commenced on the dwelling(s)	1.	
~	DC/18/04542/FUL	FUL permission	Worlingworth	Swan Road Moss Farm	20/09/2019	2 2	1	1 2	0	0	0	0	2 before April 2021, it is reasonable to assume As development has commenced on the dwelling(s)	n/a	n/a
~	DC/19/00272/FUL	FUL permission	Worlingworth	Water Lane Willow House	23/04/2019	2 2	1	1 2	0	0	0	0	2 before April 2021, it is reasonable to assume As development has commenced on the dwelling(s)	n/a	n/a
LS01.45	DC/19/00338/FUL	FUL permission	Cotton	Mendlesham Road	24/04/2019	2 1	0	1 1	0	0	0	0	1 before April 2021, it is reasonable to assume	n/a	n/a
~	DC/19/018590/FUL	FUL permission	Norton	9 Hardings Lane Norton	02/07/2019	2 2		1 2	0	0	0	0	As development has commenced on the dwelling(s) 2 before April 2021, it is reasonable to assume	n/a	n/a
		·		Homelands									As development has commenced on the dwelling(s)		i.
**	DC/19/02948/FUL	FUL permission	Bacton	Rectory Road Land Off Cherry Tree Close	05/08/2019	2	1	2	U	U	U	U	2 before April 2021, it is reasonable to assume As development has commenced on the dwelling(s)	n/a	n/a
~	DC/19/03345/FUL	FUL permission	Yaxley	Yaxley Land Off Hubbards Lane	17/02/2020	2 2	1	1 2	0	0	0	0	2 before April 2021, it is reasonable to assume As development has commenced on the dwelling(s)	n/a	n/a
LS01.54	DC/19/04340/FUL	FUL permission	Hessett	Hessett	19/12/2019	2 2	1	1 2	0	0	0	0	2 before April 2021, it is reasonable to assume	n/a	n/a
~	DC/19/05789/FUL	FUL permission	Barham	Land At 1 Lower Farm Cottage Norwich Road	12/02/2020	2	2 1	1 2	0	0	0	0	As development has commenced on the dwelling(s) 2 before April 2021, it is reasonable to assume	n/a	n/a
~	DC/20/01568/FUL	FUL permission	Bedfield	Land Forming Part Of Edale	26/06/2020	2	1	1 2	0	0	0	0	As development has commenced on the dwelling(s) 2 before April 2021, it is reasonable to assume	n/a	n/a
		·		Land To The North Of		2	1	1 2	-			0	As development has commenced on the dwelling(s)	1	
~	M /0498/17/FUL	FUL permission	Stoke Ash	Brookside The Old School	11/07/2017	2 1	0	1 1	0	0	0	0	1 before April 2021, it is reasonable to assume As development has commenced on the dwelling(s)	n/a	n/a
~	M /1630/17/FUL	FUL permission	Wetherden	Elmswell Road Shangri La	06/12/2017	2 2	1	1 2	0	0	0	0	2 before April 2021, it is reasonable to assume As development has commenced on the dwelling(s)	n/a	n/a
~	D/C/20/01714/FUL	FUL permission	Creeting St Mary	Creeting Bottoms	01/07/2020	1 1	0	1 1	0	0	0	0	1 before April 2021, it is reasonable to assume	n/a	n/a
~	DC/17/02339/FUL	FUL permission	Creeting St Mary	Creeting House All Saints Road	21/08/2017	1 1	0	1 1	0	0	0	0	As development has commenced on the dwelling(s) 1 before April 2021, it is reasonable to assume	n/a	n/a
~	DC/17/02686/FUL	FUL permission	Onehouse	Land at Riverside Fisheries, Riverside Lake	16/08/2017	1 1	0	1 1	0	0		0	As development has commenced on the dwelling(s) 1 before April 2021, it is reasonable to assume	n/2	n/a
	, , , , , , , , ,	·		Green Farm Lodge		1			0		-	-	As development has commenced on the dwelling(s)		
~	DC/17/02766/FUL	FUL permission	Mendlesham	Mendlesham Green Land at Common Road	12/06/2018	1 1	0	1 1	0	0	0	0	1 before April 2021, it is reasonable to assume As development has commenced on the dwelling(s)	n/a	n/a
~	DC/17/03002/FUL	FUL permission	Botesdale	Botesdale Crown Inn	22/12/2017	1 1	0	1 1	0	0	0	0	1 before April 2021, it is reasonable to assume As development has commenced on the dwelling(s)	n/a	n/a
~	DC/17/03424/FUL	FUL permission	Brundish	Tannington Long Road	09/04/2019	1 1	0	1 1	0	0	0	0	1 before April 2021, it is reasonable to assume	n/a	n/a
~	DC/17/03479/FUL	FUL permission	Stonham Parva	Barns at Four Elms Farm Norwich Road	15/09/2017	1 1		1 1	0	0	0	0	As development has commenced on the dwelling(s) 1 before April 2021, it is reasonable to assume	n/a	n/a
			The second section	Barns at Abbey Farm				4					As development has commenced on the dwelling(s)		
	DC/17/03697/FUL	FUL permission	Thrandeston	Great Green Barn at Lime Kiln Farm	18/10/2017	1 1	9	1 1	U	U	U	U	1 before April 2021, it is reasonable to assume As development has commenced on the dwelling(s)	n/a	n/a
~	DC/17/03868/FUL	FUL permission	Coddenham	Needham Road Cowslip Barn (Unit 2)	16/11/2017	1 1	0	1 1	0	0	0	0	1 before April 2021, it is reasonable to assume As development has commenced on the dwelling(s)	n/a	n/a
~	DC/17/04054/FUL	FUL permission	Wilby	Messuage Farm	05/10/2017	1 1	0	1 1	0	0	0	0	1 before April 2021, it is reasonable to assume	n/a	n/a
~	DC/17/04083/FUL	FUL permission	Mellis	Breccles Rectory Road	17/11/2017	1 1	0	 1 1	0	0	0	0	As development has commenced on the dwelling(s) 1 before April 2021, it is reasonable to assume	n/a	n/a
~	DC/17/04199/FUL	FUL permission	Great Finborough	The Cottage High Road	21/11/2017	1	0	 1 1	0	0	0	0	As development has commenced on the dwelling(s) 1 before April 2021, it is reasonable to assume	n/a	n/a
		·		Angel Hill Farm									As development has commenced on the dwelling(s)	1	
	DC/17/04292/FUL	FUL permission	Stonham Aspal	Norwich Road Grassy Lane Farm	07/12/2017	1 1	0	1 1	0	U	U	U	1 before April 2021, it is reasonable to assume As development has commenced on the dwelling(s)	n/a	n/a
~	DC/17/04343/FUL	FUL permission	Woolpit	Warren Lane Land adjacent to Mills Cottage	27/10/2017	1 1	0	1 1	0	0	0	0	1 before April 2021, it is reasonable to assume As development has commenced on the dwelling(s)	n/a	n/a
~	DC/17/04398/FUL	FUL permission	Bacton	Broad Road	21/11/2017	1 1	0	1 1	0	0	0	0	1 before April 2021, it is reasonable to assume	n/a	n/a
~	DC/17/04639/FUL	FUL permission	Norton	Barn at Haydons Farm Ashfield Road	12/12/2017	1 1	0	 1 1	0	0	0	0	As development has commenced on the dwelling(s) 1 before April 2021, it is reasonable to assume	n/a	n/a
~	DC/17/05056/FUL	FUL permission	Badwell Ash	Street Farm The Street	05/01/2018	1	0	1 1	0	0	0	0	As development has commenced on the dwelling(s) 1 before April 2021, it is reasonable to assume	n/a	n/a
		·		Land opposite Clint Cottage			1	- 1					As development has commenced on the dwelling(s)	1	
~	DC/17/05198/FUL	FUL permission	Thorndon	Clint Road Plot 5	07/12/2017	1 1	0	1 1	0	0	0	0	1 before April 2021, it is reasonable to assume As development has commenced on the dwelling(s)	n/a	n/a
~	DC/17/05731/FUL	FUL permission	Beyton	Land adjacent to Guerdon White Horse Cottage	05/02/2018	1 1	0	1 1	0	0	0	0	1 before April 2021, it is reasonable to assume As development has commenced on the dwelling(s)	n/a	n/a
~	DC/17/05854/FUL	FUL permission	Rickinghall	The Street	18/01/2018	1 1	0	1 1	0	0	0	0	1 before April 2021, it is reasonable to assume	n/a	n/a
~	DC/17/05894/FUL	FUL permission	Thorndon	Land at Stoke Road Thorndon	09/02/2018	1		1 1	0	0	0	0	As development has commenced on the dwelling(s) 1 before April 2021, it is reasonable to assume	n/a	n/a
~				Five Bells Inn The Street		1		1	0	0	0	0	As development has commenced on the dwelling(s)		
	DC/17/06024/FUL	FUL permission	Hessett	12 St. Edmunds Road	09/03/2018	1		1	U	U	U	U	As development has commenced on the dwelling(s)	n/a	n/a
~	DC/17/06097/FUL	FUL permission	Stowmarket Old Newton with	Stowmarket Site adjacent to Applewhite	27/03/2018	1 1	0	1 1	0	0	0	0	1 before April 2021, it is reasonable to assume As development has commenced on the dwelling(s)	n/a	n/a
~	DC/17/06200/FUL	FUL permission	Dagworth	House and 'Applewhite'	27/02/2018	1 1	0	1 1	0	0	0	0	1 before April 2021, it is reasonable to assume	n/a	n/a

~	DC/18/00077/FUL	FUL permission	Wetheringsett cum Brockford	Deerbolts Cottage Blacksmiths Green	11/06/2018	1		1 1	0	0	0 0	As development has commenced on the dwelling(s) 1 before April 2021, it is reasonable to assume n/a n/a
		·	_	Land adjacent Fairfields								As development has commenced on the dwelling(s)
<u> </u>	DC/18/00341/FUL	FUL permission	Eye	Langton Green Highbanks	28/03/2018	1	0	1 1	0	0	0 0	1 before April 2021, it is reasonable to assume n/a n/a As development has commenced on the dwelling(s)
~	DC/18/00408/FUL	FUL permission	Eye	6 Victoria Hill	20/03/2018	1	1 0	1 1	0	0	0 0	1 before April 2021, it is reasonable to assume n/a n/a
~	DC/18/00562/FUL	FUL permission	Wattisfield	Land Adjacent 'The Elms' Walsham Rd	10/04/2018	1		1 1	o	0	0 0	As development has commenced on the dwelling(s) 1 before April 2021, it is reasonable to assume n/a n/a
				Chelston								As development has commenced on the dwelling(s)
~	DC/18/00602/FUL	FUL permission	Barham	Norwich Road Barn Adjacent To	27/03/2018	1	0	1 1	0	0	0 0	1 before April 2021, it is reasonable to assume n/a n/a As development has commenced on the dwelling(s)
~	DC/18/00712/FUL	FUL permission	Thorndon	Hestley Hall	13/04/2018	1	1 0	1 1	0	0	0 0	1 before April 2021, it is reasonable to assume n/a n/a
~	DC/18/00786/FUL	FUL permission	Buxhall	Green Pastures Brettenham Road	31/01/2019	1	0	1 1	0	0	0 0	As development has commenced on the dwelling(s) 1 before April 2021, it is reasonable to assume n/a n/a
~	DC/18/00924/FUL	SIII accominging	Little Dieleerheer	Inghams Farm Nettlestead Road	30/04/2018	1		1 1	0		0	As development has commenced on the dwelling(s)
	DC/18/00924/FOL	FUL permission	Little Blakenham	Meadowbank Farm	30/04/2018	1		1 1	0	0	0 0	1 before April 2021, it is reasonable to assume n/a n/a As development has commenced on the dwelling(s)
~	DC/18/01302/FUL	FUL permission	Finningham	Westhorpe Road Pear Tree Farm	22/05/2018	1	0	1 1	0	0	0 0	1 before April 2021, it is reasonable to assume n/a n/a As development has commenced on the dwelling(s)
~	DC/18/01402/FUL	FUL permission	Ashfield cum Thorpe	The Street	06/06/2018	1 :	0	1 1	0	0	0 0	1 before April 2021, it is reasonable to assume n/a n/a
~	DC/18/01452/FUL	FUL permission	Metfield	Land On The South Side Of Christmas Lane	21/06/2018	1		1 1	0	0	0 0	As development has commenced on the dwelling(s) 1 before April 2021, it is reasonable to assume n/a n/a
				The Poplars								As development has commenced on the dwelling(s)
~	DC/18/01468/FUL	FUL permission	Badwell Ash	Hunston Road Ormesby House 25 Gipping	27/06/2018	1	0	1 1	0	0	0 0	1 before April 2021, it is reasonable to assume n/a n/a As development has commenced on the dwelling(s)
~	DC/18/01473/FUL	FUL permission	Great Blakenham	Road Great Blakenham Ipswich Land Adjacent To Pottery	03/07/2018	1	0	1 1	0	0	0 0	1 before April 2021, it is reasonable to assume n/a n/a As development has commenced on the dwelling(s)
~	DC/18/01797/FUL	FUL permission	Wattisfield	House	11/06/2018	1	0	1 1	0	0	0 0	1 before April 2021, it is reasonable to assume n/a n/a
~	DC/18/02040/FUL	FUL permission	Norton	Halls Farm Halls Lane	19/09/2018	1		1 1	0	0	0	As development has commenced on the dwelling(s) 1 before April 2021, it is reasonable to assume n/a n/a
				Low Farm House Barn						,	0	As development has commenced on the dwelling(s)
~	DC/18/02051/FUL	FUL permission	Laxfield	Mill Road Hillcrest	17/07/2018	1	0	1 1	0	0	0 0	1 before April 2021, it is reasonable to assume n/a n/a As development has commenced on the dwelling(s)
~	DC/18/02621/FUL	FUL permission	Stradbroke	New Street	10/08/2018	1	0	1 1	0	0	0 0	1 before April 2021, it is reasonable to assume n/a n/a
~	DC/18/02933/FUL	FUL permission	Buxhall	Barns At Leffey Hall Brettenham Road	21/09/2018	1		1 1	0	0	0 0	As development has commenced on the dwelling(s) 1 before April 2021, it is reasonable to assume n/a n/a
~	DC/18/03107/FUL	FIII parmissian	Norton	Martindale Halls Lane	20/11/2019	1		1 1	0	0	0	As development has commenced on the dwelling(s)
	DC/18/03107/FUL	FUL permission	Norton	Land To The North Of The	29/11/2018			1 1	U	U	0 0	1 before April 2021, it is reasonable to assume n/a n/a As development has commenced on the dwelling(s)
~	DC/18/03154/FUL	FUL permission	Ashbocking	White House The Willow Hall	07/09/2018	1	0	1 1	0	0	0 0	1 before April 2021, it is reasonable to assume n/a n/a As development has commenced on the dwelling(s)
~	DC/18/03419/FUL	FUL permission	Needham Market	The Causeway	21/09/2018	1 :	0	1 1	0	0	0 0	1 before April 2021, it is reasonable to assume n/a n/a
~	DC/18/03507/FUL	FUL permission	Metfield	Hattens Farm Nurseries Caravan	21/12/2018	1		1 1	0	0	0 0	As development has commenced on the dwelling(s) 1 before April 2021, it is reasonable to assume n/a n/a
				The Oaks				4 4				As development has commenced on the dwelling(s)
~	DC/18/03643/FUL	FUL permission	Stradbroke	Doctors Lane Red Barn	15/10/2018	1	0	1 1	0	0	0 0	1 before April 2021, it is reasonable to assume n/a n/a As development has commenced on the dwelling(s)
~	DC/18/03834/FUL	FUL permission	Syleham	Syleham Road The Pastures	16/10/2018	1	0	1 1	0	0	0 0	1 before April 2021, it is reasonable to assume n/a n/a As development has commenced on the dwelling(s)
~	DC/18/03885/FUL	FUL permission	Elmswell	Ashfield Road	03/12/2018	1	1 0	1 1	0	0	0 0	1 before April 2021, it is reasonable to assume n/a n/a
~	DC/18/03931/FUL	FUL permission	Bedfield	Land adjacent the rabbits School Road	26/10/2018	1		1 1	0	0	0 0	As development has commenced on the dwelling(s) 1 before April 2021, it is reasonable to assume n/a n/a
		·		Spinnakers, ashfield road,								As development has commenced on the dwelling(s)
~	DC/18/04113/FUL	FUL permission	Elmswell	elmswell, Bury st edmunds, The Stackyard Nursery	31/10/2018	1	0	1 1	0	0	0 0	1 before April 2021, it is reasonable to assume n/a n/a As development has commenced on the dwelling(s)
~	DC/18/04362/FUL	FUL permission	Mendlesham	Old Station Road	18/02/2019	1	0	1 1	0	0	0 0	1 before April 2021, it is reasonable to assume n/a n/a
~	DC/18/04444/FUL	FUL permission	Hinderclay	Plough Farm Thorpe Street	21/01/2019	1	0	1 1	0	0	0 0	As development has commenced on the dwelling(s) 1 before April 2021, it is reasonable to assume n/a n/a
~	DC/18/04584/FUL	Elli permission	Felsham	Castle Farm Brettenham Road	12/12/2010	1		1 1	0	0	0 0	As development has commenced on the dwelling(s) 1 before April 2021, it is reasonable to assume n/a n/a
		FUL permission		Caravan At Green Lane Farm	13/12/2018	1		1	U	0	0	As development has commenced on the dwelling(s)
~	DC/18/04834/FUL	FUL permission	Finningham	Green Lane Yew Tree House	17/12/2018	1	0	1 1	0	0	0 0	1 before April 2021, it is reasonable to assume n/a n/a As development has commenced on the dwelling(s)
~	DC/18/04990/FUL	FUL permission	Wyverstone	Potash Lane	21/12/2018	1	0	1 1	0	0	0 0	1 before April 2021, it is reasonable to assume n/a n/a
~	DC/18/05012/FUL	FUL permission	Stowmarket	1 Temple Road Stowmarket	08/02/2019	1	0	1 1	0	0	0 0	As development has commenced on the dwelling(s) 1 before April 2021, it is reasonable to assume n/a n/a
~				Dutch Dressage		1		1	0	0		As development has commenced on the dwelling(s)
	DC/18/05208/FUL	FUL permission	Great Finborough	High Road Land Adjacent Gosford House	25/01/2019	1		1	U	U	0	1 before April 2021, it is reasonable to assume n/a n/a As development has commenced on the dwelling(s)
~	DC/18/05280/FUL	FUL permission	Finningham	Station Road The Old Crown	22/02/2019	1	0	1 1	0	0	0 0	1 before April 2021, it is reasonable to assume n/a n/a As development has commenced on the dwelling(s)
~	DC/18/05600/FUL	FUL permission	Westhorpe	Finningham Road	29/05/2019	1	1 0	1 1	0	0	0 0	1 before April 2021, it is reasonable to assume n/a n/a
~	DC/19/00139/FUL	FUL permission	Old Newton with Dagworth	Ivy Cottage Brown Street	01/04/2019	1		1 1	0	0	0 0	As development has commenced on the dwelling(s) 1 before April 2021, it is reasonable to assume n/a n/a
~				Land Adj Rojulina		1		1		0		As development has commenced on the dwelling(s)
	DC/19/00197/FUL	FUL permission	Thurston	Hollow Lane Grassy Lane Farm	04/03/2019	1	0	1	0	U	0 0	1 before April 2021, it is reasonable to assume n/a n/a As development has commenced on the dwelling(s)
~	DC/19/00303/FUL	FUL permission	Woolpit	Warren Lane Pond Farm Barn	15/07/2020	1	0	1 1	0	0	0 0	1 before April 2021, it is reasonable to assume n/a n/a As development has commenced on the dwelling(s)
~	DC/19/00394/FUL	FUL permission	Barham	Barham Green	16/07/2019	1	1 0	1 1	0	0	0 0	1 before April 2021, it is reasonable to assume n/a n/a
~	DC/19/00411/FUL	FUL permission	Bramford	Land Rear Of Aralia Hibbard Road	22/05/2019	1		1 1	0	0	0 0	As development has commenced on the dwelling(s) 1 before April 2021, it is reasonable to assume n/a n/a
				The Millstone			Ť		, and the second			As development has commenced on the dwelling(s)
~	DC/19/00466/FUL	FUL permission	Great Ashfield	Long Thurlow Road Land Adjacent To Highbank	05/04/2019	1	0	1 1	0	0	0 0	1 before April 2021, it is reasonable to assume n/a n/a As development has commenced on the dwelling(s)
~	DC/19/00690/FUL	FUL permission	Stonham Aspal	Mill Green	03/04/2019	1	1 0	1 1	0	0	0 0	1 before April 2021, it is reasonable to assume n/a n/a
~	DC/19/00853/FUL	FUL permission	Stradbroke	Oak Cottage Laxfield Road	15/04/2019	1	0	1 1	0	0	0 0	As development has commenced on the dwelling(s) 1 before April 2021, it is reasonable to assume n/a n/a
~			Battisford	Plantation House Mill Road		1		1	0	0	0	As development has commenced on the dwelling(s)
	DC/19/00942/FUL	FUL permission	pattisiora	IVIIII KOdu	24/04/2019	T	u u	1	U	U	0	1 before April 2021, it is reasonable to assume n/a n/a

_	DC/19/00996/FUL	FUL permission	Elmswell	Annexe Kiln Farm Cottage	17/06/2019	1		1 1				as development has commenced on the dwelling(s)	n/a	n/a
	DC/19/00996/FUL	FUL permission	Eimsweii	Land At Chestnut Tree Farm	17/06/2019	1	0	1 1	U	0 0		sefore April 2021, it is reasonable to assume as development has commenced on the dwelling(s)	n/a	nya
~	DC/19/01082/FUL	FUL permission	Laxfield	Framlingham Road	16/05/2019	1	1 0	1 1	0	0 0	0 1 t	efore April 2021, it is reasonable to assume	n/a	n/a
_	DC/19/01305/FUL	FIII permission	Debenham	14 Low Road Debenham	12/06/2019	1		1 1				us development has commenced on the dwelling(s) the serior of the dwelling (s) the serior of the ser	2/2	n/a
	DC/19/01303/FOL	FUL permission	Debelliani	Croft Cottage	12/00/2019	1	i i	1 1	0	0 0		as development has commenced on the dwelling(s)	n/a	li/a
~	DC/19/01484/FUL	FUL permission	Thorndon	Clint Road	15/05/2019	1	1 0	1 1	0	0 0		refore April 2021, it is reasonable to assume	n/a	n/a
~	DC/19/01532/FUL	FUL permission	Wattisfield	The Smallholdings Walsham Road	06/06/2019	1		1 1	0			us development has commenced on the dwelling(s) the serior of the dwelling (s) the serior of the ser	n/a	n/a
	DC/15/01332/10L	TOE PETTHISSION	Wattisfield	The Cotswolds	00/00/2015	1		1 1				as development has commenced on the dwelling(s)	11/4	liy a
~	DC/19/01550/FUL	FUL permission	Norton	Ixworth Road	24/05/2019	2	1 1	0 1	0	0 0		pefore April 2021, it is reasonable to assume	n/a	n/a
~	DC/19/01639/FUL	FUL permission	Baylham	Moat Farm Lower Street	29/07/2019	1	1 0	1 1	0	0 0		us development has commenced on the dwelling(s) the serior of the dwelling (s) the serior of the ser	n/a	n/a
				Corner Cottage				_		1		s development has commenced on the dwelling(s)	.,, -	1,72
~	DC/19/02033/FUL	FUL permission	Thurston	Hollow Lane Fen Stables	18/06/2019	2	1 1	0 1	0	0 0		refore April 2021, it is reasonable to assume	n/a	n/a
~	DC/19/02077/FUL	FUL permission	Combs	Combs Lane	28/07/2019	1	1 0	1 1	0	0 0		us development has commenced on the dwelling(s) the serior of the dwelling (s) the serior of the ser	n/a	n/a
		·		Land At 1 Lower Farm Cottage								s development has commenced on the dwelling(s)		
~	DC/19/02106/FUL	FUL permission	Barham	Norwich Road Land Adjacent Riverside	29/07/2019	1	1 0	1 1	0	0 0		sefore April 2021, it is reasonable to assume as development has commenced on the dwelling(s)	n/a	n/a
~	DC/19/02283/FUL	FUL permission	Mendlesham	Cottages	02/07/2019	1	0	1 1	o	0 0		pefore April 2021, it is reasonable to assume	n/a	n/a
	D 0 / 4 0 / 9 0 0 4 0 / 5 1 1 1			Crown Farm Barn	00/07/0040							as development has commenced on the dwelling(s)	,	1,
~	DC/19/02643/FUL	FUL permission	Bedfield	Church Lane Land Adjacent To	22/07/2019	1	1 0	1 1	0	0 0		sefore April 2021, it is reasonable to assume as development has commenced on the dwelling(s)	n/a	n/a
~	DC/19/02892/FUL	FUL permission	Metfield	St Johns Cottage	10/09/2019	1	1 0	1 1	0	0 0		pefore April 2021, it is reasonable to assume	n/a	n/a
~	DC/19/03100/FUL	EIII pormission	Cotton	Land At Scuffins Lane Cotton	14/09/2010	1		1				as development has commenced on the dwelling(s)	n/2	n/2
	DC/13/03100/FUL	FUL permission	Cotton	Street Farm	14/08/2019	1	<u> </u>	1 1	U	U U		sefore April 2021, it is reasonable to assume as development has commenced on the dwelling(s)	n/a	n/a
~	DC/19/03862/FUL	FUL permission	Stowlangtoft	The Street Stowlangtoft	17/12/2019	1	0	1 1	0	0 0	0 1 t	efore April 2021, it is reasonable to assume	n/a	n/a
~	DC/19/04118/FUL	FUL permission	Kenton	Oak Tree Farm Debenham Road	19/11/2019	1		1 1	0	0		s development has commenced on the dwelling(s) sefore April 2021, it is reasonable to assume	n/a	n/a
	20/13/04110/t/OF	1 OF bellilipping	Kentoli	Land adjacent to 1	13/11/2013	1		1	Ů	U		s development has commenced on the dwelling(s)	11/0	11/0
~	DC/19/04740/FUL	FUL permission	Creeting St Mary	Red House,	25/11/2019	1	1 0	1 1	0	0 0	0 1 t	efore April 2021, it is reasonable to assume	n/a	n/a
~	DC/19/05144/FUL	FUL permission	Hoxne	Barn At Home Farm Eye Road Hoxne Eye Suffolk IP21 5BA	18/12/2019	1		1 1	0	0 0		as development has commenced on the dwelling(s) before April 2021, it is reasonable to assume	ln/a	n/a
	00/15/05144/102	TOE permission	TIOXIIC	Land South Of Pesthouse Lane	10/12/2015	1	Ü	1 1				as development has commenced on the dwelling(s)	11/4	11/0
~	DC/19/05314/FUL	FUL permission	Barham	Barham	09/01/2020	1	1 0	1 1	0	0 0		pefore April 2021, it is reasonable to assume	n/a	n/a
~	DC/19/05315/FUL	FUL permission	Barham	Land South Of Pesthouse Lane Barham	09/01/2020	1	1 0	1 1	0	0 0		as development has commenced on the dwelling(s) before April 2021, it is reasonable to assume	n/a	n/a
				Cousins Barn At Land To The								as development has commenced on the dwelling(s)	,	
~	DC/19/05400/FUL	FUL permission	Stoke Ash	North Of Clay Lane Land Adjacent To Jasmine	08/01/2020	1	1 0	1 1	0	0 0		sefore April 2021, it is reasonable to assume as development has commenced on the dwelling(s)	n/a	n/a
~	DC/19/05919/FUL	FUL permission	Mendlesham	Cottage	26/02/2020	1	1 0	1 1	0	0 0		pefore April 2021, it is reasonable to assume	n/a	n/a
				Land North Of Willow Cottage								as development has commenced on the dwelling(s)	,	1,
~	DC/20/00065/FUL	FUL permission	Bacton	Earls Green Road Land South Of 2 Mill Street	23/03/2020	1	1 0	1 1	0	0 0		sefore April 2021, it is reasonable to assume as development has commenced on the dwelling(s)	n/a	n/a
~	DC/20/00242/FUL	FUL permission	Stowupland	Mill Street	27/02/2020	1	0	1 1	0	0 0		pefore April 2021, it is reasonable to assume	n/a	n/a
	DC /20 /00255 /51 II	5111	Mandhan	Chapel Farm Barn	24/05/2020			4				as development has commenced on the dwelling(s)	- /-	-/-
~	DC/20/00355/FUL	FUL permission	Mendham	Withersdale Street Eye Theatre	24/06/2020	1	0	1 1	U	0 0		sefore April 2021, it is reasonable to assume as development has commenced on the dwelling(s)	n/a	n/a
~	DC/20/00471/FUL	FUL permission	Eye	Broad Street	08/04/2020	1	1 0	1 1	0	0 0	0 1 t	efore April 2021, it is reasonable to assume	n/a	n/a
_	DC/20/00573/FUL	FUL permission	Thurston	Land Adjacent To Highmead House	31/03/2020	1		1 1				as development has commenced on the dwelling(s) before April 2021, it is reasonable to assume	n/a	n/a
	DC/20/00373/FUL	FOL permission	Titurston	Land Adjoining Foresters	31/03/2020	1	9	1 1	<u> </u>	0		as development has commenced on the dwelling(s)	11/4	li/a
~	DC/20/00722/FUL	FUL permission	Tostock	New Road	29/01/2021	1	1 0	1 1	0	0 0			n/a	n/a
~	DC/20/01181/FUL	FUL permission	Needham Market	30 High Street Needham Market	05/06/2020	1		1 1	0			s development has commenced on the dwelling(s) before April 2021, it is reasonable to assume	n/a	n/a
	00/20/01181/102	TOE PETTHISSION	Needilaili Walket	Land South West Of	03/00/2020	1		1 1				as development has commenced on the dwelling(s)	11/4	liy a
~	DC/20/01644/FUL	FUL permission	Rishangles	Eye Road	10/06/2020	1	1 0	1 1	0	0 0		refore April 2021, it is reasonable to assume	n/a	n/a
~	DC/20/01714/FUL	FUL permission	Creeting St Mary	Shangri La Creeting Bottoms	01/07/2020	1		1 1	0	0 0		s development has commenced on the dwelling(s) sefore April 2021, it is reasonable to assume	n/a	n/a
	,, ==, ==, ==,	2 2 2 2		Land Adjacent To			<u> </u>	1			Į.	s development has commenced on the dwelling(s)	,-	
~	DC/20/01922/FUL	FUL permission	Elmswell	Marlborough Land Adjacent Long Meadow	30/07/2020	1	1 0	1 1	0	0 0		refore April 2021, it is reasonable to assume	n/a	n/a
~	DC/20/01937/FUL	FUL permission	Cotton	Broad Road	04/08/2020	1	0	1 1	0	0 0		us development has commenced on the dwelling(s) the service of the	n/a	n/a
		·		Getford Barn							ļ.	s development has commenced on the dwelling(s)	l'.	1
~	DC/20/02090/FUL	FUL permission	Badley	Badley Hill Walnut Tree Farm	14/08/2020	1	1 0	1 1	0	0 0		sefore April 2021, it is reasonable to assume as development has commenced on the dwelling(s)	n/a	n/a
~	DC/20/02567/FUL	FUL permission	Syleham	Hoxne Road	19/10/2020	1	0	1 1	0	0 0		sefore April 2021, it is reasonable to assume	n/a	n/a
				Broad View Farm							<i>P</i>	s development has commenced on the dwelling(s)		1
~	DC/20/02586/FUL	FUL permission	Ringshall	Lower Farm Road Brome Triangle	27/08/2020	1	0	1 1	0	0 0		sefore April 2021, it is reasonable to assume as development has commenced on the dwelling(s)	n/a	n/a
~	DC/20/03193/FUL	FUL permission	Brome and Oakley	Norwich Road	28/09/2020	1	0	1 1	0	0 0	0 1 t	efore April 2021, it is reasonable to assume	n/a	n/a
	DC/20/022C2/51#	SUL accordant	llaa	The Old Chapel	02/10/2020	1		1				s development has commenced on the dwelling(s)		-/-
·-	DC/20/03363/FUL	FUL permission	Hoxne	Cross Street Corner Cottage	02/10/2020	1	0	1 1	U	0		sefore April 2021, it is reasonable to assume as development has commenced on the dwelling(s)	n/a	n/a
~	DC/20/03722/FUL	FUL permission	Denham	Denham Corner	13/11/2020	1	1 0	1 1	0	0 0	0 1 t	efore April 2021, it is reasonable to assume	n/a	n/a
~	DC/20/03940/FUL	FUL permission	Redlingfield	Agricultural Building At Mill Farm	18/11/2020	1	1	1				s development has commenced on the dwelling(s) before April 2021, it is reasonable to assume	n/a	n/a
	DC/20/03940/FUL	I OL PETITISSION	neumgneiu	Rockylls Hall	10/11/2020	1	<u> </u>	1	U	U		is development has commenced on the dwelling(s)	11/0	11/ a
~	DC/20/04265/FUL	FUL permission	Shelland	Shelland Green	24/11/2020	1	1 0	1 1	0	0 0	0 1 t	efore April 2021, it is reasonable to assume	n/a	n/a
~	DC/20/04524/FUL	FUL permission	Combs	Land South Of Little London	08/12/2020	1	1 0	1 1	0	0		us development has commenced on the dwelling(s) before April 2021, it is reasonable to assume	n/a	n/a
	50/20/04324/1'UL	I OF BELLIISSION	COITIOS	Land South Of Barrells Road	00/ 12/ 2020	1	<u> </u>	1	U U	U		is development has commenced on the dwelling(s)	11/0	11/0
~	DC/20/05022/FUL	FUL permission	Thurston	Thurston	04/01/2021	1	1 0	1 1	0	0 0	0 1 t	efore April 2021, it is reasonable to assume	n/a	n/a
~	DC/20/05129/FUL	FUL permission	Harleston	Sweet Briars Haughley Road	11/01/2021	1		1 1	0	0		as development has commenced on the dwelling(s) before April 2021, it is reasonable to assume	n/a	n/a
	20/ 50/ 03153/ LOF	I OF BELLIISSION	Transaction	Chestnuts Farm	11/01/2021	1		1	,			s development has commenced on the dwelling(s)	, u	11/4
	DC/20/05547/FUL	FUL permission	Ringshall	Charles Tye	12/03/2021	1	1 0	1 1	0	ol o	0 1 5	efore April 2021, it is reasonable to assume	n/a	n/a

		1		Ye Old Smithy									As development has commenced on the dwelling(s)	1	
~	M /0118/17/FUL	FUL permission	Wetherden	Elmswell Road	21/07/2017	1	1 0		1 1	0	0	0 0	1 before April 2021, it is reasonable to assume	n/a	n/a
,	M /1000/17/FUL	FUL permission	Stradbroke	Neaves Cottage Laxfield Road	21/06/2019	1	1 0		1 1	0	0	0 0	As development has commenced on the dwelling(s) 1 before April 2021, it is reasonable to assume	n/a	n/a
				The Old School		-							As development has commenced on the dwelling(s)		,
<u> </u>	M /1122/17/FUL	FUL permission	Redlingfield	Low Road Land adjacent to Home Farm	13/05/2017	1	1 0	1	1 1	0	0	0 0	1 before April 2021, it is reasonable to assume As development has commenced on the dwelling(s)	n/a	n/a
~	M /1401/17/FUL	FUL permission	Barking	Hascot Hill	06/06/2017	1	1 0		1 1	0	0	0 0	1 before April 2021, it is reasonable to assume	n/a	n/a
~	M /3196/15/FUL	FUL permission	Onehouse	Riverside Lake Wash Lane	10/01/2018	1	1 0	,	1 1	0	0	0 0	As development has commenced on the dwelling(s) 1 before April 2021, it is reasonable to assume	n/a	n/a
	AA /A767/A6/EUU	5111	Elmswell	Land at Kiln Lane Elmswell	07/00/2047		4		4 4		0		As development has commenced on the dwelling(s)	- /-	-/-
•	M /4767/16/FUL	FUL permission	Eimsweii	Venns Farm	07/09/2017	1	1 0	1	1 1	U	U	0 0	1 before April 2021, it is reasonable to assume As development has commenced on the dwelling(s)	n/a	n/a
~	M /4789/16/FUL	FUL permission	Stonham Earl	Debenham Road	13/05/2017	1	1 0		1 1	0	0	0 0	1 before April 2021, it is reasonable to assume	n/a	n/a
eserved Matters															
				Land To The East Of Priory Road									As development has commenced on the dwelling(s)		
~	DC/19/02987/RES	RES permission	Palgrave	Palgrave Suffolk	20/08/2019	9	4 0	,	4 4	0	0	0 0	before April 2021, it is reasonable to assume 4 completion in 2021/22.	n/a	n/a
				Land To											
				The North Of Ashfield Road									As development has commenced on the dwelling(s)		
				Norton									before April 2021, it is reasonable to assume		
.S01.61	DC/19/03463/RES	RES permission	Norton	Suffolk Land Between	25/10/2019	8	8 7	1	1 8	0	0	0 0	8 completion in 2021/22.	n/a	n/a
				The Butts And Little London Hill									As development has commenced on the dwelling(s)		
~	DC/20/01943/RES	RES permission	Debenham	Debenham Suffolk	21/08/2020	8	8		1 8	0	0	0	before April 2021, it is reasonable to assume 8 completion in 2021/22.	n/a	n/a
	DC/20/01543/RE3	MES PETHISSION	Descrinarii	Brome Triangle	21,00/2020		/		0	U	0	J 0		11/ 0	11/ 0
				Norwich Road									As development has commenced on the dwelling(s)		
~	DC/19/00441/RES	RES permission	Brome and Oakley	Brome And Oakley Suffolk	27/03/2019	7	6 2		4 6	0	0	0 0	before April 2021, it is reasonable to assume 6 completion in 2021/22.	n/a	n/a
				Land South Side Of Westhorpe											
				Road Finningham											
				Stowmarket									As development has commenced on the dwelling(s)		
,	DC/19/03437/RES	RES permission	Finningham	Suffolk IP14 4TW	05/09/2019	6	4 3		1 4	0	0		before April 2021, it is reasonable to assume 4 completion in 2021/22.	n/a	n/a
	DC/13/03437/1123	NES PETITISSION	T IIIIII GIIGIII	Land East Of	03/03/2013	0						1 1		liyu .	ii, u
				Withersdale Road Mendham									As development has commenced on the dwelling(s) before April 2021, it is reasonable to assume		
	DC/20/04095/RES	RES permission	Mendham	Suffolk	12/11/2020	6	6 4		2 6	0	0	0 0	6 completion in 2021/22.	n/a	n/a
				Land To The Rear Of Kyloe											
				Priory Road Palgrave											
				Diss									As development has commenced on the dwelling(s)		
	DC/19/02225/RES	RES permission	Palgrave	Suffolk IP22 1AJ	25/06/2019	5	5 1		4 5	0	0	0 0	before April 2021, it is reasonable to assume 5 completion in 2021/22.	n/a	n/a
	56/15/02225/1125	nes permission	, a.g.arc		25/00/2025	3						1	As development has commenced on the dwelling(s)	.,, u	.,,,
	DC/19/04165/RES	RES permission	Great Bricett	Land East Of Brambles The Street Great Bricett Suffolk	18/11/2019	_			5				before April 2021, it is reasonable to assume 5 completion in 2021/22.	n/a	n/a
	DC/13/04103/1123	INES PETITISSION	Great Britett	Land On The South Side Of	10/11/2015	3			3	0			5 completion in 2021/22.	liya .	liya
				Needham Road									As development has commenced on the dwelling(s)		
	DC/19/05393/RES	RES permission	Barking	Barking Suffolk	03/01/2020	5	5 4		1 5	0	0	0 0	before April 2021, it is reasonable to assume 5 completion in 2021/22.	n/a	n/a
				Land Adjoining											
				The Brambles The Street									As development has commenced on the dwelling(s)		
				Great Bricett									before April 2021, it is reasonable to assume		
	DC/19/04166/RES	RES permission	Great Bricett	Suffolk Land behind Lugano	18/11/2019	4	2 0	1	2 2	0	0	0 0	2 completion in 2021/22.	n/a	n/a
				The Street									As development has commenced on the dwelling(s)		
	DC/17/03371/REM	RES permission	Stonham Aspal	Stonham Aspal IP14 6AH	29/08/2017	3	3 2		1 2	0	0	0	before April 2021, it is reasonable to assume 3 completion in 2021/22.	n/a	n/a
	20/11/033/1/NLIVI	neo permission	Stormani Aspai	Land On The East Side Of	23/00/2011		2	1	3		<u> </u>	3		11/4	11/ 0
				Church Road Wortham									As development has commenced on the dwelling(s)		
	DC/18/01993/RES	RES permission	Wortham	Suffolk	19/07/2018	3	3 2		1 3	0	0	0 0	before April 2021, it is reasonable to assume 3 completion in 2021/22.	n/a	n/a
				Moat Farm House											
				Long Thurlow Badwell Ash											
				Bury St Edmunds									As development has commenced on the dwelling(s)		
	DC/19/01487/RES	RES permission	Badwell Ash	Suffolk IP31 3JF	28/05/2019	3	3		1 3	0	0	0 0	before April 2021, it is reasonable to assume 3 completion in 2021/22.	n/a	n/a
	DC/15/01407/NL3	neo permission	500.0017501	The Croft	20,03,2013				1		1		- completion in 2021, 22.	1.,0	.,, -
				Mellis Road Wortham											
				Diss									As development has commenced on the dwelling(s)		
	DC/40/050 : 2/250	DEC	Waster.	Suffolk	25/02/2020	2	2						before April 2021, it is reasonable to assume	- 10	
	DC/19/05948/RES	RES permission	Wortham	IP22 1PY Land South Of	26/02/2020	3	3 2		1 3	0	U	0	3 completion in 2021/22.	n/a	n/a
				Crocus Close									As development has commenced on the dwelling(s)		
	DC/20/02054/RES	RES permission	Gislingham	Gislingham Suffolk	23/07/2020	3	3	J	3	0	0	0	before April 2021, it is reasonable to assume 3 completion in 2021/22.	n/a	n/a
	20/ 20/ 02034/ NL3	neo permission	Giornighaill	Land to rear of Broadway	23/01/2020		0	1	3			3	As development has commenced on the dwelling(s)	11/4	11/ 0
	DC/40/05010/050	DEC · · · · · ·	Cotte	Cottage Broad Board	10/04/2040	2					0		before April 2021, it is reasonable to assume	2/5	n/-
	DC/18/05010/RES	RES permission	Cotton	Broad Road	10/01/2019	2	<u> </u>		1 2	U	U	U U	2 completion in 2021/22.	n/a	n/a

			Land South East Of Applewhite				1							1	
			House Finningham Road												
			Old Newton										As development has commenced on the dwelling(s)		
		Old Newton with	Stowmarket										before April 2021, it is reasonable to assume		
 DC/19/03135/RES	RES permission	Dagworth	Suffolk IP14 4EU	29/08/2019	2	1	0	1	1 0	0	0	0	1 completion in 2021/22.	n/a	n/a
			Land On The South Side Of										As development has commenced on the dwelling(s)		
DC/19/04954/RES	RES permission	Ringshall	Lower Farm Road Ringshall Suffolk	19/12/2019	2	1		1	1 0	0	0		before April 2021, it is reasonable to assume 1 completion in 2021/22.	n/a	n/a
 DC/15/04534/KL3	KL3 permission	Killgsilali	Land South Of Whistle	15/12/2015		1		-	1 0	0	0	0	1 completion in 2021/22.	II/a	liya
			Thwaite Road												
			Thorndon												
			Eye										As development has commenced on the dwelling(s)		
/		Th	Suffolk	0.5 /0.4 /0.0.4									before April 2021, it is reasonable to assume		
 M /4773/16/REM	RES permission	Thorndon	IP23 7JJ	26/01/2017	2	2	1	1	2 0	0	0	0	2 completion in 2021/22. As development has commenced on the dwelling(s)	n/a	n/a
			Land at Thwaite Road										before April 2021, it is reasonable to assume		
DC/17/02813/RES	RES permission	Thorndon	Thorndon	04/08/2017	1	1	0	1	1 0	0	0	0	1 completion in 2021/22.	n/a	n/a
	· ·												As development has commenced on the dwelling(s)	Ť	
			Land adjacent to The Barn										before April 2021, it is reasonable to assume		
 DC/17/04244/RES	RES permission	Elmswell	Grove Lane	11/10/2017	1	1	0	1	1 0	0	0	0	1 completion in 2021/22.	n/a	n/a
			Oaklands										As development has commenced on the dwelling(s) before April 2021, it is reasonable to assume		
DC/17/05519/REM	RES permission	Buxhall	Rattlesden Road	20/12/2017	1	1		1	1 0	0	0	0	1 completion in 2021/22.	n/a	n/a
 DC/ 17/ 03313/ INCINI	TES PETITISSION	30,,,,,,,,,	Charters Towers	20/12/2017	-		<u> </u>		1		0			.,, .	11/0
			Gallows Hill												
			Redgrave				1							1	
			Diss										As development has commenced on the dwelling(s)		
DC/40/04303/DEC	DEC noii	Bodon	Suffolk	20/05/2010	1	1		4	1		_		before April 2021, it is reasonable to assume	n/-	
 DC/18/01303/RES	RES permission	Redgrave	IP22 1RZ	30/05/2018	1	1	٠	1	1 0	U	0	U	1 completion in 2021/22. As development has commenced on the dwelling(s)	n/a	n/a
							1						before April 2021, it is reasonable to assume	1	
DC/18/02368/RES	RES permission	Stowupland	Land north of Gipping Road	30/08/2018	1	1	О	1	1 0	0	0	0	1 completion in 2021/22.	n/a	n/a
			Barnacre												
			Worlingworth Road										As development has commenced on the dwelling(s)		
DC/40/02244/252	DEC	l la share:	Horham	45 100 12212							_		before April 2021, it is reasonable to assume	- /-	
 DC/18/02811/RES	RES permission	Horham	IP21 5ER	15/08/2018	1	1	U	1	1 0	0	0	0	1 completion in 2021/22.	n/a	n/a
			Land Adjacent To Jafeica House												
			Earsham Street												
			Wingfield										As development has commenced on the dwelling(s)		
			Eye										before April 2021, it is reasonable to assume		
DC/18/04389/RES	RES permission	Wingfield	IP21 5RH	12/12/2018	1	1	0	1	1 0	0	0	0	1 completion in 2021/22.	n/a	n/a
			High Elm Bungalow												
			Crowfield Road Stonham Aspal												
			Stowmarket										As development has commenced on the dwelling(s)		
			Suffolk										before April 2021, it is reasonable to assume		
DC/18/04993/RES	RES permission	Stonham Aspal	IP14 6AW	04/01/2019	1	1	0	1	1 0	0	0	0	1 completion in 2021/22.	n/a	n/a
			Gosford House												
			Station Road												
			Finningham										As development has assessed as the development		
			Stowmarket Suffolk										As development has commenced on the dwelling(s) before April 2021, it is reasonable to assume		
DC/18/05257/RES	RES permission	Finningham	IP14 4TH	30/01/2019	1	1	0	1	1 0	0	0	0	1 completion in 2021/22.	n/a	n/a
 -, -, -,			Reed House	,,							Ŭ			1,-	.,, -
			The Knoll												
			Churchway												
			Redgrave										And the state of t		
	I		Diss Suffolk										As development has commenced on the dwelling(s) before April 2021, it is reasonable to assume		
				I		1	0	1	1 0	0	0	0	1 completion in 2021/22.	n/a	n/a
DC/19/01202/RES	RES permission	Redgrave	IP22 1RW	07/08/2019	11		~1					- V		1	11/ 0
 DC/19/01202/RES	RES permission	Redgrave	IP22 1RW (Phase 2b Only)	07/08/2019	1	1		-	1 0	U					
 DC/19/01202/RES	RES permission	Redgrave		07/08/2019	1										
DC/19/01202/RES	RES permission	Redgrave	(Phase 2b Only) Land South East Of Chapel Road	07/08/2019	1										
DC/19/01202/RES	RES permission	Redgrave	(Phase 2b Only) Land South East Of Chapel Road Old Newton	07/08/2019	1					U					
DC/19/01202/RES	RES permission		(Phase 2b Only) Land South East Of Chapel Road Old Newton Stowmarket	07/08/2019	1					· ·			As development has commenced on the dwelling(s)		
		Old Newton with	(Phase 2b Only) Land South East Of Chapel Road Old Newton Stowmarket Suffolk		1	1	0	1	1 0	0	0		before April 2021, it is reasonable to assume	n/a	n/a
DC/19/01202/RES DC/19/02613/RES	RES permission		(Phase 2b Only) Land South East Of Chapel Road Old Newton Stowmarket Suffolk IP14 4PP	12/07/2019	1	1	0	1	1 0	0	0	0		n/a	n/a
		Old Newton with	(Phase 2b Only) Land South East Of Chapel Road Old Newton Stowmarket Suffolk		1	1	0	1	1 0	0	0	0	before April 2021, it is reasonable to assume	n/a	n/a
DC/19/02613/RES	RES permission	Old Newton with Dagworth	(Phase 2b Only) Land South East Of Chapel Road Old Newton Stowmarket Suffolk IP14 4PP Land Rear Of Broland Garden House Lane Rickinghall Superior	12/07/2019	1	1	0	1	1 0	0	0	0	before April 2021, it is reasonable to assume completion in 2021/22. As development has commenced on the dwelling(s) before April 2021, it is reasonable to assume		n/a
		Old Newton with	(Phase 2b Only) Land South East Of Chapel Road Old Newton Stowmarket Suffolk IP14 4PP Land Rear Of Broland Garden House Lane Rickinghall Superior Suffolk		1	1	0	1	1 0	0	0	0	before April 2021, it is reasonable to assume completion in 2021/22. As development has commenced on the dwelling(s)	n/a n/a	n/a n/a
DC/19/02613/RES	RES permission	Old Newton with Dagworth	(Phase 2b Only) Land South East Of Chapel Road Old Newton Stowmarket Suffolk IP14 4PP Land Rear Of Broland Garden House Lane Rickinghall Superior Suffolk Balmedie House	12/07/2019	1	1	0	1	1 0	0	0	0	before April 2021, it is reasonable to assume completion in 2021/22. As development has commenced on the dwelling(s) before April 2021, it is reasonable to assume		
DC/19/02613/RES	RES permission	Old Newton with Dagworth	(Phase 2b Only) Land South East Of Chapel Road Old Newton Stowmarket Suffolk IP14 4PP Land Rear Of Broland Garden House Lane Rickinghall Superior Suffolk Balmedie House 2 Bear Meadow	12/07/2019	1	1	0	1	1 0	0	0	0	before April 2021, it is reasonable to assume completion in 2021/22. As development has commenced on the dwelling(s) before April 2021, it is reasonable to assume		
DC/19/02613/RES	RES permission	Old Newton with Dagworth	(Phase 2b Only) Land South East Of Chapel Road Old Newton Stowmarket Suffolk IP14 4PP Land Rear Of Broland Garden House Lane Rickinghall Superior Suffolk Balmedie House 2 Bear Meadow Beyton	12/07/2019	1	1	0	1	1 0	0	0	0	before April 2021, it is reasonable to assume completion in 2021/22. As development has commenced on the dwelling(s) before April 2021, it is reasonable to assume completion in 2021/22.		
DC/19/02613/RES	RES permission	Old Newton with Dagworth	(Phase 2b Only) Land South East Of Chapel Road Old Newton Stowmarket Suffolk IP14 4PP Land Rear Of Broland Garden House Lane Rickinghall Superior Suffolk Balmedie House 2 Bear Meadow Beyton Bury St Edmunds	12/07/2019	1	1	0	1	1 0	0	0	0	before April 2021, it is reasonable to assume completion in 2021/22. As development has commenced on the dwelling(s) before April 2021, it is reasonable to assume completion in 2021/22. As development has commenced on the dwelling(s)		
DC/19/02613/RES	RES permission	Old Newton with Dagworth	(Phase 2b Only) Land South East Of Chapel Road Old Newton Stowmarket Suffolk IP14 4PP Land Rear Of Broland Garden House Lane Rickinghall Superior Suffolk Balmedie House 2 Bear Meadow Beyton	12/07/2019	1 1	1 1	0	1	1 0	0	0	0	before April 2021, it is reasonable to assume completion in 2021/22. As development has commenced on the dwelling(s) before April 2021, it is reasonable to assume completion in 2021/22.		
DC/19/02613/RES DC/19/02852/RES	RES permission RES permission	Old Newton with Dagworth Rickinghall	(Phase 2b Only) Land South East Of Chapel Road Old Newton Stowmarket Suffolk IP14 4PP Land Rear Of Broland Garden House Lane Rickinghall Superior Suffolk Balmedie House 2 Bear Meadow Beyton Bury St Edmunds Suffolk IP30 9HS Land To	12/07/2019 06/08/2019	1 1 1	1	0	1	1 0	0	0	0	before April 2021, it is reasonable to assume completion in 2021/22. As development has commenced on the dwelling(s) before April 2021, it is reasonable to assume completion in 2021/22. As development has commenced on the dwelling(s) before April 2021, it is reasonable to assume	n/a	n/a
DC/19/02613/RES DC/19/02852/RES	RES permission RES permission	Old Newton with Dagworth Rickinghall	(Phase 2b Only) Land South East Of Chapel Road Old Newton Stowmarket Suffolk IP14 4PP Land Rear Of Broland Garden House Lane Rickinghall Superior Suffolk Balmedie House 2 Bear Meadow Beyton Bury St Edmunds Suffolk IP30 9HS Land To The East Of	12/07/2019 06/08/2019	1	1	0	1 1	1 0	0	0	0	before April 2021, it is reasonable to assume completion in 2021/22. As development has commenced on the dwelling(s) before April 2021, it is reasonable to assume completion in 2021/22. As development has commenced on the dwelling(s) before April 2021, it is reasonable to assume completion in 2021/22.	n/a	n/a
DC/19/02613/RES DC/19/02852/RES	RES permission RES permission	Old Newton with Dagworth Rickinghall	(Phase 2b Only) Land South East Of Chapel Road Old Newton Stowmarket Suffolk IP14 4PP Land Rear Of Broland Garden House Lane Rickinghall Superior Suffolk Balmedie House 2 Bear Meadow Beyton Bury St Edmunds Suffolk IP30 9HS Land To	12/07/2019 06/08/2019	1	1	0	1 1	1 0	0	0	0	before April 2021, it is reasonable to assume completion in 2021/22. As development has commenced on the dwelling(s) before April 2021, it is reasonable to assume completion in 2021/22. As development has commenced on the dwelling(s) before April 2021, it is reasonable to assume	n/a	n/a

	T			l												
				Land At Grange Farm Green Road										As development has commenced on the dwelling(s)		
				Woolpit										before April 2021, it is reasonable to assume		
~	DC/19/03971/RES	RES permission	Woolpit	IP30 9RG 3 Danescourt Avenue	24/09/2019	1	1	0	1	1	0 0	C	0	1 completion in 2021/22.	n/a	n/a
				Stowmarket										As development has commenced on the dwelling(s)		
	DC /20 /04 700 /DEC	DEC	Second st	Suffolk	40/05/2020									before April 2021, it is reasonable to assume		. 1.
~	DC/20/01708/RES	RES permission	Stowmarket	IP14 1QL Land South Of	10/06/2020	1	. 1	0	1	1	0 0	(0	1 completion in 2021/22.	n/a	n/a
				Barrells Road										As development has commenced on the dwelling(s)		
_	DC/20/01802/RES	DEC normission	Thurston	Thurston Suffolk	31/07/2020	1			1	1		,		before April 2021, it is reasonable to assume 1 completion in 2021/22.	2/2	n/a
	DC/20/01802/RES	RES permission	murston	Land South Of	31/07/2020	1	1	0	1	1	0 0		0	1 completion in 2021/22.	n/a	n/a
				Barrells Road										As development has commenced on the dwelling(s)		
~	DC/20/01803/RES	RES permission	Thurston	Thurston Suffolk	31/07/2020	1	1		1	1	0 0	,	0	before April 2021, it is reasonable to assume 1 completion in 2021/22.	n/a	n/a
	3 0, 20, 0 2000, 1120	nes permission	- Indistan	Land South Of	32/01/2020		_		-	1				2 completion in 2021/22	1.70	1,70
				Barrells Road Thurston										As development has commenced on the dwelling(s)		
~	DC/20/02236/RES	RES permission	Thurston	Suffolk	03/08/2020	1	1	0	1	1	0 0		0	before April 2021, it is reasonable to assume 1 completion in 2021/22.	n/a	n/a
				Land South Of												
				Barrells Road Thurston										As development has commenced on the dwelling(s) before April 2021, it is reasonable to assume		
~	DC/20/02237/RES	RES permission	Thurston	Suffolk	03/08/2020	1	. 1	0	1	1	0 0	C	0	1 completion in 2021/22.	n/a	n/a
				Land Adianash 1 Shara Cathanas												
				Land Adjacent 1 Stone Cottages Creeting Hills												
				Creeting St Mary												
				Ipswich Suffolk										As development has commenced on the dwelling(s) before April 2021, it is reasonable to assume		
~	DC/20/03517/RES	RES permission	Creeting St Mary	IP6 8PZ	13/10/2020	1	1	0	1	1	0 0		0	1 completion in 2021/22.	n/a	n/a
				Level Adi 42 Kendan Callera												
				Land Adj 13 Kerrison Cottages Stoke Road												
				Thorndon												
				Eye Suffolk										As development has commenced on the dwelling(s)		
~	DC/20/03966/RES	RES permission	Thorndon	IP23 7JG	23/10/2020	1	1	0	1	1	0 0		0	before April 2021, it is reasonable to assume 1 completion in 2021/22.	n/a	n/a
				Land South Of												
				Barrells Road Thurston										As development has commenced on the dwelling(s) before April 2021, it is reasonable to assume		
~	DC/20/04532/RES	RES permission	Thurston	Suffolk	08/12/2020	1	1	0	1	1	0 0	C	0	1 completion in 2021/22.	n/a	n/a
				Land South Of GTD										As dead on the second and the deallies (a)		
				Barrells Road Thurston										As development has commenced on the dwelling(s) before April 2021, it is reasonable to assume		
~	DC/20/05105/RES	RES permission	Thurston	Suffolk	07/01/2020	1	. 1	0	1	1	0 0	C	0	1 completion in 2021/22.	n/a	n/a
				Land East Of Moss Chase Ashfield Road										As development has commenced on the dwelling(s)		
				Norton										before April 2021, it is reasonable to assume		
~	DC/20/05229/RES	RES permission	Norton	Suffolk	05/01/2021	1	1	0	1	1	0 0	C	0	1 completion in 2021/22.	n/a	n/a
				Land South Of Ashdown Haughley Green												
				Haughley												
				Stowmarket										As development has commenced on the dwelling(s)		
~	DC/20/05937/RES	RES permission	Haughley	Suffolk IP14 3RR	24/02/2021	1	1	0	1	1	0 0		0	before April 2021, it is reasonable to assume 1 completion in 2021/22.	n/a	n/a
				Land at Lower Farm Road	= 1, 12, 111				-						1,72	.,, -
				Lower Farm Road										As development has commenced on the dwelling(s)		
~	M /0434/17/REM	RES permission	Ringshall	Ringshall IP14 2JE	06/04/2017	1	1	0	1	1	0 0	C	0	before April 2021, it is reasonable to assume completion in 2021/22.	n/a	n/a
				Site north of Trowel & Hammer										As development has commenced on the dwelling(s)		
~	M /1109/17/REM	RES permission	Cotton	Inn Mill Road	11/05/2017	1	1		1	1	0 0		0	before April 2021, it is reasonable to assume 1 completion in 2021/22.	n/a	n/a
	, ====, =, ,				22,00,201				-					As development has commenced on the dwelling(s)	7-	.,,-
_	NA /2042/46/PERA	DEC norminals	Mollis	White House Farm	12/10/2015					1	0			before April 2021, it is reasonable to assume	2/2	n/a
	M /2843/16/REM	RES permission	Mellis	The Common	13/10/2016	1	1	0	1	1	0 0		U	1 completion in 2021/22. As development has commenced on the dwelling(s)	n/a	n/a
				The Laurels										before April 2021, it is reasonable to assume		
~ ermitted Development	M /4617/16/REM	RES permission	Creeting St Mary	Flordon Road	26/04/2017	1	1	0	1	1	0 0	C	0	1 completion in 2021/22.	n/a	n/a
conneces Development				Rushbrook House												
				Paper Mill Lane										As development has commenced on the dwelling(s)		
~	DC/17/04304/PRN	Prior Approval (Office)	Bramford	Bramford IP8 4DE	19/10/2017	6	2	٥	2	2	0 0		0	before April 2021, it is reasonable to assume 2 completion in 2021/22.	n/a	n/a
	, , , , , , , , , , , , , , , , , , , ,	, , , , , , , , , , , , , , , , , , , ,		Agricultural Building At Leedes	-, -,/										Ì	-
				Farm Bulls Road												
				Hemingstone												
				Ipswich										As development has commenced on the dwelling(s)		
~	DC/20/00647/AGDW	Prior Approval (Agri)	Hemingstone	Suffolk IP6 9RF	30/03/2020	1		3	1	4	0 0		0	before April 2021, it is reasonable to assume 4 completion in 2021/22.	n/a	n/a
	35,25,0007/A0DW			Bridge House Barns	30,03,2020		-		-		0		0		7.7.0	.,, =
				Ling Road										As development has commenced on the dwelling(s)		
~	DC/19/01420/ADGW	Prior Approval (Agri)	Elmswell	Palgrave Suffolk	14/05/2019	2	1	٥	1	1	0 0		0	before April 2021, it is reasonable to assume 1 completion in 2021/22.	n/a	n/a
	20, 20, 01720/ADGW	1	12	1	2-7 03/2013		1	<u> </u>		-	- U		V	1 00 mpresson 2021/22.	1, ~	1.7~

	1	T	Ashes Farm	T									1	<u> </u>
			Newton Road											
			Stowmarket									As development has commenced on the dwelling(s)		
			Suffolk									before April 2021, it is reasonable to assume		
DC/20/01832/AGDW	Prior Approval (Agri)	Stowmarket	IP14 5AD	07/07/2020	2	2	0	2 2	0	0	0 0	2 completion in 2021/22.	n/a	n/a
			High Town Farm, Rear of The									As development has commenced on the dwelling(s)		
			Balance									before April 2021, it is reasonable to assume		
M /1648/16/PRN	Prior Approval (Agri)	Rattlesden	High Town Green	11/08/2016	2	2	1	1 2	0	0	0 0	2 completion in 2021/22.	n/a	n/a
			515									As development has commenced on the dwelling(s)		
DC/17/02241/PRN	Daine Americal (Amri)	Mendlesham	Elms Farm Old Station Road	14/07/2017	1							before April 2021, it is reasonable to assume 1 completion in 2021/22.		-/-
DC/17/02241/PKN	Prior Approval (Agri)	Ivienulestiaiti	The Barn	14/07/2017	1	1	0	1 1	U	- 0	0 0	1 completion in 2021/22.	n/a	n/a
			Lodge Farm									As development has commenced on the dwelling(s)		
			Mill Road									before April 2021, it is reasonable to assume		
DC/17/02845/PRN	Prior Approval (Agri)	Botesdale	IP22 1LG	03/08/2017	1	1	0	1 1	0	О	0 0	1 completion in 2021/22.	n/a	n/a
, , , ,	11 (0)											As development has commenced on the dwelling(s)	T .	
			Chestnut Tree Farm									before April 2021, it is reasonable to assume		
DC/17/04774/PRN	Prior Approval (Agri)	Laxfield	Framlingham Road	13/11/2017	1	1	0	1 1	0	0	0 0	1 completion in 2021/22.	n/a	n/a
			The Granary									As development has commenced on the dwelling(s)		
		I	Fellows Farm									before April 2021, it is reasonable to assume	١,	<i> </i>
DC/17/05739/PRN	Prior Approval (Agri)	Gosbeck	Kings Lane	26/01/2018	1	1	0	1 1	0	0	0 0	1 completion in 2021/22.	n/a	n/a
			Home Farm Barns									As development has commenced on the dwelling(s) before April 2021, it is reasonable to assume		
DC/17/06020/PRN	Prior Approval (Agri)	Wyverstone	Mill Road	06/03/2018	1	1		1 1	0	0		1 completion in 2021/22.	n/a	n/a
50, 2., 00020, 1111	ο. πρρισται (πειι)	,	Barn At Storeys Lane	55,55,2010	-		1	1	<u> </u>	1	<u> </u>	Trompiction in EULI/EL	,	11/3
			Fressingfield									As development has commenced on the dwelling(s)		
			Suffolk									before April 2021, it is reasonable to assume		
 DC/18/00901/AGDW	Prior Approval (Agri)	Fressingfield	IP21 5SY	01/05/2018	1	1	0	1 1	0	0	0 0	1 completion in 2021/22.	n/a	n/a
			Fellowes Farm											
			Kings Lane											
			Gosbeck											
			lpswich									As development has commenced on the dwelling(s)		
DC/18/02220/4 CDV	Drior Approval (4 : 4)	Goshosk	Suffolk IP6 9TS	26/07/2010	1	1		1		0		before April 2021, it is reasonable to assume	n/a	2/5
DC/18/02339/AGDW	Prior Approval (Agri)	Gosbeck	Grove Farm	26/07/2018	1	1	U	1 1	U	U	0 0	1 completion in 2021/22.	n/a	n/a
			Shop Street									As development has commenced on the dwelling(s)		
			Worlingworth									before April 2021, it is reasonable to assume		
DC/18/04364/AGDW	Prior Approval (Agri)	Worlingworth	IP13 7HX	30/11/2018	1	1	0	1 1	0	0	0 0	1 completion in 2021/22.	n/a	n/a
., .,			West Street Farm	, ,									1	1
			Ixworth Road									As development has commenced on the dwelling(s)		
			Walsham Le Willows									before April 2021, it is reasonable to assume		
DC/18/04417/AGDW	Prior Approval (Agri)	Walsham le Willow		28/11/2018	1	1	0	1 1	0	0	0 0	1 completion in 2021/22.	n/a	n/a
			Home Farm											
			Eye Road											
			Hoxne									As development has sommer and another development		
			Eye Suffolk									As development has commenced on the dwelling(s) before April 2021, it is reasonable to assume		
DC/19/00425/AGDW	Prior Approval (Agri)	Hoxne	IP21 5BA	21/03/2019	1	1	0	1 1	0	0	0	1 completion in 2021/22.	n/a	n/a
DC/ 13/00423/AGDW	or Approval (Agri)	TIONIC	Nissen Hut Two	21/03/2013	1	1	1	1	0	3	9	110011piction in 2021/22.	11/4	11/ 0
			Lodge Farm											
			The Common											
			Botesdale									As development has commenced on the dwelling(s)		
			Suffolk									before April 2021, it is reasonable to assume		
DC/19/01054/AGDW	Prior Approval (Agri)	Botesdale	IP22 1LG	07/10/2019	1	1	0	1 1	0	0	0 0	1 completion in 2021/22.	n/a	n/a
			Barn 1 - Bridge House Barn											
			Denmark Bridge											
			Palgrave									As development has commenced on the dwelling(s)		
DC/19/05134/ADGW	Prior Approval (Agri)	Palgrave	Suffolk IP22 1AA	02/01/2020	1	1		1	0	0	0	before April 2021, it is reasonable to assume 1 completion in 2021/22.	n/a	n/a
 DC/13/03134/ADGW	Prior Approval (Agri)	Palgrave	Huggins Farm	02/01/2020	1	1	4	1	U	U	U U	Trompletion iii 2021/22.	11/d	11/ d
			Huggins Lane											
			Stoke Ash											
			Eye									As development has commenced on the dwelling(s)		
			Suffolk									before April 2021, it is reasonable to assume		
 DC/20/00599/AGDW	Prior Approval (Agri)	Stoke Ash	IP23 7ER	06/04/2020	1	1	0	1 1	0	0	0 0	1 completion in 2021/22.	n/a	n/a
			The Dutch Barn											
			Bakers Lane											
			Debenham									As development has commenced on the dwelling(s)		
DC/20/00004 / : 22 · · ·	Daise Assess of the P	Dahastas	Suffolk	25 (02 (2222	1	1						before April 2021, it is reasonable to assume	- Ic	.,
DC/20/00691/AGDW	Prior Approval (Agri)	Debenham	IP14 6BS	25/03/2020	1	1	U	1 1	0	0	0 0	1 completion in 2021/22.	n/a	n/a
			White House Farm									As development has commenced on the dwelling(s) before April 2021, it is reasonable to assume		
M /0393/17/PRN	Prior Approval (Agri)	Henley	Ashbocking Road	09/05/2017	1	1	٥	1 1	0	0	0	1 completion in 2021/22.	n/a	n/a
IVI / 0333/11/FRIN	i iioi Approvai (Agri)	Trefficy	The Barn	03/03/2017	1	1	1	1	U	0	9	As development has commenced on the dwelling(s)	11/0	11/ 0
			Osier Farm									before April 2021, it is reasonable to assume		
M /0447/15/PRN	Prior Approval (Agri)	Creeting St Mary	The Lords Highway	07/04/2015	1	1	0	1 1	0	0	0 0	1 completion in 2021/22.	n/a	n/a
, , ==,				. , . ,								As development has commenced on the dwelling(s)	1	
			Debenham Hall									before April 2021, it is reasonable to assume		
 M /2671/16/PRN	Prior Approval (Agri)	Debenham	Gracechurch Street	20/09/2016	1	1	0	1 1	0	0	0 0	1 completion in 2021/22.	n/a	n/a
			Land to the rear of 1 Red									As development has commenced on the dwelling(s)		
	1	1	Houses	I			- 1					before April 2021, it is reasonable to assume	1	ı
M /4968/16/PRN	Prior Approval (Agri)	Creeting St Mary	All Saints Road	04/05/2017			1					1 completion in 2021/22.	n/a	l l

Local Plan Allocation Ref	PP Reference	Planning	Parish	Site Address	Date of	Dwellings	Net	2024/22	2022/22	2022/24	2024/25	2025/26	Tatal	Court ille Assessment of Politicarchille	Canalysian	Dueferme Debum 2
/ EC Ref ine permission		Permission			Approval	Approved	Dwellings	2021/22	2022/23	2023/24	2024/25	2025/26	Total	Council's Assessment of Deliverability	Conclusion	Proforma Return?
														Site had a proforma in the previous assessment, but to date one has not been submitted This is part of a wider devleopment that has already commneced (175 units [Phase 2a] ref. DC/18/03111). Clearly there has been some delay in bringing the wider site forward comparing plot starts with the previous position. Notwithstanding, reserved matters for Phase 2b (100 units) have recently been approved - ref. DC/20/05912.		
				Land North Of Chilton Leys Chilton Leys										Timing of remaining RM's for next phases assumed to come forward following Phases 2a and 2b. Combined delviery of these phases totals 68 dpa (i.e. the Start to Finish average for a site of this size). Delviery in 2025/26 assumed to be 25 units. Combined with delivery of Phase 2a and 2b in year 5 totals the 68 dpa average assumed.		
~	M /5007/16/OUT	OUT permission	Stowmarket	Stowmarket	05/07/2018	325	325	6) (0)	0 2	5	25	Deliverable	No
				Land Off Bury Road The Street Woolpit										RM application for all 300 units was submitted prior to the base date (ref. 21/01132). This is awaiting determination. Taking a conservative assumption that permission is granted at the next financial year (01/04/2022), median-lead in times (2) have been applied from this. This delivery schedule aligns with developers expectations. However, they assume 50dp:		
~	DC/18/04247/OUT	OUT permission	Woolpit	IP30 9SA	21/08/2020	300	300	0) (17	3	3 3	3	83 from a single outlet. To be conservative, median rates applied.	Deliverable	Yes - M3
														Proforma recieved. RM application for all 138 units was submitted prior to the base date (ref. 21/00609). This is awaiting determination. As per the proforma a revised set of drawings is being submitted with an aim to be taken to committee in November 2021.		
LA109	M /3563/15/OUT	OUT permission	Eye	Land South of Eye Airfield Castleton Way	27/03/2018	280	280) () () 17	7 3	3 3	3	Taking a conservative assumption that permission is granted at the next financial year (01/04/2022), median-lead in times (2) have been applied from this; more conservative than the developers proposed timeline.	Deliverable	Yes - M17
				Land South West Of Beyton Road Thurston										RM application for all 210 units was submitted prior to the base date (ref. 20/05894). This is awaiting determination and was reliant on highways upgrades to be approved by West Suffolk (which has now occured, after the base date). Various applications to discharge planning conditions were submitted and some approved at the base date. Taking a very conservative assumption that a formal permission is granted in the next		
~	DC/19/03486/OUT	OUT permission	Thurston	Suffolk	23/12/2020	210	210) () (17	3	3 3	3	83 financial year (01/04/2022), median-lead in times (2) have been applied from this.	Deliverable	Yes - M5
				Land East Of The Street And Loraine Way Bramford										No proforma has been submitted. However, an RM application for all 190 units was submitted prior to the base date (ref. 21/01220). This is awaiting determination. Application being taken to September committee.		
~	DC/18/00233/OUT	OUT permission	Bramford	Ipswich IP8 4NS	09/07/2019	190	190) (17	3	3 3	3	Taking a conservative assumption that permission is granted at the next financial year 83 (01/04/2022), median-lead in times (2) have been applied from this.	Deliverable	No
~	M /5070/16/OUT	OUT permission	Thurston	Land on the North side of Norton Road	29/03/2018	113	113) 12	, ,	3 3	3	No proforma has been submitted. However, phase 1 has RM (ref. DC/19/01602) which has commenced. There are 113 units outstanding with outline permission. Taking a conservative assumption that permission is granted at the next financial year (01/04/2022), median-lead in times (2) have been applied from this, but take into consideration the maximum build rate for this application and the commenced RM wher combined (i.e. only 12 can be delivered in 2023/24 as 21 would be delivered under the 78 commenced RM).	Deliverable	No
	101/3070/10/001	COT PETITIOSION	That ston	Land To The North Of	23/03/2010	113	110			1		3	<u> </u>	No proforma has been submitted. However, an RM application for all 81 units was	Deliverable	110
~	DC/17/05423/OUT	OUT permission	Bacton	Church Road Bacton Suffolk	30/07/2019	81	81	. () () 29	3	2 2	0	submitted prior to the base date (ref. 21/01930) (albeit validated after the base date). These detailed have since been approved on 20/08/21 - median-lead in times (2) and median build rates have been applied from this.	Deliverable	No
				Gipping Road Stowupland Stowmarket										No proforma has been submitted. However, an RM application for all 80 units was submitted prior to the base date (ref. 21/00946). These detailed have since been approved on 12/05/21 - median-lead in times (2) and median build rates have been		
~	DC/20/01435/OUT	OUT permission	Stowupland	Suffolk	09/10/2020	80	80) (ϵ	32	2 3	2 1	0	80 applied from this.	Deliverable	No
~	DC/17/02760/OUT	OUT permission	Botesdale	Land South of Diss Road Street Botesdale IP22 1DA Land To The South Of New	03/07/2018	69	69) () () 10) 3	2 2	7	No proforma has been submitted. However, an RM application for all 69 units was submitted prior to the base date (ref. 20/03098). This is awaiting determination. Taking conservative assumption that permission is granted at the next financial year 69 (01/04/2022), median-lead in times (2) have been applied from this.	a Deliverable	No
~	DC/19/00022/OUT	OUT permission	Stradbroke	Street Stradbroke Suffolk	16/08/2019	60	60			22	,	Q.	0	No proforma has been submitted. However, an RM application for all 60 units was submitted prior to the base date (ref. 20/05917). These detailed have since been approved on 19/07/21 - median-lead in times (2) and median build rates have been 60 applied from this.	Deliverable	No
	0-(13/00022/001	OUT PETHISSION	Straubluke	Land To The East Of	10/00/2019	60	60			32	2		V	No proforma has been submitted. However, an RM application for all 51 units was submitted prior to the base date (ref. 21/00641). This is awaiting determination. Officers assuming October committee.		INU
~	DC/18/00723/OUT	OUT permission	Bacton	Turkeyhall Lane And To The North Of North Close Bacton	03/07/2018	51	51	1 () () 10) 3	2	9	Taking a conservative assumption that permission is granted at the next financial year 51 (01/04/2022), median-lead in times (2) have been applied from this.	Deliverable	No

				ILand North Of The Broadway									INO proforma has been submitted. However, an RM application for all 33 units was		
				The Broadway									submitted prior to the base date (ref. 20/04785). These detailed have since been		
				Badwell Ash									approved on 09/08/21 - median-lead in times (2) and median build rates have been		
~	DC/18/02577/OUT	OUT permission	Badwell Ash	Suffolk IP31 3DR	07/08/2019	33	33	0	0	12	13	8		Deliverable	No
	29/19/02377/001	CO : permission	Dad Well 7 IST	54.16.11.11.52.55.11	07/00/2023	- 55							No proforma has been submitted. However, an RM application for all 26 units was	Jenre audie	
													submitted prior to the base date (ref. 21/00755). These detailed have since been		
				Land to South of shop street,									approved on 16/06/21 - median-lead in times (2) and median build rates have been		
~	DC/17/04689/OUT	OUT permission	Worlingworth	WORLINGWORTH . IP13 7HX	02/07/2018	26	26	0	1	13	12	0		Deliverable	No
	26/17/04003/001	o o i permission	Worming Workin	110112111011111111111111111111111111111	02/07/2010	20				10			No proforma has been submitted. However, an RM application for all 20 units was	Jenre auto	
													submitted prior to the base date (ref. 21/01457). This is awaiting determination. Planning		
				Land North Of									officers assuming October committee.		
				Pesthouse Lane											
				Barham									Taking a conservative assumption that permission is granted at the next financial year		
~	0085/17/OUT	OUT permission	Barham	Suffolk	29/11/2019	20	20	0	0	4	13	3		Deliverable	No
	0003,17,00.	- Portinguis		Land Adjacent To	23/11/2013							-	= (, -, -,, ,,,		
				Clarice House									No proforma has been submitted. However, an RM application <u>for the first 7 units</u> was		
				Leisure Club									submitted prior to the base date (ref. 21/01564). This is awaiting determination. Taking a		
				Bramford Road									conservative assumption that permission is granted at the next financial year		
~	DC/19/00870/OUT	OUT permission	Bramford	Bramford	02/10/2019	14	14	0	0	4	3	0	7 (01/04/2022), median-lead in times (2) have been applied from this.	Deliverable	No
				Land At Bullocks Farm									No proforma has been submitted. However, an RM application for all 10 units was		
				Earlsford Road									submitted prior to the base date (ref. 20/05508). This is awaiting determination. Taking a		
				Mellis									conservative assumption that permission is granted at the next financial year		
~	DC/19/01650/OUT	OUT permission	Mellis	Suffolk	20/06/2019	10	10	0	0	4	6	0	10 (01/04/2022), median-lead in times (2) have been applied from this.	Deliverable	No
		N/A											0		
Plan Allocations															
		N/A											0		

Category A: Not Commenced

Local Plan Allocation Re	ef PP Reference	Planning Permission	Parish	Site Address	Date of	Dwellings	Net									
/ EC Ref		. 0			Approval	Approved	Dwellings	2021/22	2022/23	2023/24	2024/25	2025/26	Total	Council's Assessment of Deliverability	Conclusion	Proforma Return?
lanning permission								ı	1	I	I	1		Madian land in times (2) and build notes have	1	
				Stowmarket								1		Median lead-in times (2) and build-rates have		
				Middle School								1		been applied. No further applications have been made in relation to the site.		
				Walnut Tree Walk								1		made in relation to the site.		
				Stowmarket								1				
LA037	DC/19/02484/FUL	FUL permission	Stowmarket	IP14 1JP	26/08/2020	38	38	, ا	12	13	1	3 0	3	3	Deliverable	No
LAU57	DC/13/02464/10L	FOL PETITISSION	Stowmarket	Former Paddock	20/06/2020	30	30	•	12	1	1	3 0	3	Median lead-in times (2) and build-rates have	Deliverable	INO
LA021	DC/20/01537/FUL	FUL permission	Eye	House Care Home	30/07/2020	16	16		13		3	0 0	1	been applied.	Deliverable	No
L 1021	00/20/01337/102	1 or bermission	270	Green Farm	30/07/2020		10	<u> </u>	1			-	_	Median lead-in times (2) and build-rates have	Denverable	110
LS01. 48	DC/17/06190/FUL	FUL permission	Framsden	Wickham Road	11/12/2019	14	14	5	ا ا	ا ا		0 0	1	been applied.	Deliverable	No
1301. 10	3 0/ 1// 00130/ 1 01	. oz permission		Land At The	11/12/2010			<u> </u>		1		1	_	Median lead-in times (2) and build-rates have	20	1.0
LS01. 35	DC/17/04849/FUL	FUL permission	Badwell Ash	Broadway	25/05/2018	13	13	13	: l			0 0	1	been applied.	Deliverable	No
		Г С С Р С С С С С С С С С С С С С С С С		Land To								1	_	Median lead-in times (2) and build-rates have		
LS01. 57	DC/19/00156/FUL	FUL permission	Laxfield	The East Of	18/10/2019	13	13	10) 3	3 (0 0	1	B been applied.	Deliverable	No
rved Matters																
				Land West Of Old							Τ			Median lead-in times (2) and build-rates have		
				Norwich Road										been applied. A proforma was received from		
				Whitton										Bellway, but the build rates assumed were higher		
				Ipswich										than the local averages without specific		
LA102	DC/20/03704/RES	RES permission	Whitton	IP1 6LQ	19/02/2021	190	190	(17	33	3 3	3 33	11	iustification. As such no changes have been made.	Deliverable	Yes - M6
														Tubernout in the state of the s		
														Phase 2b of Chilton Leys. (Outline - ref. 5007/16).		
														DOC application relating to the outline permission		
				Northfield View										granted April 2021 (Archaeology). Assumed to		
				Phase 2B										deliver in conjuction with Phase 2a. Combined		
				Fuller Way										would lead to an output of 68 dpa max; i.e.		
				Stowmarket										average for a site of this size (600 units) in Start to		
~	DC/20/05912/RES	RES permission	Stowmarket	Suffolk	31/03/2021	100	100		14	2/	1 2	1 10	10	Finish.	Deliverable	No
	DC/20/03312/RE3	KL3 PETTIISSIOTI		Land West Of	31/03/2021	100	100		1	, 3-	1 3	- 10	10	Median lead-in times (2) and build-rates have	Deliverable	110
~	DC/18/05397/RES	RES permission	1	Farriers Road	13/06/2019	90	90	27	37) 26	5	0	۵	been applied. Application for confirmation of	Deliverable	No
	DC/10/03337/1123	INES PETITISSION	COITIDS		13/00/2013	30	30	32	. 32		1	0	,	Median lead-in times (2) and build-rates have	Deliverable	NO
~	DC/19/02542/RES	DECii	Dacton	Wyverstone Road	10/02/2020	٠,	CA	1/		1.				been applied. Number of conditions relating to	Deliverable	No
	DC/19/02542/RES	RES permission	Bacton	Bacton	10/02/2020	64	64	14	52	10	9	0 0	0		Deliverable	INU
				Of									_	Median lead-in times (2) and build-rates have	l	
~	DC/19/05316/RES	RES permission	Stowupland	Thorney Green	28/05/2020	58	58		32	2 21	1	0 0	5	been applied. Various applications to discharge	Deliverable	No
	DO /40 /05 C40 /D5C			J Breheny	00/00/00/0								_	Median lead-in times (2) and build-rates have		l
~	DC/18/05612/RES	RES permission	Creeting St Mary	Contractors Ltd	08/08/2019	52	52	30	22	4	7	0 0	5	been applied. Some outline conditions have been	Deliverable	No
	DC /40 /022C2 /DEC	DECii	No edleres Nasales	Land	00/44/2040	27	27							Median lead-in times (2) and build-rates have	Dalling makela	N.
-	DC/19/02363/RES	RES permission	Needham Market	Hill House Lane Land To North	08/11/2019	37	37	5	15	13	3	2 0	3	респ аррпеа.	Deliverable	No
~	DC /40 /050 40 /DEC	RES permission	Mandlashan	West Of	21/10/2020	28	20	l ,	10	13	,	۔ ا	١ ,	Median lead-in times (2) and build-rates have	Deliverable	No
-	DC/19/05949/RES	RES permission	Mendlesham	Land At Warren	21/10/2020	28	28	-	10	13	3	5 0		B been applied.	Deliverable	INO
1501 36	DC/20/02614/RES	RES permission	Badwell Ash	Farm	10/12/2020	21	21	,		1-	,		١ ,	Median lead-in times (2) and build-rates have	Deliverable	No
LS01. 36	DC/20/02014/RE3	KES PETITISSION		By-pass Nurseries	10/12/2020	21	21		' '	13	9	0 0		Median lead-in times (2) and build-rates have	Deliverable	No
~	DC/18/04695/RES	RES permission	Bramford	Bramford Road	19/02/2020	20	20		12	,		0	,	been applied.	Deliverable	No
	DC/10/04093/NE3	KES PETITISSION	Diaiiioiu	Land to the rear of	19/02/2020	20	20		13	2	4	0 0		Median lead-in times (2) and build-rates have	Deliverable	INO
~	DC/20/05751	RES permission	Rickinghall	Willowmere	12/03/2021	10	10	,				0	1	been applied.	Deliverable	No
itted Development	DC/20/03731	KES PETITISSION	Nickingilali	Willowillere	12/03/2021	10	10	(2)	0	1	been applied.	Deliverable	INO
nted Development	~	~	~	~	~	~	~		,		_	~ ~		1~	~	~
Eull Diapping pagesiasis a																
Full Planning permission				Railway Tavern										Assumed development will assume as in all		
~	DC/18/02259/FUL	EIII pormission	1	School Road	17/01/2019	_	^	,				0		Assumed development will commence in the next	n/a	n/a
	DC/18/02259/FUL	FUL permission		Land West Of	17/01/2019	9	9		<u>'</u>	, (<u> </u>	0 0		financial year with completions following in	II/a	II/a
1001 71	DC/10/05200/5111	FIII normission		I I	25/00/2010	١ ,	_			,				Assumed development will commence in the next	2/2	2/2
LS01.71	DC/18/05289/FUL	FUL permission	Redgrave	Hall Lane, Beyton Nurseries	25/09/2019	9	9	H (, ,	, (0		financial year with completions following in	n/a	n/a
_	DC/19/02829/FUL	FUL permission	Beyton	Tostock Road	07/08/2019	_	0	,						Assumed development will commence in the next	n/a	n/a
	DC/ 13/07073/LOF	I OF her Hilpsion	Wetheringsett cum		07/00/2019	- 9	9		1		1	0		financial year with completions following in		11/4
LS01.83	DC/20/00324/FUL	FUL permission	1	Norwich Road	06/10/2020	_	0					0		Assumed development will commence in the next	n/a	n/a
1301.03	DC/20/00324/FUL	I OF her Hilpsion	PLOCKIOLO	Land North East Of	00/10/2020	- 9	9		9					financial year with completions following in		11/ a
~	DC/20/00674/FUL	EIII parmission	Claydon	Exeter Road	05/11/2020	_	_	,						Assumed development will commence in the next	n/a	n/a
	DC/20/000/4/FUL	FUL permission	CiayuUII	Land At Common	03/11/2020	9	9		1	1	1	0		financial year with completions following in		11/a
~	DC/20/05106/FUL	FUL permission	Norton	Corner	20/01/2021	_	0	,						Assumed development will commence in the next	n/a	n/a
	DC/20/03100/FUL	I OF her Hilpsion	INOLIOIT	Land Adjacent To	20/01/2021	<u> </u>	9		1			0		financial year with completions following in	11/4	11/4
LS01.81	DC/17/04520/FUL	FUL permission	Wattisfield	The Old School	05/07/2018	0	0	,				0		Assumed development will commence in the next	n/a	n/a
LJU1.01	DC/11/04320/FUL	I OF her Hilpsion	vvacusiieiu	Land To The West	03/07/2018	*	8		1	,				If financial year with completions following in Assumed development will commence in the next	11/4	11/ a
LS01.69	DC/18/02258/FUL	FUL permission	Rattlesden	Of 10	19/12/2018		0					0		I financial year with completions following in	n/a	n/a
1301.03	DC/ 10/02230/10L	I or hermission	matticadell	0.10	13/12/2010	°	0			1	1	<u>-1</u>		Amancial Acat with combletions tollowing IU	Ι 11/α	11/0

	DC /20 /02 452 /51 II	ELU accessionio	Do down	The Grange	20/40/2020				_			Assumed development will commence in the next	- 1-	/-
	DC/20/03453/FUL	FUL permission	Redgrave	Hinderclay Road Battisford Hall	28/10/2020	8	/	0	/	0	0 0	7 financial year with completions following in	n/a	n/a
	DC/18/03787/FUL	FUL permission	Battisford	Barns	30/03/2021	5	5	0	5	0	0	Assumed development will commence in the next 5 financial year with completions following in	n/a	n/a
	DC/10/03/07/10L	TOL permission	Dattisioru	Manor Farm	30/03/2021	3	3	0	<u> </u>	<u> </u>		Assumed development will commence in the next	ii/ a	11/ 0
,	DC/18/05128/FUL	FUL permission	Battisford	Church Road	19/02/2019	5	5	0	5	0	0 0	5 financial year with completions following in	n/a	n/a
	-, -,			Tollemache	-5/12/2020							Assumed development will commence in the next	, -	, -
,	DC/19/03955/FUL	FUL permission	Offton	Business Park	29/04/2020	5	5	0	5	0	0 0	5 financial year with completions following in	n/a	n/a
				Upper Langdales								Assumed development will commence in the next		
,	DC/18/01206/FUL	FUL permission	Stonham Earl	Farmhouse	10/01/2019	4	4	0	4	0	0 0	4 financial year with completions following in	n/a	n/a
				Land West Of								Assumed development will commence in the next		
	DC/18/01239/FUL	FUL permission	Norton	Ixworth Road	26/06/2018	4	4	0	4	0	0 0	4 financial year with completions following in	n/a	n/a
	/ / /		Old Newton with	27 Church Road	/ /							Assumed development will commence in the next	,	,
	DC/19/03760/FUL	FUL permission	Dagworth	Old Newton Land On The East	13/01/2020	5	4	0	4	0	0 0	4 financial year with completions following in	n/a	n/a
_S01.75	DC/19/03807/FUL	EIII normission	Stonham Parva	Side Of	24/03/2020	4	4		4			Assumed development will commence in the next	n/a	n/a
301.75	DC/19/03807/FUL	FUL permission		Stowmarket	24/03/2020	4	4	U	4	U	U U	4 financial year with completions following in Assumed development will commence in the next	II/ d	11/ a
J	DC/19/05213/FUL	FUL permission	Stowmarket	Community	27/05/2020	4	4	0	4	0	0	4 financial year with completions following in	n/a	n/a
	50/15/05215/102	1 02 permission		Place Farm	27/03/2020		- '		- 			Assumed development will commence in the next	11/ 4	11/4
	DC/19/05657/FUL	FUL permission	Stuston	Old Bury Road	28/01/2020	4	4	0	4	0	0 0	4 financial year with completions following in	n/a	n/a
				Ubbeston Hall	-,,,,,,,,,,,,,,,,,,,,,,,,,,,,,,,,,,,,,,							Assumed development will commence in the next	· · · · · · · · · · · · · · · · · · ·	,
,	DC/19/05896/FUL	FUL permission	Stonham Aspal	Stowmarket Road	10/02/2020	4	4	0	4	0	0 0	4 financial year with completions following in	n/a	n/a
				241 Stowmarket								Assumed development will commence in the next		
	DC/20/05234/FUL	FUL permission	Great Blakenham	Road	18/01/2021	4	4	0	4	0	0 0	4 financial year with completions following in	n/a	n/a
				Rose Cottage								Assumed development will commence in the next		
	DC/18/03173/FUL	FUL permission	Bramford	Bullen Lane	26/10/2018	3	3	0	3	0	0 0	3 financial year with completions following in	n/a	n/a
	/ / /			Holiday Farm			_					Assumed development will commence in the next	,	,
·	DC/18/04725/FUL	FUL permission	Hinderclay	House	08/11/2019	3	3	0	3	0	0 0	3 financial year with completions following in	n/a	n/a
.	DC/18/05378/FUL	EIII normission	Hoyno	Nine Oaks Poultry Farm And 1 And 2	11/02/2019	2	2		2			Assumed development will commence in the next	n/a	n/2
	DC/18/05378/FUL	FUL permission	Hoxne	Land North East Of	11/02/2019	3	3	U	3	U	0 0	3 financial year with completions following in Assumed development will commence in the next	II/ d	n/a
	DC/19/00301/FUL	FUL permission	Creeting St Mary	Flordon Road	07/05/2020	3	3	0	3	0	0	3 financial year with completions following in	n/a	n/a
	00,13,00301,102	1 02 permission	creeting st mary	Grain Store	07/03/2020	3	3			`	-	Assumed development will commence in the next	11/ 4	11, 4
	DC/19/01133/FUL	FUL permission	Stowupland	Rendall Lane	13/05/2019	3	3	0	3	0	0 0	3 financial year with completions following in	n/a	n/a
,		<u>'</u>	<u>'</u>	9-11 Bond Street								Assumed development will commence in the next	•	,
,	DC/19/03130/FUL	FUL permission	Stowmarket	Stowmarket	27/09/2019	4	3	0	3	0	0 0	3 financial year with completions following in	n/a	n/a
				Barns At Progress								Assumed development will commence in the next		
•	DC/19/03809/FUL	FUL permission	Wetherden	Farm,	04/11/2019	3	3	0	3	0	0 0	3 financial year with completions following in	n/a	n/a
				Agricultural								Assumed development will commence in the next		_
	DC/20/01476/FUL	FUL permission	Needham Market	Building And Land	28/05/2020	3	3	0	3	0	0 0	3 financial year with completions following in	n/a	n/a
	DC/20/04524/5U	FIII manusiasian	Vaulau	Yaxley Manor	02/07/2020		2					Assumed development will commence in the next	- /-	- /-
	DC/20/01534/FUL	FUL permission	Yaxley	House Land West Of	02/07/2020	3	3	U	3	U	U U	3 financial year with completions following in	n/a	n/a
•	DC/20/01892/FUL	FUL permission	Wattisfield	Walsham Road	09/07/2020	3	3	0	3	0		Assumed development will commence in the next 3 financial year with completions following in	n/a	n/a
	DC/20/01032/10E	TOL permission	Wattisficia	Land At Alverstone	03/07/2020	<u> </u>	7			1		Assumed development will commence in the next	11/ 4	11/4
	DC/20/02270/FUL	FUL permission	Stuston	Old Bury Road	22/07/2020	3	3	0	3	0	0 0	3 financial year with completions following in	n/a	n/a
		· ·		Land To The North								Assumed development will commence in the next	•	,
,	DC/20/03615/FUL	FUL permission	Buxhall	Of Copperfields	11/01/2021	3	3	0	3	0	0 0	3 financial year with completions following in	n/a	n/a
				Watering Farm								Assumed development will commence in the next		
<i>r</i>	DC/20/04004/FUL	FUL permission	Nettlestead	Main Road	15/01/2021	3	3	0	3	0	0 0	3 financial year with completions following in	n/a	n/a
				Newtons Farm								Assumed development will commence in the next		,
	DC/20/04497/FUL	FUL permission		Stradbroke Road	14/12/2020	3	3	0	3	0	0 0	3 financial year with completions following in	n/a	n/a
	DC /20 /04524 /51 **	FIII manualization	I	6 Danescourt	02/12/2020				2			Assumed development will commence in the next	- I-	
	DC/20/04534/FUL	FUL permission	Stowmarket	Avenue	02/12/2020	3	3	U	3	U	U U	3 financial year with completions following in	n/a	n/a
•	DC/17/05702/FUL	FUL permission	Debenham	Cherry Tree Inn 1 Cherry Tree Lane	14/12/2018	2	2	0	2	0	0	Assumed development will commence in the next	n/a	n/a
	DC/11/03/02/FUL	Or hettilissinii	Denetiliqui	Land Adjacent To	14/12/2018	4	2	U		J	U	2 financial year with completions following in Assumed development will commence in the next	ii/a	II/a
,	DC/18/00312/FUL	FUL permission	Redgrave	The Cottage	11/04/2018	2	2	0	2	0	0 0	2 financial year with completions following in	n/a	n/a
	-,,,	p - / / / / / / / / / / / / / / / /		All Saints Barn	,,	-						Assumed development will commence in the next	.,-	
	DC/18/01957/FUL	FUL permission	Creeting St Mary	Low Lane	09/08/2018	2	2	0	2	0	0 0	2 financial year with completions following in	n/a	n/a
		<u> </u>	1	Eye Library								Assumed development will commence in the next	-	
	DC/18/02097/FUL	FUL permission	Eye	Buckshorn Lane	02/08/2018	2	2	0	2	0	0 0	2 financial year with completions following in	n/a	n/a
<u> </u>			I	Orchard House								Assumed development will commence in the next		
	DC/18/02826/FUL	FUL permission	Elmswell	And Woodstock	15/08/2018	2	2	0	2	0	0 0	2 financial year with completions following in	n/a	n/a
				Cookley Farm								Assumed development will commence in the next		
			I Cara	Hoxne Road	11/04/2019	2	2	0	2	0	0 0	2 financial year with completions following in	n/a	n/a
,	DC/19/00091/FUL	FUL permission	Eye		22/01/2025									
				Old Kenton Station		2			2			Assumed development will commence in the next	,- I-	- 1-
	DC/19/00091/FUL DC/19/00127/FUL	FUL permission FUL permission	Kenton		28/05/2019	2	2	0	2	0	0 0		n/a	n/a

Scheller								_						
Company Comp		0.0/4.0/0.05.6.4/51.11	- · · ·		Conifers	20/40/2040						Assumed development will commence in the next	,	,
Column	~	DC/19/03564/FUL	FUL permission	Yaxley		30/10/2019	2	2 0	2	0 (0		n/a	n/a
Part	~	DC/19/03660/FLIW	EIII parmission	Westhorne		24/10/2019	2	2	2	0	0	· ·	n/a	n/a
C2/49990696 St. Demonsto St. D		DC/13/03000/10W	TOL PETTIISSION	Westriorpe		24/10/2013	2	2 0	2	0 (0		11/ 0	11/4
Company Comp	~	DC/19/03930/FUL	FUL permission	Stonham Aspal		13/11/2019	2	2 0	2	0	0 0		n/a	n/a
Proceedings Proceedings Procedure						-, ,							•	,
17/9/10/2019 18 permanen Machine 18 cander 90% 19/10/2019 2 2 2 0 0 0 0 0 0 0	~	DC/19/04978/FUL	FUL permission	Stowmarket	116 bridge street,	26/11/2019	2	2 0	2	0 (0 0	· ·	n/a	n/a
COUNTY C					1							Assumed development will commence in the next		
CAMPRINTED 10 CAMPRINTED 10 CAMPRINTED 10 CAMPRINTED 10 CAMPRINTED 10 CAMPRINTED 10 CAMPRINTED	~	DC/19/05102/FUL	FUL permission	Brockford		19/12/2019	2	2 0	2	0 (0 0	2 financial year with completions following in	n/a	n/a
Part														l , l
COLORISTATION Commission Proceedings Commission	~	DC/19/05193/FUL	FUL permission	Bacton		20/12/2019	2	2 0	2	0 (0 0		n/a	n/a
December	~	DC/10/0E277/EUI	EIII normission	Thurston		10/02/2020	2		2			· ·	n/2	n/2
Company Comp		DC/19/05577/FUL	FOL PETTIISSION	Titurstoii		10/02/2020	2	2 0	2	0 0	0		11/ a	II/a
Company Comp	~	DC/20/00167/FUI	FUI permission	Wickham Skeith		06/03/2020	2	2 0	2	0 (0	1	n/a	n/a
Management Man		2 0, 20, 00207, 02	. oz permission			00/00/2020	_		-		9		, ۵	.,,
Comparison Com	~	DC/20/01055/FUL	FUL permission	Stowmarket	Stowmarket	30/04/2020	2	2 0	2	0 (0 0	1	n/a	n/a
C/C/001479/FU TV permission			·		Grove Farm								-	·
OCCREGATION OU. permission Decided Decide Decid	~	DC/20/01182/FUL	FUL permission			22/05/2020	2	2 0	2	0 (0 0	2 financial year with completions following in	n/a	n/a
Display Disp				1								Assumed development will commence in the next		
Composition	~	DC/20/01479/FUL	FUL permission	Brockford		08/06/2020	2	2 0	2	0 (0 0		n/a	n/a
Compact		DC/20/01/400/51/1	FIII manusiasiss	The ambaut De tree	1 1	00/05/2020	2	2					- I-	
Displace State S		DC/20/01499/FUL	FUL permission	i nornnam Parva		09/06/2020	2	2 0	2	U (0		n/a	n/a
- 10/2/00/13/6/19/19 10 10 10 10 10 10 10	_	DC/20/01822/FUI	FIII normission	Combs	1 1	19/06/2020	2	2	2	0	0		n/a	n/a
OCCONTRICTORY 101, permission		DC/20/01022/10L	1 OL permission			13/00/2020				,			11/ 0	11/4
- 0.C26/03277/FU. FUL permission	~	DC/20/02163/FUL	FUL permission			29/07/2020	2	2 0	2	0	0 0		n/a	n/a
- C/20/0356/FUL FUL permission Wyvertone College Road 12/10/2020 2 2 0 0 0 0 0 2 mornared var with commerce in the eart of the Part of the													•	,
	~	DC/20/02277/FUL	FUL permission	Brome and Oakley	Upper Street	04/11/2020	2	2 0	2	0 (0 0	2 financial year with completions following in	n/a	n/a
Company Comp					Land North Of							Assumed development will commence in the next		
DC2/00/4616/FUL UL permission Weybrand Watermill Lame 20/11/2000 2 2 0 0 0 2 2 0 0	~	DC/20/03295/FUL	FUL permission	<u> </u>		12/10/2020	2	2 0	2	0 (0 0		n/a	n/a
DC/20/04516/FUL PUL permission Norton Inverth Road 18/12/2020 2 2 0 0 0 0 2 0 0		0.010010445515111	- · · ·	1	1 - 1	20/44/2020							,	,
DC20/0450/FUL PUL permission Norton Novorth Road 18/12/7200 2 2 0 0 0 2 flaancal year with completions following in n/a n/a n/a	~	DC/20/04166/FUL	FUL permission	Weybread		20/11/2020	2	2 0	2	0 (0		n/a	n/a
None Farm None	~	DC/20/04616/FUI	FIII nermission	Norton		18/12/2020	2	2	2	0	0		n/a	n/a
DCZ0/D4727/PUL FUL permission Bedfield Earl Sohan Road 16/12/2002 2 0 2 0 0 0 2 Immancial year with completions following in n/a n/a		00,20,01010,102	1 OE permission	Troiton		10/12/2020			-	· · ·	<u> </u>		11/ 4	11/4
Land On The East Cof Charch Story Charc	~	DC/20/04727/FUL	FUL permission	Bedfield	Earl Soham Road	16/12/2020	2	2 0	2	0 (0 0	1	n/a	n/a
Comparison					Land On The East									
Control Cont	~	DC/20/04729/FUL	FUL permission	Wortham		25/01/2021	2	2 0	2	0 (0 0	· · · · · · · · · · · · · · · · · · ·	n/a	n/a
Popular Farm					1							· ·		
DC/37/0508/FUL FUL permission Mendlesham Mendlesh	~	DC/20/05631/FUL	FUL permission	Needham Market		01/02/2021	2	2 0	2	0 (0 0		n/a	n/a
Cyt7/06257/FUL FUL permission Thurston Biase Beyton Rood 17/04/2018 1 1 0 1 0 0 0 1 1 1	_	DC/17/0E609/EUI	FIII normission	Mondlocham		19/04/2019	1		1				n/2	n/2
Color Colo		DC/17/03008/FUL	FOL permission	Menulesham		18/04/2018	1	1 0	1	0 (0		11/ a	II/a
Company Comp	~	DC/17/06257/FUL	FUL permission	Thurston		17/04/2018	1	1 0	1	0 (0 0		n/a	n/a
		-, , , , , , ,				,,,,,,						, , , , , , , , , , , , , , , , , , , 		, ,
C/18/00760/FUL FUL permission Gosbeck Street Farm 10/08/2018 1 1 0 1 0 0 0 1	~	DC/18/00091/FUL	FUL permission	Norton	Cottage	17/05/2018	1	1 0	1	0	0 0		n/a	n/a
DC/18/01000/FUL FUL permission Norton Cottage 04/05/2018 1 1 0 1 0 0 0 1 financial year with completions following in n/a n/				1	I									
DC/18/01000/FUL FUL permission Norton Cottage O4/05/2018 1 1 0 1 0 0 0 1 financial year with completions following in n/a n/a n/a	~	DC/18/00760/FUL	FUL permission			10/08/2018	1	1 0	1	0 (0 0		n/a	n/a
DC/18/01578/FUL FUL permission Eye Eye 21/06/2018 1 1 0 1 0 0 0 0 1 1		DC /10 /01 000 /5: "	FILL AND 1 1			04/05/2242	4	1					I	
Column C		DC/18/01000/FUL	FUL permission			04/05/2018	1	1 0	1	U	0		n/a	n/a
Lyneside	~	DC/18/01578/FUII	FIII nermission			21/06/2018	1	1 0	1	0	0	1 '	n/a	n/a
Column		DC/ 10/013/0/10L	OL PETTIISSION			21/00/2010	1	0	1				11/ 0	11/ 0
38 Regent Street DC/18/02163/FUL FUL permission Stowmarket Stownard evelopment will commence in the next Assumed development will commence in the next Assumed development will commence in the next Stowmarket Stowmarket Stowmarket Stowmarket Stowma	~	DC/18/01668/FUW	FUL permission		l ' I	12/06/2018	1	1 0	1	0	0		n/a	n/a
Common No. Stowmarket Stowmarket 11/10/2018 1 1 0 1 0 0 1 financial year with completions following in n/a n/a n/a Counting Interval of the part o													<u> </u>	
Southfields Cranley Road DC/18/02371/FUL FUL permission Eye Cranley Road 17/06/2019 1 1 0 0 0 0 1 1 financial year with completions following in n/a n/a Assumed development will commence in the next Assum	~	DC/18/02163/FUL	FUL permission	Stowmarket	Stowmarket	11/10/2018	1	1 0	1	0	0 0		n/a	n/a
Annexe At DC/18/02329/FUW FUL permission Fressingfield Tithe Farm T/07/2018 Tithe Farm Total gear with completions following in The Street The				1								Assumed development will commence in the next		
Composition of the part of the	~	DC/18/02171/FUL	FUL permission			17/06/2019	1	1 0	1	0 (0 0		n/a	n/a
Comparison Stowlangtoft The Street 14/11/2018 2 1 0 1 0 0 0 1 1 0 0 0 1 1 0 0 0 1 1 0 0 0 1 1 0 0 0 0 1 1 0 0 0 0 1 1 0 0 0 0 0 1 1 0 0 0 0 0 1 1 0 0 0 0 0 1 1 0 0 0 0 0 1 1 0 0 0 0 0 1 0	_	DC /10 /02220 /51 114	FIII porgeiesies			17/07/2010	1	1					- 1-	
Collaboration DC/18/02532/FUL FUL permission Stowlangtoft The Street 14/11/2018 2 1 0 1 0 0 0 1 financial year with completions following in n/a n/a n/a Collaboration Stowlangtoft The Street 14/11/2018 2 1 0 1 0 0 0 0 1 Collaboration Full permission Battisford Hascot Hill 30/11/2018 1 1 0 1 0 0 0 0 Collaboration Full permission Battisford Hascot Hill 30/11/2018 1 1 0 1 0 0 0 Collaboration Full permission Full p		DC/18/02329/FUW	FUL permission			1//0//2018	T	1 0	1	U	U U		n/a	n/a
Commence in the next of the ne	~	DC/18/02532/ELII	FIII permission			14/11/2018	2	1 0	1	0	0		n/a	n/a
Composition of the permission		DC/ 10/02332/10L	OL PETTIISSION			17/11/2010	-	0	1				11/ 0	11/ 0
Commence in the next with completions following in the next standard development will commence in the next standard development will develop the next standard development will develop the next standard development	~	DC/18/03049/FUL	FUL permission	1		30/11/2018	1	1 0	1	0	0 0		n/a	n/a
C DC/18/03390/FUL FUL permission Wetherden Upper Town 18/06/2019 1 1 0 0 0 1 financial year with completions following in n/a n/a 18/06/2019 1 1 0 0 1 financial year with completions following in n/a n/a Assumed development will commence in the next						· · · ·							-	·
	~	DC/18/03390/FUL	FUL permission			18/06/2019	1	1 0	1	0 (0 0	1 '	n/a	n/a
Completions of the permission					1									
	~	DC/18/03445/FUL	FUL permission	Stowmarket	Street	25/09/2018	1	1 0	1	0	0	1 financial year with completions following in	n/a	n/a

	D C /4 C /C C / 5 L L			Sandale	20/40/2040						Assumed development will commence in the next	,	
~	DC/18/03616/FUL	FUL permission	Laxfield	Banyards Green Land At Church	29/10/2018	1	1 () 1	0	0 0	1 financial year with completions following in	n/a	n/a
~	DC/18/03846/FUL	FUL permission	Claydon	Lane	13/11/2019	1	1 (1	0	0	Assumed development will commence in the next 1 financial year with completions following in	n/a	n/a
	00,10,00010,102	1 OE permission		The Mill House	13/11/2013	-		1 -	<u> </u>		Assumed development will commence in the next	11/ 4	11/4
~	DC/18/03950/FUL	FUL permission	Redgrave	The Street	19/11/2018	1	1 (1	0	0 0	1 financial year with completions following in	n/a	n/a
				The Bullock Barn							Assumed development will commence in the next		
~	DC/18/04393/FUL	FUL permission		Off Stony Lane	28/11/2018	1	1 (1	0	0 0	1 financial year with completions following in	n/a	n/a
				Sunnyholme							Assumed development will commence in the next		
~	DC/18/04643/FUL	FUL permission		The Street 8 Trinity Walk	12/12/2018	1	1 (1	0	0 0	1 financial year with completions following in	n/a	n/a
~	DC/18/04805/FUL	FUL permission	Stowupland	Stowupland	24/01/2019	1	1 (. 1	0	0	Assumed development will commence in the next 1 financial year with completions following in	n/a	n/a
	DC/16/04803/10E	TOL permission	Stowapiana	The Old Barn	24/01/2019	1	1	1		0 0	Assumed development will commence in the next	11/ 0	11/4
~	DC/18/05300/FUL	FUL permission	Felsham	Cockfield Road	29/01/2019	1	1 (1	0	0 0	1 financial year with completions following in	n/a	n/a
				Land North East Of							Assumed development will commence in the next		
~	DC/18/05335/FUL	FUL permission		Cross Street	22/01/2019	1	1 (1	0	0 0	1 financial year with completions following in	n/a	n/a
			I	Land Adjacent To							Assumed development will commence in the next		
~	DC/19/00434/FUL	FUL permission		Dragonfly Barn	26/03/2019	1	1 (1	0	0 0	1 financial year with completions following in	n/a	n/a
~	DC/19/00570/FUL	FUL permission		fressingfield baptist chapel,	11/11/2019	1					Assumed development will commence in the next	n/a	n/a
	DC/13/00370/10L	FOL PETTIISSION		Land Adj Grange	11/11/2019	1		1 1	0	0 0	1 financial year with completions following in Assumed development will commence in the next	11/ a	11/4
~	DC/19/00698/FUL	FUL permission	I	Cottage	21/03/2019	1	1 (1	0	0 0	1 financial year with completions following in	n/a	n/a
		·	,	Land Rear Of 1							Assumed development will commence in the next	•	,
~	DC/19/00801/FUL	FUL permission	Bedfield	Lodge Cottages	17/05/2019	1	1 (1	0	0 0	financial year with completions following in	n/a	n/a
				The Stock Barn							Assumed development will commence in the next		
~	DC/19/01101/FUL	FUL permission	Willisham	Strawberries Lane	14/06/2019	1	1 (1	0	0 0	1 financial year with completions following in	n/a	n/a
~	DC/19/01234/FUL	FIII normission	Finningham	Green Lane Farm Green Lane	07/05/2019	1					Assumed development will commence in the next	n/a	n/a
	DC/19/01234/FOL	FUL permission		Field View	07/05/2019	1	1	1	- 0	0 0	1 financial year with completions following in Assumed development will commence in the next	11/ a	li/a
~	DC/19/01245/FUL	FUL permission	Brockford	Wetherup Street	14/06/2019	1	1 (1	0	0 0	1 financial year with completions following in	n/a	n/a
	2, 2, 2	The state of the s		Land Adjacent To	, , , , , ,						Assumed development will commence in the next	, -	,
LS01.45	DC/19/01572/FUL	FUL permission	Cotton	Brookside	06/06/2019	1	1 (1	0	0 0	1 financial year with completions following in	n/a	n/a
				The Old Granary							Assumed development will commence in the next		
~	DC/19/01596/FUL	FUL permission		Adj Ten Ten	31/05/2019	1	1 () 1	0	0 0	1 financial year with completions following in	n/a	n/a
~	DC/19/01717/FUL	FIII normission		Barn East Of Manor Farm	20/07/2010	1					Assumed development will commence in the next	n/2	n/2
	DC/19/01/11/FOL	FUL permission	Mellis	12 Chandlers Walk	29/07/2019	1	1	1	0	0 0	1 financial year with completions following in Assumed development will commence in the next	n/a	n/a
~	DC/19/01954/FUL	FUL permission	Stowmarket	Stowmarket	17/06/2019	1	1 (1	0	0 0	1 financial year with completions following in	n/a	n/a
	2, 2, 2 2 2 7	The second secon		1 And 2 The Lodge	, , , , , ,						Assumed development will commence in the next	,	,
~	DC/19/02088/FUL	FUL permission	Tostock	Norton Road	24/06/2019	2	1 (1	0	0 0	1 financial year with completions following in	n/a	n/a
				Creeting House							Assumed development will commence in the next		
~	DC/19/02577/FUL	FUL permission	<u> </u>	All Saints Road	30/07/2019	1	1 (1	0	0 0	1 financial year with completions following in	n/a	n/a
_	DC/19/02872/FUL	FIII manusianian		Valley Farm Blacksmiths Lane	24/00/2010	1					Assumed development will commence in the next	2/2	n/2
-	DC/19/02872/FUL	FUL permission		agricultural	24/09/2019	1	1	1	0	0 0	1 financial year with completions following in Assumed development will commence in the next	n/a	n/a
~	DC/19/03434/FUL	FUL permission	1	building,	15/11/2019	1	1 (0	0 0	1 financial year with completions following in	n/a	n/a
				Home Farm		_					Assumed development will commence in the next	.,,-	.,, -
~	DC/19/03555/FUL	FUL permission	Stradbroke	Neaves Lane	30/09/2019	1	1 (1	0	0 0	1 financial year with completions following in	n/a	n/a
				barn,							Assumed development will commence in the next		
~	DC/19/03632/FUL	FUL permission	Henley	damerons farm,	22/11/2019	1	1 (1	0	0 0	1 financial year with completions following in	n/a	n/a
_	DC/19/03728/FUL	FIII normicaiaa	Evo	Land To The Rear Of	24/00/2010	1	1				Assumed development will commence in the next	n/a	n/2
	DC/ 13/03/28/FUL	FUL permission	Eye	The Timbers	24/09/2019	1	1	1	U	U	1 financial year with completions following in Assumed development will commence in the next	n/a	n/a
~	DC/19/03856/FUL	FUL permission	Laxfield	Banyards Green	15/11/2019	1	1	1	0	0 0	1 financial year with completions following in	n/a	n/a
	, 25, 55550, 1 52	- p		52 High Street	,,					•	Assumed development will commence in the next	, ~	.,, ~
~	DC/19/03961/FUL	FUL permission	Debenham	Debenham	29/10/2019	1	1 (1	0	0 0	1 financial year with completions following in	n/a	n/a
				Land South of							Assumed development will commence in the next		
~	DC/19/04020/FUL	FUL permission		Hill House and	07/11/2019	1	1 (1	0	0 0	1 financial year with completions following in	n/a	n/a
	DC /40 /0 4070 /5: ::		1	Moats Tye Hall	42/44/2212						Assumed development will commence in the next		
~	DC/19/04378/FUL	FUL permission		Moats Tye Ashfield Hall	13/11/2019	1	1 (1	U	U U	1 financial year with completions following in	n/a	n/a
~	DC/19/04494/FUL	FUL permission	I	Wetherden Road	23/12/2019	1	1	1	0	0	Assumed development will commence in the next 1 financial year with completions following in	n/a	n/a
	DC/ 13/04434/10L	TOE PETTIII33IOTI		Maple Bungalow	23/12/2013	1		1			Assumed development will commence in the next	11/ 0	II/ a
~	DC/19/04515/FUL	FUL permission		Park	20/11/2019	1	1 (1	0	0 0	1 financial year with completions following in	n/a	n/a
		<u> </u>		241 Stowmarket							Assumed development will commence in the next	•	,
~	DC/19/04888/FUL	FUL permission		Road	09/01/2020	2	1 (1	0	0 0	1 financial year with completions following in	n/a	n/a
				18 - 20 Old Paper							Assumed development will commence in the next		
~	DC/19/04982/FUL	FUL permission		Mill Lane Claydon	19/12/2019	3	1 (1	0	0 0	1 financial year with completions following in	n/a	n/a
~	DC/19/05050/FUL	FUL permission	1	Nursery House Tostock Road	22/01/2020	1	1		0		Assumed development will commence in the next	2/2	n/2
	DC/ 13/03030/ FOT	I OF her Hilssing	Beyton	TUSLUCK NUAU	22/01/2020	1	1	1	U	U U	1 financial year with completions following in	n/a	n/a

				<u> </u>										
	DC/19/05053/FUL	FIII manusiasian	Day dham	Land Adjacent	17/12/2019	1	1		4			Assumed development will commence in the next	- /-	-/-
	DC/19/05053/FUL	FUL permission	Baylham	Astraea Lower Buxhall Mill	17/12/2019	1	1	U	1	0	U U	1 financial year with completions following in Assumed development will commence in the next	n/a	n/a
~	DC/19/05121/FUL	FUL permission	Buxhall	Mill Road	17/04/2020	1	1	0	1	0	0 0	1 financial year with completions following in	n/a	n/a
				South View								Assumed development will commence in the next		
~	DC/19/05352/FUL	FUL permission	Fressingfield	New Street	10/03/2020	1	1	0	1	0	0 0	1 financial year with completions following in	n/a	n/a
~	DC/19/05371/FUL	FUL permission	Redgrave	Ivy House Farm The Street	13/01/2020	1	1	0	1			Assumed development will commence in the next 1 financial year with completions following in	n/a	n/a
	DC/19/03371/10L	TOL permission	Reugrave	Plot 8	13/01/2020	1	1	<u> </u>	+	0		Assumed development will commence in the next	11/ a	11/ a
~	DC/19/05386/FUL	FUL permission	Thurston	Land Off Cedars	27/03/2020	1	1	0	1	0	0 0	1 financial year with completions following in	n/a	n/a
				Land Adjacent								Assumed development will commence in the next		
~	DC/19/05733/FUL	FUL permission	Hoxne	Waveney Farm	28/01/2020	1	1	0	1	0	0 0	1 financial year with completions following in	n/a	n/a
~	DC/19/05834/FUL	FUL permission	Hinderclay	Walnut Tree Cottage	10/02/2020	1	1	0	1			Assumed development will commence in the next	n/a	n/a
	DC/19/03834/10L	I OL PETTIISSION	Tilliderciay	Land Adjacent Oak	10/02/2020	1		0	+	-	0	1 financial year with completions following in Assumed development will commence in the next	11/ a	11/ a
~	DC/20/00771/FUL	FUL permission	Stowupland	View	28/05/2020	1	1	0	1	0	0 0	1 financial year with completions following in	n/a	n/a
				11 Tavern Street								Assumed development will commence in the next		
~	DC/20/00940/FUL	FUL permission	Stowmarket	Stowmarket	29/07/2020	1	1	0	1	0	0 0	1 financial year with completions following in	n/a	n/a
~	DC/20/00957/FUL	FIII normicsion	Whyorstone	Ashdale Badwell Road	21/04/2020	1	1	0	1			Assumed development will commence in the next	n/a	n/a
	DC/20/00937/FOL	FUL permission	Wyverstone	Fen Barn	21/04/2020	1	1	U	1	-	0	1 financial year with completions following in Assumed development will commence in the next	11/ a	11/ d
~	DC/20/00964/FUL	FUL permission	Stonham Earl	Fen Lane	09/04/2020	1	1	0	1	0	0 0	1 financial year with completions following in	n/a	n/a
				5 Chestnut Grove								Assumed development will commence in the next		
~	DC/20/01022/FUL	FUL permission	Stowmarket	Stowmarket	12/05/2020	1	1	0	1	0	0 0	1 financial year with completions following in	n/a	n/a
_	DC/20/01021/FUI	FIII mamminaian	Ctonhom Annal	Land East Of	22/04/2020	1	1		4			Assumed development will commence in the next	- /-	-/-
	DC/20/01031/FUL	FUL permission	Stonham Aspal	Kennylands 1 Hall Cottages	23/04/2020	1	1	U	1	U	U U	1 financial year with completions following in Assumed development will commence in the next	n/a	n/a
~	DC/20/01072/FUL	FUL permission	Willisham	Main Road	13/08/2020	1	1	0	1	0	0 0	1 financial year with completions following in	n/a	n/a
				Old Bells Farm	2,12, 2							Assumed development will commence in the next	•	,
~	DC/20/01118/FUL	FUL permission	Haughley	Wassicks Lane	20/05/2020	1	1	0	1	0	0 0	1 financial year with completions following in	n/a	n/a
~	DC/20/01226/EUU	FIII mamminaian	Dattlandar	Land Adjacent BT	10/07/2020	1	1		4			Assumed development will commence in the next	- /-	-/-
	DC/20/01226/FUL	FUL permission	Rattlesden	Exchange Yew Tree Farm	10/07/2020	1	1	U	1	U	U U	1 financial year with completions following in Assumed development will commence in the next	n/a	n/a
~	DC/20/01480/FUL	FUL permission	Stonham Earl	Broad Green Road	03/06/2020	1	1	0	1	0	0 0	1 financial year with completions following in	n/a	n/a
	-1 -1 -1			Panorama								Assumed development will commence in the next	, -	,,
~	DC/20/01964/FUL	FUL permission	Mendham	Foxes Lane	27/07/2020	1	1	0	1	0	0 0	1 financial year with completions following in	n/a	n/a
	DC /20 /04000 /FLU	FILL a constitution	El.,	Land North Of	24 /07 /2020							Assumed development will commence in the next	- 1-	- 1-
	DC/20/01999/FUL	FUL permission	Elmswell	Dagwood Farm 55 Gracechurch	21/07/2020	1	1	U	1	U	U U	1 financial year with completions following in Assumed development will commence in the next	n/a	n/a
~	DC/20/02021/FUL	FUL permission	Debenham	Street	25/06/2020	1	1	0	1	0	o o	1 financial year with completions following in	n/a	n/a
	-1 -1 - 1 -			Land South Of Fox								Assumed development will commence in the next	, -	,,
~	DC/20/02022/FUL	FUL permission	Wyverstone	Hollow	02/07/2020	1	1	0	1	0	0 0	1 financial year with completions following in	n/a	n/a
	D C /20 /02000 /FL II		l., .	Land At Mill Road	20/27/2222							Assumed development will commence in the next	,	,
~	DC/20/02099/FUL	FUL permission	Wyverstone	Wyverstone Land At	28/07/2020	1	1	U	1	0	0 0	1 financial year with completions following in Assumed development will commence in the next	n/a	n/a
~	DC/20/02124/FUL	FUL permission	Hoxne	Wittons Lane	29/07/2020	1	1	0	1	0	0	1 financial year with completions following in	n/a	n/a
		, e z permiento		Pole Barn								Assumed development will commence in the next	.,, .	.,, =
~	DC/20/02197/FUL	FUL permission	Combs	Church Road	13/10/2020	1	1	0	1	0	0 0	1 financial year with completions following in	n/a	n/a
				Camp Green Farm								Assumed development will commence in the next	,	,
~	DC/20/02217/FUL	FUL permission	Kenton	Kenton Road Helmingham	06/10/2020	1	1	0	1	0	0 0	1 financial year with completions following in	n/a	n/a
~	DC/20/02271/FUL	FUL permission	Helmingham	Church Hall	27/08/2020	1	1	0	1	0	0 0	Assumed development will commence in the next 1 financial year with completions following in	n/a	n/a
	-,, 3, -, 10-	. oz pomission		Dukes Head Inn	2.,00,2020	-	-					Assumed development will commence in the next	.,, ~	.,, ~
~	DC/20/02460/FUL	FUL permission	Coddenham	High Street	23/10/2020	1	1	0	1	0	0 0	1 financial year with completions following in	n/a	n/a
				Land To Rear Of								Assumed development will commence in the next		
~	DC/20/02587/FUL	FUL permission	Laxfield	Underlimes And St Grange Farm	23/09/2020	1	1	0	1	0	0 0	1 financial year with completions following in	n/a	n/a
~	DC/20/02718/FUL	FUL permission		Drinkstone Road	28/08/2020	1	1	0	1	0	0	Assumed development will commence in the next 1 financial year with completions following in	n/a	n/a
	20/20/02/10/10L	i or hermission	Jedunis	Chestnut House	20,00,2020	1	1	0	1			Assumed development will commence in the next	11/ G	11/ 0
~	DC/20/02918/FUL	FUL permission	Stradbroke	Wilby Road	23/09/2020	1	1	0	1	0	0 0	1 financial year with completions following in	n/a	n/a
				Grove Farm								Assumed development will commence in the next		
~	DC/20/02961/FUL	FUL permission	Stonham Aspal	Debenham Road	11/09/2020	1	1	0	1	0	0 0	1 financial year with completions following in	n/a	n/a
~	DC/20/03150/FUL	FUL permission	Little Blakenham	Barn Adjacent To Elm Farmhouse	22/09/2020	1	1	0	1	0	0	Assumed development will commence in the next	n/a	n/a
	DC/ 20/ 03130/ FUL	or hermissing		Oak Tree Farm	22/03/2020	1	1	U	1	0		1 financial year with completions following in Assumed development will commence in the next	11/ a	11/ a
~	DC/20/03263/FUL	FUL permission	Kenton	Debenham Road	30/10/2020	2	1	0	1	0	0 0	1 financial year with completions following in	n/a	n/a
				Erics Field								Assumed development will commence in the next		
~	DC/20/03344/FUL	FUL permission	Creeting St Mary	Flordon Road	03/11/2020	1	1	0	1	0	0 0	1 financial year with completions following in	n/a	n/a
~	DC/20/02264/EUI	EIII parmission	Tostock	The Barn	26/10/2020	1	1		1	0		Assumed development will commence in the next	n/2	2/2
	DC/20/03364/FUL	FUL permission	Tostock	North Of Old	20/10/2020	T	1	U	1	U	U	1 financial year with completions following in	n/a	n/a

~	DC/20/03389/FUL	EIII pormission	Wortham	Wolsey House Motors	01/12/2020	1	,	1	0		0	Assumed development will commence in the next	n/a	n/a
	DC/20/05369/FOL	FUL permission	WOITHAIN	Royal Oak House	01/12/2020	1		1	<u> </u>	<u> </u>	-	1 financial year with completions following in Assumed development will commence in the next	II/ d	II/ d
~	DC/20/03668/FUL	FUL permission	Wattisfield	The Street	26/02/2021	2 :	1 0	1	0	0	0	1 financial year with completions following in	n/a	n/a
	0.0000000000000000000000000000000000000	L		Swan Inn	07/11/2000							Assumed development will commence in the next	,	,
~	DC/20/03775/FUL	FUL permission	Woolpit	The Street Rattlesden Road	05/11/2020	1	1 0	1	0	U	0	1 financial year with completions following in Assumed development will commence in the next	n/a	n/a
~	DC/20/03981/FUL	FUL permission	Drinkstone	Drinkstone	09/11/2020	1 :	1 0	1	0	О	0	1 financial year with completions following in	n/a	n/a
			Wetheringsett cum	1								Assumed development will commence in the next		
~	DC/20/04104/FUL	FUL permission	Brockford	Norwich Road Shelland Hall Barn	16/11/2020	1 :	1 0	1	0	0	0	1 financial year with completions following in	n/a	n/a
~	DC/20/04251/FUL	FUL permission	Shelland	South West Of	02/12/2020	1	1 0	1	0	0	0	Assumed development will commence in the next 1 financial year with completions following in	n/a	n/a
		i oz pomiosion		Havensfield Farm	02,12,2020							Assumed development will commence in the next	.,, -	
~	DC/20/04570/FUL	FUL permission	Stradbroke	Fressingfield Road	24/12/2020	1 :	1 0	1	0	0	0	1 financial year with completions following in	n/a	n/a
~	DC/20/04778/FUL	FUL permission	Norton	Land At The Cotswolds	29/03/2021	1	1	1	0	0		Assumed development will commence in the next 1 financial year with completions following in	n/a	n/a
	DC/20/04778/10L	I OL PETITISSION	Norton	Barn At Mendham	29/03/2021	1		1	<u> </u>	<u> </u>		Assumed development will commence in the next	11/ a	ii/ a
~	DC/20/04838/FUL	FUL permission	Mendham	Priory	12/03/2021	1	1 0	1	0	0	0	1 financial year with completions following in	n/a	n/a
	DC /20 /04940 /FLU	5111 a construir a	De dunell Ach	Land North of	10/05/2010							Assumed development will commence in the next	- /a	- /-
~	DC/20/04849/FUL	FUL permission	Badwell Ash	Woodside Cottage Plot 2 Land	18/06/2019	1		1	U	U	U	1 financial year with completions following in Assumed development will commence in the next	n/a	n/a
~	DC/20/04893/FUL	FUL permission	Wyverstone	Adjacent	21/01/2021	1	1 0	1	0	o	0	1 financial year with completions following in	n/a	n/a
				Barn Land Off								Assumed development will commence in the next	_	
~	DC/20/05447/FUL	FUL permission	Thornham Parva	Chapel Farm Lane Bridge Farm	29/01/2021	1	1 0	1	0	0	0	1 financial year with completions following in	n/a	n/a
~	DC/20/05450/FUL	FUL permission	Hoxne	Low Street	18/02/2021	1	1 0	1	0	0	0	Assumed development will commence in the next 1 financial year with completions following in	n/a	n/a
				Land To The Rear								Assumed development will commence in the next	.,, .	
~	DC/20/05543/FUL	FUL permission	Stradbroke	Of Windrush	28/01/2021	1	1 0	1	0	0	0	1 financial year with completions following in	n/a	n/a
				Meadows Farm								Assumed development will commence in the next		
~	DC/20/05665/FUL	FUL permission	Laxfield	Banyards Green	17/03/2021	1	1 0	1	0	0	0	financial year with completions following in	n/a	n/a
~	DC/20/05686/FUL	FUL permission	Elmswell	Kiln Farm Guest House	11/02/2021	1	1 0	1	0	0	0	Assumed development will commence in the next 1 financial year with completions following in	n/a	n/a
	50,20,03000,102	TOE PETTINGSION	Emiswen	Barley Green Farm	11/02/2021			1				Assumed development will commence in the next	11, 4	11/4
~	DC/20/05715/FUL	FUL permission	Stradbroke	Laxfield Road	25/03/2021	1 :	1 0	1	0	0	0	1 financial year with completions following in	n/a	n/a
~	DC/21/00112/EUI	FIII parmission	Badwell Ash	Sheltered Accommodation	18/03/2021	1						Assumed development will commence in the next	n/a	n/a
	DC/21/00113/FUL	FUL permission	Bauwell ASII	Common Room At	16/03/2021	1	0	, 1	0	U	0	1 financial year with completions following in Assumed development will commence in the next	II/d	II/ d
~	DC/21/00122/FUL	FUL permission	Wattisfield	Victoria Gardens	18/03/2021	1	1 0	1	0	0	0	1 financial year with completions following in	n/a	n/a
	D C /24 /004 04 /51 II	L	. .	Pine Trees	/ /							Assumed development will commence in the next	,	
~	DC/21/00181/FUL	FUL permission	Norton	Ashfield Road Ryes Farm	11/03/2021	1 :	1 0	1	0	0	0	1 financial year with completions following in Assumed development will commence in the next	n/a	n/a
~	DC/21/00317/FUL	FUL permission	Gosbeck	Pettaugh Lane	16/03/2021	1	1 0	1	0	О	0	1 financial year with completions following in	n/a	n/a
				Caretakers								Assumed development will commence in the next		
~	DC/18/01209/FUL	FUL permission	Claydon	Bungalow	12/06/2018	0 -:	1 0	-1	0	0	0	-1 financial year with completions following in	n/a	n/a
Reserved Matters														
neserved matters				Land South West								Assumed development will commence in the next		
~	DC/20/03255/RES	RES permission	Norton	Of Rose Cottage	02/11/2020	8	8 0	8	0	0	0	8 financial year with completions following in	n/a	n/a
~	DC/20/02328/RES	RES permission	Ashbocking	Red House Barns Access Road From	05/08/2020	5	5		0	0	0	Assumed development will commence in the next 5 financial year with completions following in	n/a	n/a
	DC/20/02328/KL3	INLS PETITISSION	ASTIDUCKING	Land On The South	03/08/2020	,		,, ,	<u> </u>	<u> </u>		Assumed development will commence in the next	11/ a	ii/ a
~	DC/20/04290/RES	RES permission	Woolpit	Side Of	15/12/2020	5 !	5 0	5	0	0	0	5 financial year with completions following in	n/a	n/a
	DC /20 /040C0 /DEC		Shambana Assad	Green Farm	47/42/2020	_		_				Assumed development will commence in the next	/ -	- 1-
~	DC/20/04968/RES	RES permission	Stonham Aspal	Crowfield Road Land South Of	17/12/2020	5	0	5	0	0	U	5 financial year with completions following in Assumed development will commence in the next	n/a	n/a
~	DC/20/03152/RES	RES permission	Gislingham	Crocus Close	18/09/2020	4	4 0	4	0	0	0	4 financial year with completions following in	n/a	n/a
				Land West Of								Assumed development will commence in the next		
~	DC/20/00848/RES	RES permission	Wickham Skeith	Grange Road	22/04/2020	2	2 0	2	0	0	0	2 financial year with completions following in	n/a	n/a
~	DC/20/00849/RES	RES permission	Wickham Skeith	Land Adjacent To Bumbledown	23/04/2020	2	2) 2	0	0	0	Assumed development will commence in the next 2 financial year with completions following in	n/a	n/a
	2 0, 20, 000 10, 1120		THE SECTION OF THE SE	Land Adjacent To	20,0.,2020	_				- V		Assumed development will commence in the next	.17 G	.,, .
~	DC/20/01525/RES	RES permission	Mendlesham	17 Brockford Road	01/06/2020	2	2 0	2	0	0	0	2 financial year with completions following in	n/a	n/a
~	DC/20/04319/RES	DEC normission	Worlingworth	The Grove Shop Street	22/02/2021	2		3	0	0	0	Assumed development will commence in the next	n/a	n/a
	DC/20/04319/KE3	RES permission	womigworth	Kennylands	22/02/2021	4	-	2	U	U	U	2 financial year with completions following in Assumed development will commence in the next	11/ d	II/ d
~	DC/18/04808/RES	RES permission	Stonham Aspal	Thornbush Lane	15/05/2018	1	1 0	1	0	0	0	1 financial year with completions following in	n/a	n/a
	D 0 /4 0 /2 : = 2 = /= = =		s	Fen Barn	42/05/2222							Assumed development will commence in the next		
	DC/19/01533/RES	RES permission	Stonham Earl	Fen Lane High Bank	13/05/2019	1	0	1	0	0	U	1 financial year with completions following in Assumed development will commence in the next	n/a	n/a
	1	I	1	10., 50	24/09/2019							1 financial year with completions following in	n/a	n/a

~ DC/20/00179/RES RES permission Wingfield Top Road 1 5/05/2020 1 1 0 0 0 ~ DC/20/00412/RES RES permission Norton Manor Lodge 25/03/2020 1 1 0 1 0 0 0 ~ DC/20/01828/RES RES permission Battisford Barn Nordor 09/07/2020 1 1 0 1 0 0 0 ~ DC/20/01880/RES RES permission Woolpit green road,	Assumed development will commence in the next financial year with completions following in Assumed development will commence in the next financial year with completions following in Assumed development will commence in the next financial year with completions following in Assumed development will commence in the next financial year with completions following in Assumed development will commence in the next financial year with completions following in Assumed development will commence in the next financial year with completions following in Assumed development will commence in the next financial year with completions following in Assumed development will commence in the next financial year with completions following in Assumed development will commence in the next financial year with completions following in Assumed development will commence in the next financial year with completions following in Assumed development will commence in the next financial year with completions following in Assumed development will commence in the next financial year with completions following in Assumed development will commence in the next financial year with completions following in Assumed development will commence in the next financial year with completions following in 2022/23.	n/a	n/a
DC/20/00412/RES RES permission Norton Manor (code 2 25/03/2020 1 1 0 0 1 0 0 0 0 0 0 0 0 0 0 0 0 0	Assumed development will commence in the next financial year with completions following in Assumed development will commence in the next financial year with completions following in Assumed development will commence in the next financial year with completions following in Assumed development will commence in the next financial year with completions following in Assumed development will commence in the next financial year with completions following in Assumed development will commence in the next financial year with completions following in Assumed development will commence in the next financial year with completions following in Assumed development will commence in the next financial year with completions following in Assumed development will commence in the next financial year with completions following in Assumed development will commence in the next financial year with completions following in Assumed development will commence in the next financial year with completions following in Assumed development will commence in the next financial year with completions following in	n/a	n/a
DC/20/00412/RES RES permission Norton Manor Lodge 25/03/2020 1 1 0 0 0 0 0 0 0 0 0 0 0 0 0 0 0 0	1 financial year with completions following in Assumed development will commence in the next 1 financial year with completions following in Assumed development will commence in the next 1 financial year with completions following in Assumed development will commence in the next 1 financial year with completions following in Assumed development will commence in the next 1 financial year with completions following in Assumed development will commence in the next 1 financial year with completions following in Assumed development will commence in the next 1 financial year with completions following in Assumed development will commence in the next 1 financial year with completions following in Assumed development will commence in the next 1 financial year with completions following in Assumed development will commence in the next 1 financial year with completions following in Assumed development will commence in the next 1 financial year with completions following in Assumed development will commence in the next 1 financial year with completions following in	n/a n/a n/a n/a n/a n/a n/a n/a n/a	n/a
DC/20/01828/RES RES permission Battisford Barn Nordor O9/07/2020 1 1 0 1 0 0 0 0 0	Assumed development will commence in the next financial year with completions following in Assumed development will commence in the next financial year with completions following in Assumed development will commence in the next financial year with completions following in Assumed development will commence in the next financial year with completions following in Assumed development will commence in the next financial year with completions following in Assumed development will commence in the next financial year with completions following in Assumed development will commence in the next financial year with completions following in Assumed development will commence in the next financial year with completions following in Assumed development will commence in the next financial year with completions following in Assumed development will commence in the next financial year with completions following in Assumed development will commence in the next financial year with completions following in	n/a n/a n/a n/a n/a n/a n/a n/a n/a	n/a
DC/20/01828/RES RES permission Battisford Barn Nordor 09/07/2020 1 1 0 0 0 0 0 0 0 0 0 0 0 0 0 0 0 0	1 financial year with completions following in Assumed development will commence in the next 1 financial year with completions following in Assumed development will commence in the next 1 financial year with completions following in Assumed development will commence in the next 1 financial year with completions following in Assumed development will commence in the next 1 financial year with completions following in Assumed development will commence in the next 1 financial year with completions following in Assumed development will commence in the next 1 financial year with completions following in Assumed development will commence in the next 1 financial year with completions following in Assumed development will commence in the next 1 financial year with completions following in Assumed development will commence in the next 1 financial year with completions following in Assumed development will commence in the next 1 financial year with completions following in	n/a n/a n/a n/a n/a n/a n/a n/a	n/a n/a n/a n/a n/a n/a
DC/20/01880/RES RES permission Woolpit Green Farm, 19/08/2020 1 1 0 0 0 0 0 0 0	Assumed development will commence in the next financial year with completions following in Assumed development will commence in the next financial year with completions following in Assumed development will commence in the next financial year with completions following in Assumed development will commence in the next financial year with completions following in Assumed development will commence in the next financial year with completions following in Assumed development will commence in the next financial year with completions following in Assumed development will commence in the next financial year with completions following in Assumed development will commence in the next financial year with completions following in Assumed development will commence in the next financial year with completions following in Assumed development will commence in the next financial year with completions following in	n/a n/a n/a n/a n/a n/a n/a n/a	n/a n/a n/a n/a n/a n/a
Company Comp	Assumed development will commence in the next financial year with completions following in Assumed development will commence in the next financial year with completions following in Assumed development will commence in the next financial year with completions following in Assumed development will commence in the next financial year with completions following in Assumed development will commence in the next financial year with completions following in Assumed development will commence in the next financial year with completions following in Assumed development will commence in the next financial year with completions following in Assumed development will commence in the next financial year with completions following in	n/a n/a n/a n/a n/a n/a	n/a n/a n/a n/a n/a
DC/20/01981/RES RES permission Thurston Barrells Road O3/08/2020 1 1 0 1 0 0 0 0 0	1 financial year with completions following in Assumed development will commence in the next 1 financial year with completions following in Assumed development will commence in the next 1 financial year with completions following in Assumed development will commence in the next 1 financial year with completions following in Assumed development will commence in the next 1 financial year with completions following in Assumed development will commence in the next 1 financial year with completions following in Assumed development will commence in the next 1 financial year with completions following in Assumed development will commence in the next 1 financial year with completions following in Assumed development will commence in the next financial year with completions following in	n/a n/a n/a n/a	n/a n/a n/a n/a n/a
~ DC/20/02656/RES RES permission Bacton West of Netwood O3/09/2020 1 1 0 1 0 0 0 C DC/20/02834/RES RES permission Haughley Haughley Green 11/09/2020 1 1 0 1 0 0 0 C DC/20/03204/RES RES permission Willisham Adjacent Anther 28/09/2020 1 1 0 1 0 0 0 C DC/20/03221/RES RES permission Norton bworth Road 21/09/2020 1 1 0 1 0 0 0 C DC/20/03371/RES RES permission Brome and Oakley Rectory Road 05/10/2020 1 1 0 1 0 0 0 C DC/20/03371/RES RES permission Willows Rookery Barn 07/10/2020 1 1 0 1 0 0 0 C DC/20/03436/RES RES permission Willows <td< td=""><td>Assumed development will commence in the next 1 financial year with completions following in Assumed development will commence in the next 1 financial year with completions following in Assumed development will commence in the next 1 financial year with completions following in Assumed development will commence in the next 1 financial year with completions following in Assumed development will commence in the next 1 financial year with completions following in Assumed development will commence in the next 1 financial year with completions following in Assumed development will commence in the next 1 financial year with completions following in Assumed development will commence in the next 1 financial year with completions following in</td><td>n/a n/a n/a n/a</td><td>n/a n/a n/a n/a n/a</td></td<>	Assumed development will commence in the next 1 financial year with completions following in Assumed development will commence in the next 1 financial year with completions following in Assumed development will commence in the next 1 financial year with completions following in Assumed development will commence in the next 1 financial year with completions following in Assumed development will commence in the next 1 financial year with completions following in Assumed development will commence in the next 1 financial year with completions following in Assumed development will commence in the next 1 financial year with completions following in Assumed development will commence in the next 1 financial year with completions following in	n/a n/a n/a n/a	n/a n/a n/a n/a n/a
C/20/02656/RES RES permission Bacton West Of Nutwood 03/09/2020 1 1 0 1 0 0 0 C/20/02834/RES RES permission Haughley Haughley Green 11/09/2020 1 1 0 1 0	1 financial year with completions following in Assumed development will commence in the next 1 financial year with completions following in Assumed development will commence in the next 1 financial year with completions following in Assumed development will commence in the next 1 financial year with completions following in Assumed development will commence in the next 1 financial year with completions following in Assumed development will commence in the next 1 financial year with completions following in Assumed development will commence in the next 1 financial year with completions following in Assumed development will commence in the next 1 financial year with completions following in	n/a n/a n/a n/a	n/a n/a n/a n/a
Color	Assumed development will commence in the next financial year with completions following in Assumed development will commence in the next financial year with completions following in Assumed development will commence in the next financial year with completions following in Assumed development will commence in the next financial year with completions following in Assumed development will commence in the next financial year with completions following in Assumed development will commence in the next financial year with completions following in	n/a n/a n/a n/a	n/a n/a n/a n/a
C DC/20/02834/RES RES permission Haughley Haughley Green 11/09/2020 1 1 0 1 0	1 financial year with completions following in Assumed development will commence in the next 1 financial year with completions following in Assumed development will commence in the next 1 financial year with completions following in Assumed development will commence in the next 1 financial year with completions following in Assumed development will commence in the next 1 financial year with completions following in Assumed development will commence in the next 1 financial year with completions following in Assumed development will commence in the next financial year with completions following in	n/a n/a n/a	n/a n/a n/a
DC/20/03204/RES RES permission Willisham Adjacent Antler 28/09/2020 1 1 0 1 0 0 0 0	Assumed development will commence in the next 1 financial year with completions following in Assumed development will commence in the next 1 financial year with completions following in Assumed development will commence in the next 1 financial year with completions following in Assumed development will commence in the next 1 financial year with completions following in Assumed development will commence in the next 1 financial year with completions following in Assumed development will commence in the next 1 financial year with completions following in	n/a n/a n/a	n/a n/a n/a
The Old Forge	Assumed development will commence in the next 1 financial year with completions following in Assumed development will commence in the next 1 financial year with completions following in Assumed development will commence in the next 1 financial year with completions following in Assumed development will commence in the next financial year with completions following in	n/a n/a	n/a n/a
C DC/20/03221/RES RES permission Norton Ixworth Road 21/09/2020 1 1 0 1 0 0 0 C DC/20/03371/RES RES permission Brome and Oakley Rectory Road 05/10/2020 1 1 0 1 0 0 0 C DC/20/03436/RES RES permission Willows Rookery Lane 07/10/2020 1 1 0 1 0 0 0 Resthaven Thornbush Lane Earl Stonham Stowmarket Suffolk Suffolk 23/10/2020 1 1 0 1 0 0 0 C DC/20/03506/RES RES permission Stonham Earl IP14 5DX 23/10/2020 1 1 0 1 0 0 0 C DC/20/03719/RES RES permission Little Blakenham Arden House 23/10/2020 1 1 0 1 0 0 0 C DC/20/04531/RES RES permission Thurston Barre	1 financial year with completions following in Assumed development will commence in the next 1 financial year with completions following in Assumed development will commence in the next 1 financial year with completions following in Assumed development will commence in the next financial year with completions following in	n/a	n/a
Composition Brome and Oakley The Chestnuts Rectory Road 05/10/2020 1 1 0 1 0	Assumed development will commence in the next 1 financial year with completions following in Assumed development will commence in the next 1 financial year with completions following in Assumed development will commence in the next financial year with completions following in	n/a	n/a
C DC/20/03371/RES RES permission Brome and Oakley Rectory Road 05/10/2020 1 1 0 1 0 0 0 C DC/20/03436/RES RES permission Willows Rookery Barn 07/10/2020 1 1 0 1 0 0 0 0 Resthaven Thornbush Lane Earl Stonham Stowmarket Suffolk Suffolk 23/10/2020 1 1 0 1 0 <	1 financial year with completions following in Assumed development will commence in the next 1 financial year with completions following in Assumed development will commence in the next financial year with completions following in	,	
C DC/20/03436/RES RES permission Walsham le Willows Rookery Barn Rookery Lane 07/10/2020 1 1 0 1 0 0 0 Resthaven Thornbush Lane Earl Stonham Stowmarket Suffolk Stomham Earl IP14 5DX 23/10/2020 1 1 0 1 0 0 0 C DC/20/03719/RES RES permission Stonham Earl Land Adjacent To Arden House 23/10/2020 1 1 0 1 0 0 0 C DC/20/03719/RES RES permission Little Blakenham Arden House 23/10/2020 1 1 0 1 0 0 0 C DC/20/04531/RES RES permission Thurston Barrells Road 24/02/2021 1 1 0 1 0 0 0	Assumed development will commence in the next financial year with completions following in Assumed development will commence in the next financial year with completions following in	,	
C DC/20/03436/RES RES permission Willows Rookery Lane 07/10/2020 1 1 0 1 0 0 0 Resthaven Thornbush Lane Earl Stonham Stowmarket Suffolk Stowmarket Suffolk 0	1 financial year with completions following in Assumed development will commence in the next financial year with completions following in	n/a	n/a
Resthaven Thornbush Lane Earl Stonham Stowmarket Suffolk DC/20/03506/RES RES permission Stonham Earl IP14 5DX 23/10/2020 1 1 0 1 0 0 0 0	Assumed development will commence in the next financial year with completions following in	11/4	
Thornbush Lane Earl Stonham Stowmarket Suffolk C DC/20/03506/RES RES permission Stonham Earl IP14 5DX 23/10/2020 1 1 0 0 0 Land Adjacent To Arden House 23/10/2020 1 1 0 0 0 C DC/20/04531/RES RES permission Thurston Barrells Road 24/02/2021 1 1 0 0 1 0 0 0	financial year with completions following in		
Earl Stonham Stowmarket Suffolk Color DC/20/03506/RES RES permission Stonham Earl IP14 5DX 23/10/2020 1 1 0 0 0 0 0 0 0 0 0 0 0 0 0 0 0 0	, , , , , , , , , , , , , , , , , , ,		
Composition Stopham Earl Suffolk IP14 5DX 23/10/2020 1 1 0 1 0 0 0 Composition DC/20/03719/RES RES permission Little Blakenham Arden House 23/10/2020 1 1 0 1 0 0 0 Composition DC/20/04531/RES RES permission Thurston Barrells Road 24/02/2021 1 1 0 1 0 0 0			
C DC/20/03506/RES RES permission Stonham Earl IP14 5DX 23/10/2020 1 1 0 1 0 0 0 C DC/20/03719/RES RES permission Little Blakenham Arden House 23/10/2020 1 1 0 1 0 0 0 C DC/20/04531/RES RES permission Thurston Barrells Road 24/02/2021 1 1 0 1 0 0 0	1		
Composition Little Blakenham Land Adjacent To Arden House 23/10/2020 1 1 0 1 0 0 0 Composition DC/20/04531/RES RES permission Thurston Barrells Road 24/02/2021 1 1 0 1 0 0 0	1		
Composition DC/20/03719/RES RES permission Little Blakenham Arden House 23/10/2020 1 1 0 1 0 0 0 Land South Of DC/20/04531/RES RES permission Thurston Barrells Road 24/02/2021 1 1 0 1 0 0 0	1	n/a	n/a
~ DC/20/04531/RES RES permission Thurston Barrells Road 24/02/2021 1 1 0 1 0 0 0	Assumed development will commence in the next	,	,
~ DC/20/04531/RES RES permission Thurston Barrells Road 24/02/2021 1 1 0 0 0 0	1 financial year with completions following in	n/a	n/a
	Assumed development will commence in the next 1 financial year with completions following in	n/a	n/a
I IWINE HOUSE I I I I I I I I I I I I I I I I I I I	Assumed development will commence in the next	11/4	11/ a
C/20/04953/RES RES permission Wortham Rectory Road 19/02/2021 1 1 0 1 0 0 0	1 financial year with completions following in	n/a	n/a
Willowmere	Assumed development will commence in the next	,	
Combs Lane DC/20/05760/RES RES permission Great Finborough Combs Lane 10/02/2021 1 1 0 1 0 0	1 financial year with completions following in	n/a	n/a
Land West Of The	Assumed development will commence in the next		
Column DC/20/05790/RES RES permission Drinkstone Street 28/01/2021 1 1 0 1 0 0	1 financial year with completions following in	n/a	n/a
The Old Post DC/20/05931/RES RES permission Thornham Magna Office 12/02/2021 1 1 0 1 0 0 0	Assumed development will commence in the next	/-	- /-
DC/20/05931/RES RES permission Thornham Magna Office 12/02/2021 1 1 0 1 0 0 Land Adjacent To Land Ad	1 financial year with completions following in Assumed development will commence in the next	n/a	n/a
Colors DC/21/00579/RES RES permission Little Finborough Four Winds 22/03/2021 1 1 0 1 0 0 0 0	1 financial year with completions following in	n/a	n/a
Del Zej des 7 street in the second se	Initiaticial year with completions following in	11/ 4	11/4
Outline permission			
Land North Of	Assumed reserved matters application will be		
LS01.44 DC/20/03619/OUT OUT permission Combs Bildeston Road 20/10/2020 9 9 0 0 0 9	9 approved in the next financial year with	n/a	n/a
Land To The East	Assumed reserved matters application will be		,
C/20/05053/OUT OUT permission Elmswell Of Oak Lane 29/01/2021 9 9 0 0 9 0 Land At	9 approved in the next financial year with Assumed reserved matters application will be	n/a	n/a
~ M /4238/16/OUT OUT permission Tostock Perkins Way 05/02/2019 9 9 0 0 0 9	9 approved in the next financial year with	n/a	n/a
Land West Of	Assumed reserved matters application will be	.1/ 0	
~ DC/20/01174/OUT OUT permission Combs Tannery Road 24/11/2020 8 8 0 0 0 0	8 approved in the next financial year with	n/a	n/a
Land South Of	Assumed reserved matters application will be		
LA010 DC/20/01927/OUT OUT permission Great Blakenham Chalk Hill Lane 21/12/2020 8 8 0 0 0 8	8 approved in the next financial year with	n/a	n/a
Manor Farm	Assumed reserved matters application will be	, 🗔	
~ DC/20/01701/OUT OUT permission Battisford Church Road 14/08/2020 7 7 0 0 7 0 0	7 approved in the next financial year with	n/a	n/a
Land South Of DC/18/04264/OUT OUT permission Elmswell Field View 13/03/2019 6 6 0 0 0 6 0 0	Assumed reserved matters application will be	n/a	2/2
DC/18/04264/OUT OUT permission Elmswell Field View 13/03/2019 6 6 0 0 6 0 0 White House White House Incompany of the permission	6 approved in the next financial year with Assumed reserved matters application will be	II/d	n/a
C/20/04375/OUT OUT permission Elmswell Barns 06/01/2021 6 6 0 0 0 6	6 approved in the next financial year with	n/a	n/a
Honey Pot Farm	Assumed reserved matters application will be	7-	- 4 -
Caravan Park 03/04/2019 5 5 0 0 5 0 0 0 5 0 0 0 0 5 0 0 0 0 0	5 approved in the next financial year with	n/a	n/a
The Uplands The Uplands	Assumed reserved matters application will be		
~ DC/20/03965/OUT OUT permission Stowmarket Stowupland Road 05/11/2020 5 5 0 0 0 5	5 approved in the next financial year with	n/a	n/a
Land To The Rear	Assumed reserved matters application will be		,
Composition Composition Stonham Aspal Of The Leas 07/02/2019 5 4 0 0 4 0 0	4 approved in the next financial year with	n/a	n/a
Green Farmhouse (%)	Assumed reserved matters application will be 4 approved in the next financial year with	n/a	n/a
1° IDC/18/05064/011 IOTH permission IWortham Utormerly I 15/01/20191 // // // // // // // // // // // // //	7	11/ 0	11/ a
C DC/18/05064/OUT OUT permission Wortham (formerly 15/01/2019 4 4 0 0 4 0 0 Red House Farm Red House F	Assumed reserved matters application will be		

	D C /4 C /C C C A / C U T		. .	Land West Of	00/04/2020	l .					Assumed reserved matters application will be	,	, '
~	DC/19/02021/OUT	OUT permission	Norton	Ixworth Road Land At Howards	09/01/2020	4	4	0	0	4 0	0 4 approved in the next financial year with Assumed reserved matters application will be	n/a	n/a
~	DC/19/03712/OUT	OUT permission	Wortham	Close	02/01/2020		1		0	4 0	0 4 approved in the next financial year with	n/a	n/a
	DC/13/03/12/001	OUT permission	VVOITIIAIII	The Bungalow	02/01/2020	4	4	<u> </u>	0	4 0	Assumed reserved matters application will be	11/4	11/ a
~	DC/19/00851/OUT	OUT permission	Bacton	Church Road	16/04/2019	3	3	ا	0	3 0	0 3 approved in the next financial year with	n/a	n/a
		Confidence		Land Adjacent	10/0:/2013						Assumed reserved matters application will be	.,,=	.,,=
~	DC/19/00865/OUT	OUT permission	Barham	Thornley	04/11/2019	3	3	o	0	3 0	0 3 approved in the next financial year with	n/a	n/a
		·		Land To The Rear							Assumed reserved matters application will be		
~	DC/19/01441/OUT	OUT permission	Laxfield	Of Suffolk House	21/05/2019	3	3	0	0	3 0	0 3 approved in the next financial year with	n/a	n/a
				Land On The East							Assumed reserved matters application will be		,
~	DC/19/02698/OUT	OUT permission	Wortham	Side Of	09/04/2020	3	3	0	0	3 0	0 3 approved in the next financial year with	n/a	n/a
				Jockeys Hall							Assumed reserved matters application will be		1
~	DC/19/02739/OUT	OUT permission	Combs	Jockeys Lane	29/05/2020	3	3	0	0	3 0	0 3 approved in the next financial year with	n/a	n/a
		L	L	holly lodge,		_					Assumed reserved matters application will be	l ,	1
~	DC/19/04317/OUT	OUT permission	Elmswell	cross street.	08/11/2019	3	3	0	0	3 0	0 3 approved in the next financial year with	n/a	n/a
~	DC/18/01268/OUT	OUT normission	Drinkstone	Land On The North Side Of Shortgate	20/06/2018	,	١,		0		Assumed reserved matters application will be 2 approved in the next financial year with	2/2	7/2
	DC/18/01268/001	OUT permission	Drinkstone	Hedgerows	20/00/2018			<u> </u>	U	2 0	Assumed reserved matters application will be	n/a	n/a
~	DC/18/02553/OUT	OUT permission	Elmswell	Grove Lane	20/08/2018	,	,	ا	0	2 0	0 2 approved in the next financial year with	n/a	n/a
	50,10,02333,001	oo i perimosion	Emiswen	Green Farm	20/00/2010			 			Assumed reserved matters application will be	11/4	11/4
~	DC/18/02761/OUT	OUT permission	Barham	Barham Green	02/08/2019	2	2	o	0	2 0	0 2 approved in the next financial year with	n/a	n/a
	-, -, - ,			Kenzel	, , , , , , ,						Assumed reserved matters application will be	, ,	
~	DC/18/04102/OUT	OUT permission	Creeting St Mary	Creeting Bottoms	30/11/2018	2	2	0	0	2 0	0 2 approved in the next financial year with	n/a	n/a
				Land Opposite							Assumed reserved matters application will be		
~	DC/18/04801/OUT	OUT permission	Horham	Wheatcrofts	05/12/2019	2	2	0	0	2 0	0 2 approved in the next financial year with	n/a	n/a
				Mill Cottage							Assumed reserved matters application will be		
~	DC/19/01699/OUT	OUT permission	Stonham Aspal	Mill Green	29/05/2019	2	2	0	0	2 0	0 2 approved in the next financial year with	n/a	n/a
				Park House							Assumed reserved matters application will be	l .	. '
~	DC/19/01839/OUT	OUT permission	Mendlesham	Brockford Road	12/06/2019	2	2	0	0	2 0	0 2 approved in the next financial year with	n/a	n/a
	DO /40 /04076 /01/T			Hedgerows	45/40/2020						Assumed reserved matters application will be	,	· '
~	DC/19/01876/OUT	OUT permission	Elmswell	Grove Lane Land At Navarac	15/10/2020	2		0	0	2 0	2 approved in the next financial year with Assumed reserved matters application will be	n/a	n/a
~	DC/19/02224/OUT	OUT permission	Thurston	Great Green	20/06/2019	,	,		0	2	0 2 approved in the next financial year with	n/a	n/a
	DC/19/02224/001	Out bettilission	THUISTOIL	Orchard Haven	20/00/2019			4	0	2 0	Assumed reserved matters application will be	11/4	II/a
~	DC/19/04868/OUT	OUT permission	Creeting St Mary	All Saints Road	31/01/2020	,	2	ا	0	2 0	0 2 approved in the next financial year with	n/a	n/a
	20,13,01000,001	oo i perimosion	Creeting St Wary	Land Adjacent To 2	31/01/2020			 			Assumed reserved matters application will be	11/4	11/4
~	DC/19/05572/OUT	OUT permission	Combs	Oak Thatch	06/02/2020	2	2	o	0	2 0	0 2 approved in the next financial year with	n/a	n/a
		·		Land West Of							Assumed reserved matters application will be		
~	DC/19/05860/OUT	OUT permission	Norton	Ixworth Road	10/03/2020	2	2	0	0	2 0	0 2 approved in the next financial year with	n/a	n/a
				Land At White Rigg							Assumed reserved matters application will be		
~	DC/20/00801/OUT	OUT permission	Haughley	Haughley Green	05/05/2020	2	2	0	0	2 0	0 2 approved in the next financial year with	n/a	n/a
			1	Land Off							Assumed reserved matters application will be		. '
~	DC/20/02923/OUT	OUT permission	Thorndon	The Street	22/10/2020	2	2	0	0	2 0	0 2 approved in the next financial year with	n/a	n/a
	DC /20 /02000 /OUT	OUTii	Nontro	Land West Of	44 /00 /2020	,	١ ,				Assumed reserved matters application will be		
	DC/20/02990/OUT	OUT permission	Norton	Ixworth Road Land At Grange	11/09/2020			U	U	2 0	0 2 approved in the next financial year with Assumed reserved matters application will be	n/a	n/a
~	DC/20/03721/OUT	OUT permission	Creeting St Mary	1	08/12/2020	,	,		0	2 0	0 2 approved in the next financial year with	n/a	n/a
<u> </u>	DC/20/03/21/001	OOT PETHIOSION	Creeting St Ividiy	Farm 3 Chalk Hill Lane	00/12/2020			U	U	2 0	Assumed reserved matters application will be	11/4	11/ a
~	DC/20/05205/OUT	OUT permission	Great Blakenham	Great Blakenham	14/01/2021	3	2	0	0	2 0	0 2 approved in the next financial year with	n/a	n/a
	-, -,	- p		Land Adjacent To	,,	<u> </u>					Assumed reserved matters application will be	.,,	.,,=
~	DC/21/00447/OUT	OUT permission	Great Bricett	Base Garage	24/03/2021	2	2	. 0	0	2 0	0 2 approved in the next financial year with	n/a	n/a
				Poplar Farm,							Assumed reserved matters application will be		
~	DC/17/04197/OUT	OUT permission	Thurston	Great Green,	13/09/2018	1	1	. 0	0	1 0	0 1 approved in the next financial year with	n/a	n/a
				56 Ducksen Road							Assumed reserved matters application will be		
~	DC/18/00545/OUT	OUT permission	Mendlesham	Mendlesham	03/04/2018	1	1	. 0	0	1 0	0 1 approved in the next financial year with	n/a	n/a
				Land On The North	_						Assumed reserved matters application will be		
~	DC/18/01293/OUT	OUT permission	Stowupland	Side Of	29/05/2018	1	1	. 0	0	1 0	1 approved in the next financial year with	n/a	n/a
	DC/40/04/403/04/T	OUT massissis	Connetic - St. 11	Land Adjacent To 2	06/06/06					1	Assumed reserved matters application will be		
~	DC/18/01493/OUT	OUT permission	Creeting St Mary	St Marys Road	06/06/2018	1	1	0	0	1 0	1 approved in the next financial year with	n/a	n/a
~	DC/18/01010/OUT	OUT parmission	Barham	The Sorrel Horse Norwich Road	28/06/2018	.	4		0	1	Assumed reserved matters application will be 1 approved in the next financial year with	n/a	n/a
	DC/18/01910/OUT	OUT permission	Dailialli	Land North East Of	20/00/2018	 	1	U	U	1 0	Assumed reserved matters application will be	11/4	n/a
~	DC/18/01925/OUT	OUT permission	Needham Market	Gipping View	25/06/2018	1	1	0	0	1 0	1 approved in the next financial year with	n/a	n/a
	50,10,01323,001	COT PETITIOSION	.vccanani iviai ket	Abbots Lodge	23/00/2010	 	1	U	U	1 0	Assumed reserved matters application will be	11/4	11/ 0
~	DC/18/05409/OUT	OUT permission	Drinkstone	The Street	04/02/2019	1	1	0	0	1 0	0 1 approved in the next financial year with	n/a	n/a
		<u> </u>	1	Meadowbank	, - ,						Assumed reserved matters application will be	<u> </u>	
~	DC/19/00317/OUT	OUT permission	Finningham	Farm	12/03/2019	1	1	. 0	0	1 0	1 approved in the next financial year with	n/a	n/a
				8 Newton Road							Assumed reserved matters application will be		
~	DC/19/01291/OUT	OUT permission	Stowmarket	Stowmarket	08/05/2019	1	1	. 0	0	1 0	0 1 approved in the next financial year with	n/a	n/a
	-												

,	DC/10/04350/317	OUT nonectories	Mallia	Land West Of	12/05/2212						Assumed reserved matters application will be	/-	- 1-
	DC/19/01369/OUT	OUT permission	Mellis	Manor Farm Land Adjacent To	13/05/2019	1	1	0	0 1	0 0	1 approved in the next financial year with Assumed reserved matters application will be	n/a	n/a
	DC/19/01566/OUT	OUT permission	Creeting St Mary	Whiston	13/11/2019	1	1	0	0 1	0 0	1 approved in the next financial year with	n/a	n/a
		l l l l l l l l l l l l l l l l l l l	compense,	Land Adjacent BT	10/11/2013	-					Assumed reserved matters application will be	.,, 2	.,, 2
	DC/19/01604/OUT	OUT permission	Rattlesden	Exchange	11/07/2019	1	1	0	0 1	0 0	1 approved in the next financial year with	n/a	n/a
				The cottage,							Assumed reserved matters application will be		
	DC/19/02226/OUT	OUT permission	Fressingfield	church street,	28/11/2019	1	1	0	0 1	0 0	1 approved in the next financial year with	n/a	n/a
		L		Land Adjacent To	22/22/22/2						Assumed reserved matters application will be	,	,
	DC/19/03681/OUT	OUT permission	Thurston	Navarac Highfield	23/09/2019	1	1	. 0	0 1	0 0	1 approved in the next financial year with Assumed reserved matters application will be	n/a	n/a
	DC/19/04441/OUT	OUT permission	Creeting St Mary	All Saints Road	28/10/2019	1	1	0	0 1	0 0	1 approved in the next financial year with	n/a	n/a
	DC/13/04441/001	OOT permission	Creeting Striviary	Land South Of	28/10/2019	1		. ,	1	0 0	Assumed reserved matters application will be	11/ 4	11/4
	DC/19/05114/OUT	OUT permission	Thurston	Barrells Road	16/04/2020	1	1	0	0 1	0 0	1 approved in the next financial year with	n/a	n/a
				Land At Navarac							Assumed reserved matters application will be		
	DC/19/05155/OUT	OUT permission	Thurston	Great Green	20/12/2019	1	1	0	0 1	0 0	1 approved in the next financial year with	n/a	n/a
				Land South Of							Assumed reserved matters application will be	_	
	DC/19/05357/OUT	OUT permission	Stowlangtoft	Glebe Farm	10/01/2020	1	1	0	0 1	0 0	1 approved in the next financial year with	n/a	n/a
	DC/19/05446/OUT	OUT permission	Mothordon	Cedar Lodge	45 /04 /2020		1		1		Assumed reserved matters application will be	2/2	n/a
	DC/19/05446/001	OUT permission	Wetherden	Kates Lane 3 Lower Crescent	15/01/2020	1	1	U	0 1	0 0	1 approved in the next financial year with Assumed reserved matters application will be	n/a	n/a
	DC/19/05663/OUT	OUT permission	Barham	Barham	13/01/2020	1	1	0	0 1	0 0	1 approved in the next financial year with	n/a	n/a
	DC/15/05005/001	OOT permission	Burnam	24 Gainsborough	13/01/2020	1		<u> </u>	1		Assumed reserved matters application will be	11/ 4	11/4
	DC/20/00948/OUT	OUT permission	Stowmarket	Road	28/04/2020	1	1	0	0 1	0 0	1 approved in the next financial year with	n/a	n/a
				Caravan							Assumed reserved matters application will be		
	DC/20/01866/OUT	OUT permission	Wingfield	Royalty Hall	15/07/2020	1	1	0	0 1	0 0	1 approved in the next financial year with	n/a	n/a
				Land North Of							Assumed reserved matters application will be	_	
	DC/20/02334/OUT	OUT permission	Yaxley	Mellis Road Yaxley	13/08/2020	1	1	0	0 1	0 0	1 approved in the next financial year with	n/a	n/a
	DC /20 /022 4C /OUT	OUT remains	Camaha	Land At Moats Tye	10/00/2020		1				Assumed reserved matters application will be	- /-	- /-
	DC/20/02346/OUT	OUT permission	Combs	Combs 63 Norwich Road	10/08/2020	1	1	U	0 1	0 0	1 approved in the next financial year with Assumed reserved matters application will be	n/a	n/a
	DC/20/03037/OUT	OUT permission	Barham	Barham	11/09/2020	4	1	0	0 1	0 0	1 approved in the next financial year with	n/a	n/a
	50,20,03037,001	oo i permission	Barnam	Southfield	11/03/2020	1		<u> </u>	1		Assumed reserved matters application will be	11/ 4	11/4
	DC/20/03229/OUT	OUT permission	Cotton	3 Stonham Road	22/09/2020	1	1	0	0 1	0 0	1 approved in the next financial year with	n/a	n/a
				Land Adjacent To							Assumed reserved matters application will be		
	DC/20/03975/OUT	OUT permission	Cotton	Broad View	08/12/2020	1	1	0	0 1	0 0	1 approved in the next financial year with	n/a	n/a
				Land South Of Mill							Assumed reserved matters application will be		_
	DC/20/04045/OUT	OUT permission	Yaxley	House	09/11/2020	1	1	0	0 1	0 0	1 approved in the next financial year with	n/a	n/a
	DC/20/04274/OUT	OUT permission	Creeting St Mary	Land Rear Of 13 All Saints Road	10/12/2020		1		1		Assumed reserved matters application will be 1 approved in the next financial year with	n/a	n/a
	DC/20/04274/001	OUT permission	Creeting St Wary	Land Adjacent To	10/12/2020	1		u v	0 1	0 0	Assumed reserved matters application will be	11/ a	11/ a
	DC/20/04430/OUT	OUT permission	Hinderclay	Redvers	18/01/2021	1	1	0	0 1	0 0	1 approved in the next financial year with	n/a	n/a
	-, -,			Land South Of	-,-,-						Assumed reserved matters application will be		,
	DC/20/04710/OUT	OUT permission	Stonham Earl	Fieldfare	14/12/2020	1	1	0	0 1	0 0	1 approved in the next financial year with	n/a	n/a
				Land Adjoining 8									
				Gracechurch									
				Street							Assumed reserved matters application will be		
	DC /20 /2240 /OUT	OUTii	Dahauhau	Debenham	4.4/00/2020	ا ا					approved in the next financial year with	- 1-	
	DC/20/2318/OUT	OUT permission	Debenham	Suffolk Land East Of	14/08/2020	1	1	. 0	0 1	0 0	1 completions following in 2023/24. Assumed reserved matters application will be	n/a	n/a
	DC/20/02523/OUT	OUT permission	Laxfield	Bickers Hill Road	28/10/2020	ا	-8		0 -8	0 0	-8 approved in the next financial year with	n/a	n/a
	DC/20/02323/001			Dickers Hill Roda	20/10/2020	٥		, v	0	o o	blapproved in the next infallelat year with	11/ u	ny u
mitted Development													
mitted Development				Former Pig Barn At							Assumed development will commence in the next		
	DC/20/00045/AGDW		Gislingham	Lodge Farm	02/03/2020	5	5	0	5 0	0 0	Assumed development will commence in the next financial year with completions following in	n/a	n/a
		Prior Approval (Agri)		Lodge Farm Elm Farm	02/03/2020		5	0	5 0	0 0	5 financial year with completions following in Assumed development will commence in the next	n/a	
	DC/20/00045/AGDW DC/20/03170/AGDW	Prior Approval (Agri)	Gislingham Little Blakenham	Lodge Farm Elm Farm Somersham Road			5	0 0	5 0	0 0	5 financial year with completions following in Assumed development will commence in the next 5 financial year with completions following in		n/a n/a
	DC/20/03170/AGDW	Prior Approval (Agri) Prior Approval (Agri)	Little Blakenham	Lodge Farm Elm Farm Somersham Road Corner Farm	02/03/2020	5	5	0	5 0	0 0	5 financial year with completions following in Assumed development will commence in the next 5 financial year with completions following in Assumed development will commence in the next	n/a n/a	n/a
		Prior Approval (Agri) Prior Approval (Agri)		Lodge Farm Elm Farm Somersham Road Corner Farm Banyards Green	02/03/2020	5		0 0	5 0 5 0	0 0 0 0 0 0	5 financial year with completions following in Assumed development will commence in the next 5 financial year with completions following in Assumed development will commence in the next 5 financial year with completions following in	n/a	
·	DC/20/03170/AGDW DC/20/04724/AGDW	Prior Approval (Agri) Prior Approval (Agri) Prior Approval (Agri)	Little Blakenham Laxfield	Lodge Farm Elm Farm Somersham Road Corner Farm Banyards Green Ashes Farm	02/03/2020 23/09/2020 10/12/2020	5	5 5	0 0	5 0 5 0	0 0 0 0 0 0 0 0 0 0 0 0 0 0 0 0 0 0 0 0	5 financial year with completions following in Assumed development will commence in the next 5 financial year with completions following in Assumed development will commence in the next 5 financial year with completions following in Assumed development will commence in the next	n/a n/a n/a	n/a n/a
	DC/20/03170/AGDW	Prior Approval (Agri) Prior Approval (Agri) Prior Approval (Agri)	Little Blakenham	Lodge Farm Elm Farm Somersham Road Corner Farm Banyards Green	02/03/2020	5	5 5 5	0 0 0	5 0 5 0 4 0	0 0 0 0 0 0 0 0 0 0 0 0 0 0 0 0 0 0 0	5 financial year with completions following in Assumed development will commence in the next 5 financial year with completions following in Assumed development will commence in the next 5 financial year with completions following in Assumed development will commence in the next 4 financial year with completions following in	n/a n/a	n/a
	DC/20/03170/AGDW DC/20/04724/AGDW DC/20/02876/AGDW	Prior Approval (Agri) Prior Approval (Agri) Prior Approval (Agri) Prior Approval (Agri)	Little Blakenham Laxfield Mendlesham	Lodge Farm Elm Farm Somersham Road Corner Farm Banyards Green Ashes Farm Oak Farm Lane	02/03/2020 23/09/2020 10/12/2020 07/09/2020	5	5 5 5 4		5 0 5 0 4 0		5 financial year with completions following in Assumed development will commence in the next 5 financial year with completions following in Assumed development will commence in the next 5 financial year with completions following in Assumed development will commence in the next 4 financial year with completions following in Assumed development will commence in the next	n/a n/a n/a	n/a n/a n/a
	DC/20/03170/AGDW DC/20/04724/AGDW	Prior Approval (Agri) Prior Approval (Agri) Prior Approval (Agri) Prior Approval (Agri)	Little Blakenham Laxfield Mendlesham Wetheringsett cum	Lodge Farm Elm Farm Somersham Road Corner Farm Banyards Green Ashes Farm Oak Farm Lane Green Farm	02/03/2020 23/09/2020 10/12/2020	5	5 5 5 4		5 0 5 0 4 0 4 0		5 financial year with completions following in Assumed development will commence in the next 5 financial year with completions following in Assumed development will commence in the next 5 financial year with completions following in Assumed development will commence in the next 4 financial year with completions following in	n/a n/a n/a n/a	n/a n/a
	DC/20/03170/AGDW DC/20/04724/AGDW DC/20/02876/AGDW	Prior Approval (Agri)	Little Blakenham Laxfield Mendlesham Wetheringsett cum	Lodge Farm Elm Farm Somersham Road Corner Farm Banyards Green Ashes Farm Oak Farm Lane Green Farm Pages Green	02/03/2020 23/09/2020 10/12/2020 07/09/2020	5 5 4 4	5 5 5 4 4		5 0 5 0 4 0 4 0		5 financial year with completions following in Assumed development will commence in the next financial year with completions following in Assumed development will commence in the next financial year with completions following in Assumed development will commence in the next financial year with completions following in Assumed development will commence in the next financial year with completions following in	n/a n/a n/a n/a	n/a n/a n/a
	DC/20/03170/AGDW DC/20/04724/AGDW DC/20/02876/AGDW DC/20/03990/AGDW DC/20/05796/AGDW	Prior Approval (Agri)	Little Blakenham Laxfield Mendlesham Wetheringsett cum Brockford	Lodge Farm Elm Farm Somersham Road Corner Farm Banyards Green Ashes Farm Oak Farm Lane Green Farm Pages Green Buildings At Lime Tree Farm Mill Green Farm	02/03/2020 23/09/2020 10/12/2020 07/09/2020 10/11/2020 17/02/2021	5 5 4 4 4	5 5 5 4 4	0 0 0 0 4 0	5 0 5 0 4 0 4 0		5 financial year with completions following in Assumed development will commence in the next financial year with completions following in Assumed development will commence in the next financial year with completions following in Assumed development will commence in the next financial year with completions following in Assumed development will commence in the next financial year with completions following in Assumed development will commence in the next	n/a n/a n/a n/a n/a n/a	n/a n/a n/a n/a
	DC/20/03170/AGDW DC/20/04724/AGDW DC/20/02876/AGDW DC/20/03990/AGDW	Prior Approval (Agri)	Little Blakenham Laxfield Mendlesham Wetheringsett cum Brockford	Lodge Farm Elm Farm Somersham Road Corner Farm Banyards Green Ashes Farm Oak Farm Lane Green Farm Pages Green Buildings At Lime Tree Farm Mill Green Farm Debenham Road	02/03/2020 23/09/2020 10/12/2020 07/09/2020 10/11/2020	5 5 4 4 4	5 5 5 4 4 4		5 0 5 0 4 0 4 0 4 0		5 financial year with completions following in Assumed development will commence in the next financial year with completions following in Assumed development will commence in the next financial year with completions following in Assumed development will commence in the next financial year with completions following in Assumed development will commence in the next financial year with completions following in Assumed development will commence in the next financial year with completions following in Assumed development will commence in the next financial year with completions following in Assumed development will commence in the next	n/a n/a n/a n/a n/a	n/a n/a n/a n/a
	DC/20/03170/AGDW DC/20/04724/AGDW DC/20/02876/AGDW DC/20/03990/AGDW DC/20/05796/AGDW DC/18/01817/AGDW	Prior Approval (Agri)	Little Blakenham Laxfield Mendlesham Wetheringsett cum Brockford Stradbroke Stonham Aspal	Lodge Farm Elm Farm Somersham Road Corner Farm Banyards Green Ashes Farm Oak Farm Lane Green Farm Pages Green Buildings At Lime Tree Farm Mill Green Farm Debenham Road 2 Fields Farm	02/03/2020 23/09/2020 10/12/2020 07/09/2020 10/11/2020 17/02/2021 11/07/2018	5 5 4 4 4 3	5 5 5 4 4 4 3		5 0 5 0 4 0 4 0 4 0		5 financial year with completions following in Assumed development will commence in the next financial year with completions following in Assumed development will commence in the next financial year with completions following in Assumed development will commence in the next financial year with completions following in Assumed development will commence in the next financial year with completions following in Assumed development will commence in the next financial year with completions following in Assumed development will commence in the next financial year with completions following in Assumed development will commence in the next	n/a n/a n/a n/a n/a n/a n/a n/a	n/a n/a n/a n/a n/a
	DC/20/03170/AGDW DC/20/04724/AGDW DC/20/02876/AGDW DC/20/03990/AGDW DC/20/05796/AGDW	Prior Approval (Agri)	Little Blakenham Laxfield Mendlesham Wetheringsett cum Brockford Stradbroke	Lodge Farm Elm Farm Somersham Road Corner Farm Banyards Green Ashes Farm Oak Farm Lane Green Farm Pages Green Buildings At Lime Tree Farm Mill Green Farm Debenham Road	02/03/2020 23/09/2020 10/12/2020 07/09/2020 10/11/2020 17/02/2021	5 5 4 4 4 3	5 5 5 4 4 4 4 3		5 0 5 0 4 0 4 0 4 0 3 0		5 financial year with completions following in Assumed development will commence in the next financial year with completions following in Assumed development will commence in the next financial year with completions following in Assumed development will commence in the next financial year with completions following in Assumed development will commence in the next financial year with completions following in Assumed development will commence in the next financial year with completions following in Assumed development will commence in the next financial year with completions following in Assumed development will commence in the next	n/a n/a n/a n/a n/a n/a	n/a n/a n/a n/a

									_						
				Progress Farm									Assumed development will commence in the next		
~	DC/20/05364/AGDW	Prior Approval (Agri)	Wetherden	Base Green	07/01/2021	3	3	0	3	0	0	0	3 financial year with completions following in	n/a	n/a
				Mattins Barn									Assumed development will commence in the next		
~	DC/18/03163/AGDW	Prior Approval (Agri)	Weybread	Pear Tree Farm	05/09/2018	2	2	0	2	0	0	0	2 financial year with completions following in	n/a	n/a
				Hedgerows									Assumed development will commence in the next		
~	DC/19/00883/AGDW	Prior Approval (Agri)	Denham	Hoxne Road	24/02/2020	2	2	0	2	0	0	0	2 financial year with completions following in	n/a	n/a
				Harveys Garden									Assumed development will commence in the next		
~	DC/19/05392/AGW	Prior Approval (Agri)	Thurston	Plants	14/01/2020	2	2	0	2	0	0	0	2 financial year with completions following in	n/a	n/a
				Barn At Buena									Assumed development will commence in the next		
~	DC/19/05594/AGDW	Prior Approval (Agri)	Mendham	Vista	08/09/2020	2	2	0	2	0	0	0	2 financial year with completions following in	n/a	n/a
				Flowton Hall Barns									Assumed development will commence in the next		
~	DC/19/05927/OFDW	Prior Approval (Office)	Flowton	Flowton Hall	23/03/2020	2	2	0	2	0	0	0	2 financial year with completions following in	n/a	n/a
				Rishangles Hall									Assumed development will commence in the next		
~	DC/20/00266/AGDW	Prior Approval (Agri)	Rishangles	Eye Road	04/05/2020	2	2	0	2	0	0	0	2 financial year with completions following in	n/a	n/a
				Barn A									Assumed development will commence in the next		
~	DC/20/02093/AGDW	Prior Approval (Agri)	Crowfield	Buildings And Yard	18/09/2020	2	2	0	2	0	0	0	2 financial year with completions following in	n/a	n/a
				Barns 1 And 2									Assumed development will commence in the next		
~	DC/20/02879/AGDW	Prior Approval (Agri)	Cotton	Hemphalls Farm	07/09/2020	2	2	0	2	0	0	0	2 financial year with completions following in	n/a	n/a
		11 (07		Joli Farm									Assumed development will commence in the next	,	·
~	DC/18/01234/AGDW	Prior Approval (Agri)	Drinkstone	Hill Farm Lane	23/05/2018	1	1	l o	1	0	0	0	1 financial year with completions following in	n/a	n/a
				Brick Kiln Cottage	.,,								Assumed development will commence in the next	,	· · · · · · · · · · · · · · · · · · ·
~	DC/18/01451/LCE	Prior Approval (Lawful D	eWevbread	Mill Lane	13/06/2018	1	1		1	0	0	0	1 financial year with completions following in	n/a	n/a
	-, -,	the standard and	1, 1, 1, 1, 1, 1, 1, 1, 1, 1, 1, 1, 1, 1	Mixing House	-,,		_						Assumed development will commence in the next	,-	7-
~	DC/18/01914/AGDW	Prior Approval (Agri)	Hessett	Malting Farm	04/07/2018	1	1		1	0	0	0	1 financial year with completions following in	n/a	n/a
	25, 25, 5151 1, 1.35 1		1.000000	Charro Lodge	0.,0.,2010		-	<u> </u>	-			-	Assumed development will commence in the next	, ۵	.,, u
~	DC/18/02991/LCE	Prior Approval (Lawful D	e Fressingfield	Storeys Lane	31/07/2018	1	1	ار	1	0	0	0	1 financial year with completions following in	n/a	n/a
	DC/10/02331/102	Thor Approval (Lawran D	CI TC33IIIgIICIU	The Barn	31/07/2010		-	1		<u> </u>	-	-	Assumed development will commence in the next	11/ 4	ii/ u
~	DC/19/01837/AGDW	Prior Approval (Agri)	Combs	Holy Oak Farm	10/06/2019	1	1	ا ا	1	0	0	0	1 financial year with completions following in	n/a	n/a
	BC/13/01037/AGBW	Trioi Approvai (Agri)	COITIDS	Barn	10/00/2013			1		<u> </u>	<u> </u>	-	Assumed development will commence in the next	11/ α	11/ 0.
~	DC/19/01936/AGDW	Prior Approval (Agri)	Botesdale	Lodge Farm	07/06/2019	1	1		1	0	0	0	1 financial year with completions following in	n/a	n/a
	DC/19/01930/AGDW	Frior Approvar (Agri)	botesuale	Stoke Farm	07/00/2019			4	-	<u> </u>	- 0	U	Assumed development will commence in the next	11/ a	11/ a
~	DC/10/03130/AGDW	Prior Approval (Agri)	Battisford	Battisford	17/06/2019	1	1		1				· ·	n/a	n/a
	DC/19/02139/AGDW	Prior Approvar (Agri)	Battisioiu	The Barn	17/00/2019			4	1	- U	U	0	1 financial year with completions following in	II/a	11/ a
~	DC/10/03301/ACD	Drien Americal (Amri)	Dielsieeleell	Briar Lane	01/00/2010	1	1		1				Assumed development will commence in the next	- /-	- /-
-	DC/19/02381/AGD	Prior Approval (Agri)	Rickinghall	Land East Of	01/08/2019	1	. 1	4	1	U	U	U	1 financial year with completions following in	n/a	n/a
	DC/10/03733/ACDW	Dui a u A a a a a a a l (A a a i)	A the alimentan	1	40/07/2040				1				Assumed development will commence in the next	- /-	- /-
~	DC/19/02/23/AGDW	Prior Approval (Agri)	Athelington	Horham Road	18/07/2019	1	. 1	U	1	U	U	U	1 financial year with completions following in	n/a	n/a
	DC /40 /024 00 /4 CD	Dui a u A a a a a a a l (A a a i)	Duintatana	Cambourne Farm	22/00/2040				4				Assumed development will commence in the next	/ -	- 1-
-	DC/19/03109/AGD	Prior Approval (Agri)	Drinkstone	Rattlesden Road	22/08/2019	1	. 1	U	1	U	U	U	1 financial year with completions following in	n/a	n/a
				Cotton Hall	20/10/2010								Assumed development will commence in the next	,	,
~	DC/19/04079/AGDW	Prior Approval (Agri)	Cotton	Cotton Hall Lane	09/10/2019	1	. 1	0	1	0	0	0	1 financial year with completions following in	n/a	n/a
				Agricultural									Assumed development will commence in the next		
~	DC/19/04932/AGDW	Prior Approval (Agri)	Stonham Earl	Outbuilding	03/12/2019	1	. 1	0	1	0	0	0	1 financial year with completions following in	n/a	n/a
				Pooles Farm									Assumed development will commence in the next		
~	DC/19/05084/AGDW	Prior Approval (Agri)	Stowupland	Thorney Green	03/12/2019	1	. 1	0	1	0	0	0	1 financial year with completions following in	n/a	n/a
			1	Chestnuts Farm									Assumed development will commence in the next		
~	DC/19/05338/AGD	Prior Approval (Agri)	Ringshall	Bildeston Road	15/01/2020	1	. 1	0	1	0	0	0	1 financial year with completions following in	n/a	n/a
1				Big Barn, Chandos									Assumed development will commence in the next		
~	DC/20/01498/AGDW	Prior Approval (Agri)	Thornham Parva	Farm	29/09/2020	1	. 1	0	1	0	0	0	1 financial year with completions following in	n/a	n/a
				Grove View	T								Assumed development will commence in the next		
~	DC/20/02265/AGDW	Prior Approval (Agri)	Botesdale	Workshop	29/07/2020	1	. 1	0	1	0	0	0	1 financial year with completions following in	n/a	n/a
				Elm Farm									Assumed development will commence in the next		
~	DC/20/04066/AGDW	Prior Approval (Agri)	Laxfield	Dennington Road	11/11/2020	1	1	0	1	0	0	0	1 financial year with completions following in	n/a	n/a
				Barn At Maltings									Assumed development will commence in the next		
~	DC/20/04567/AGDW	Prior Approval (Agri)	Creeting St Mary	Farm	07/12/2020	1	. 1	L 0	1	0	0	0	1 financial year with completions following in	n/a	n/a
				Oakhill House									Assumed development will commence in the next		
~	DC/20/04824/AGDW	Prior Approval (Agri)	Hoxne	Goldbrook	17/12/2020	1	1	0	1	0	0	0	1 financial year with completions following in	n/a	n/a
				Bridge Farm									Assumed development will commence in the next		
~	DC/20/05456/AGDW	Prior Approval (Agri)	Haughley	Green Road	12/01/2021	1	1	0	1	0	0	0	1 financial year with completions following in	n/a	n/a
		1 , , , ,	<u> </u>	Agricultural	- ' '								Assumed development will commence in the next	-	· · · · · · · · · · · · · · · · · · ·
~	DC/20/05504/AGDW	Prior Approval (Agri)	Brundish	Building At	09/02/2021	1	1	0	1	0	0	0	1 financial year with completions following in	n/a	n/a
	, , , , , , , , , , , , , , , , , , , ,	- P.P (- 0 /	1	Barn 4	,-,								Assumed development will commence in the next		, -
~	DC/20/05643/AGDW	Prior Approval (Agri)	Mendlesham	Ashes Farm	10/02/2021	1	1	0	1	0	0	0	1 financial year with completions following in	n/a	n/a
	2,25,000.0,1.0011		1	Rectory Farm	,,			Ť	-				Assumed development will commence in the next	, -	.,, ~
~	DC/20/05757/AGDW/	Prior Approval (Agri)	Thrandeston	Great Green	09/02/2021	1	1	0	1	0	0	0	1 financial year with completions following in	n/a	n/a
L	2 5/ 20/ 03/ 3// NODW	I		3.000 0.001	00,02,2021			V				-	- Innancial year with completions following in	.1/ 4	11/ 4

Local Plan Allocation Ref	PP Reference	Planning	Parish	Site Address	Date of	Dwellings	Net	2024/22	2022/22	2022/24	2024/25	2025/26	T 1		Contain	B. (B.)
/ EC Ref ine permission		Permission			Approval	Approved	Dwellings	2021/22	2022/23	2023/24	2024/25	2025/26	Total	Council's Assessment of Deliverability	Conclusion	Proforma Return?
														Site had a proforma in the previous assessment, but to date one has not been submitted This is part of a wider devleopment that has already commneced (175 units [Phase 2a] ref. DC/18/03111). Clearly there has been some delay in bringing the wider site forward comparing plot starts with the previous position. Notwithstanding, reserved matters for Phase 2b (100 units) have recently been approved - ref. DC/20/05912.		
				Land North Of Chilton Leys Chilton Leys										Timing of remaining RM's for next phases assumed to come forward following Phases 2a and 2b. Combined delviery of these phases totals 68 dpa (i.e. the Start to Finish average for a site of this size). Delviery in 2025/26 assumed to be 25 units. Combined with delivery of Phase 2a and 2b in year 5 totals the 68 dpa average assumed.		
~	M /5007/16/OUT	OUT permission	Stowmarket	Stowmarket	05/07/2018	325	325	() (0		0 2	5	25	Deliverable	No
				Land Off Bury Road The Street Woolpit										RM application for all 300 units was submitted prior to the base date (ref. 21/01132). This is awaiting determination. Taking a conservative assumption that permission is granted at the next financial year (01/04/2022), median-lead in times (2) have been applied from this. This delivery schedule aligns with developers expectations. However, they assume 50dp:		
~	DC/18/04247/OUT	OUT permission	Woolpit	IP30 9SA	21/08/2020	300	300) () (17	3	3 3	3	from a single outlet. To be conservative, median rates applied.	Deliverable	Yes - M3
														Proforma recieved. RM application for all 138 units was submitted prior to the base date (ref. 21/00609). This is awaiting determination. As per the proforma a revised set of drawings is being submitted with an aim to be taken to committee in November 2021.		
LA109	M /3563/15/OUT	OUT permission	Eye	Land South of Eye Airfield Castleton Way	27/03/2018	280	280) () () 17	3	3 3	3	Taking a conservative assumption that permission is granted at the next financial year (01/04/2022), median-lead in times (2) have been applied from this; more conservative than the developers proposed timeline.	Deliverable	Yes - M17
				Land South West Of Beyton Road Thurston										RM application for all 210 units was submitted prior to the base date (ref. 20/05894). This is awaiting determination and was reliant on highways upgrades to be approved by West Suffolk (which has now occured, after the base date). Various applications to discharge planning conditions were submitted and some approved at the base date. Taking a very conservative assumption that a formal permission is granted in the next		
~	DC/19/03486/OUT	OUT permission	Thurston	Suffolk	23/12/2020	210	210) () (17	3	3 3	3	83 financial year (01/04/2022), median-lead in times (2) have been applied from this.	Deliverable	Yes - M5
				Land East Of The Street And Loraine Way Bramford										No proforma has been submitted. However, an RM application for all 190 units was submitted prior to the base date (ref. 21/01220). This is awaiting determination. Application being taken to September committee.		
~	DC/18/00233/OUT	OUT permission	Bramford	Ipswich IP8 4NS	09/07/2019	190	190			17	3	3 3	3	Taking a conservative assumption that permission is granted at the next financial year 83 (01/04/2022), median-lead in times (2) have been applied from this.	Deliverable	No
~	M /5070/16/OUT	OUT permission	Thurston	Land on the North side of Norton Road	29/03/2018	113	113) 12	3	3 3	3	No proforma has been submitted. However, phase 1 has RM (ref. DC/19/01602) which has commenced. There are 113 units outstanding with outline permission. Taking a conservative assumption that permission is granted at the next financial year (01/04/2022), median-lead in times (2) have been applied from this, but take into consideration the maximum build rate for this application and the commenced RM wher combined (i.e. only 12 can be delivered in 2023/24 as 21 would be delivered under the 78 commenced RM).	Deliverable	No
	111730707107001	- COT PERMISSION		Land To The North Of	23/03/2010	113	113			1				No proforma has been submitted. However, an RM application for all 81 units was	Denveragie	
~	DC/17/05423/OUT	OUT permission	Bacton	Church Road Bacton Suffolk	30/07/2019	81	81) (29	3	2 2	0	submitted prior to the base date (ref. 21/01930) (albeit validated after the base date). These detailed have since been approved on 20/08/21 - median-lead in times (2) and median build rates have been applied from this.	Deliverable	No
				Gipping Road Stowupland Stowmarket										No proforma has been submitted. However, an RM application for all 80 units was submitted prior to the base date (ref. 21/00946). These detailed have since been approved on 12/05/21 - median-lead in times (2) and median build rates have been		
~	DC/20/01435/OUT	OUT permission	Stowupland	Suffolk	09/10/2020	80	80) (32	3	2 1	0	80 applied from this.	Deliverable	No
~	DC/17/02760/OUT	OUT permission	Botesdale	Land South of Diss Road Street Botesdale IP22 1DA	03/07/2018	69	69) () () 10	3	2 2	7	No proforma has been submitted. However, an RM application for all 69 units was submitted prior to the base date (ref. 20/03098). This is awaiting determination. Taking conservative assumption that permission is granted at the next financial year 69 (01/04/2022), median-lead in times (2) have been applied from this.	a Deliverable	No
		0117	Star Hand	Land To The South Of New Street Stradbroke	4.6.10= 1==									No proforma has been submitted. However, an RM application for all 60 units was submitted prior to the base date (ref. 20/05917). These detailed have since been approved on 19/07/21 - median-lead in times (2) and median build rates have been		
~	DC/19/00022/OUT	OUT permission	Stradbroke	Suffolk	16/08/2019	60	60			32	. 2	8	U	60 applied from this. No proforma has been submitted. However, an RM application for all 51 units was	Deliverable	No
				Land To The East Of Turkeyhall Lane And To The North Of North Close										submitted prior to the base date (ref. 21/00641). This is awaiting determination. Officers assuming October committee. Taking a conservative assumption that permission is granted at the next financial year		
~	DC/18/00723/OUT	OUT permission	Bacton	Bacton	03/07/2018	51	51	() (10	3	2	9	51 (01/04/2022), median-lead in times (2) have been applied from this.	Deliverable	No

			1	ILand North Of The Broadway									INo proforma has been submitted. However, an RM application for all 33 units was		
				The Broadway									submitted prior to the base date (ref. 20/04785). These detailed have since been		
				Badwell Ash									approved on 09/08/21 - median-lead in times (2) and median build rates have been		
~	DC/18/02577/OUT	OUT permission	Badwell Ash	Suffolk IP31 3DR	07/08/2019	33	33	0	0	12	13	8		eliverable	No
	20,10,020,7,00.	oo i perimission	Sud Well 7 IST	Sunom ii SI SSN	07/00/2023	- 55							No proforma has been submitted. However, an RM application for all 26 units was	Circianie	
													submitted prior to the base date (ref. 21/00755). These detailed have since been		
				Land to South of shop street,									approved on 16/06/21 - median-lead in times (2) and median build rates have been		
~	DC/17/04689/OUT	OUT permission	Worlingworth	WORLINGWORTH . IP13 7HX	02/07/2018	26	26	0	1	13	12	0		eliverable	No
	20,17,04003,001	oo i perimission	g	110112110110111111111111111111111111111	02/07/2010	20	20		_				No proforma has been submitted. However, an RM application for all 20 units was	Circianic	
													submitted prior to the base date (ref. 21/01457). This is awaiting determination. Planning		
				Land North Of									officers assuming October committee.		
				Pesthouse Lane									ometri assammilja ostober committeer		
				Barham									Taking a conservative assumption that permission is granted at the next financial year		
~	0085/17/OUT	OUT permission	Barham	Suffolk	29/11/2019	20	20	0	0	4	13	3		eliverable	No
	0005/17/001	- Parimetra		Land Adjacent To	23/11/2013		20					1			
				Clarice House									No proforma has been submitted. However, an RM application for the first 7 units was		
				Leisure Club									submitted prior to the base date (ref. 21/01564). This is awaiting determination. Taking a		
				Bramford Road									conservative assumption that permission is granted at the next financial year		
~	DC/19/00870/OUT	OUT permission	Bramford	Bramford	02/10/2019	14	14	0	0	4	3	0	7 (01/04/2022), median-lead in times (2) have been applied from this.	eliverable	No
				Land At Bullocks Farm									No proforma has been submitted. However, an RM application for all 10 units was		
				Earlsford Road									submitted prior to the base date (ref. 20/05508). This is awaiting determination. Taking a		
				Mellis									conservative assumption that permission is granted at the next financial year		
~	DC/19/01650/OUT	OUT permission	Mellis	Suffolk	20/06/2019	10	10	0	0	4	6	0	10 (01/04/2022), median-lead in times (2) have been applied from this.	eliverable	No
		N/A											0		
Plan Allocations															
		N/A											0		

Category B: Not Deliverable

f DD Peference	Planning	Darich	Sita Address	Date of	Dwellings	Net	Council's Assessment of	
FF Reference	Permission	Falisii	Site Address	Approval	Approved	Dwellings	Deliverability	Conclusion
			Land South East Of Barrow Hill,				Lack of CE - Revised scheme	Not
DC/17/02751/OUT	OUT permission	Acton	Acton, CO10 0AS	22/12/2017	100	100	coming forward.	Deliverable
	· ·		Land To The East Of					Not
DC/20/00330/OUT	OUT permission	Boxford	Sand Hill	11/12/2020	64	64	Lack of CE	Deliverable
		Great	l .					Not
DC/18/02469/OUT	OUT permission	Cornard	And Land Rear Of 158 To 188	01/10/2019	46	45	Lack of CE	Deliverable
			Land East Of					
								Not
B /17/01009/OUT	OUT permission	Elmsett	Suffolk	27/06/2018	41	41	Lack of CE	Deliverable
	 '							
			Hama Farm					
			_					Not
P /17/00013/0UT	OUT parmission	Hadloigh	1 *	17/04/2019	15	1.4	Lack of CE	Deliverable
B/17/00912/001	OUT permission	пашеідіі		17/04/2016	15	14	LdCK OI CE	Not
DC/17/05204/OUT	OUT permission	Elmsett	· · · · · · · · · · · · · · · · · · ·	25/01/2019	18	18	Lack of CE	Deliverable
,-,,,,,,,,,,,,,,,,,,,,,,,,,,,,,,,,,,,	2.2. po	-	Land East Of Holly Lane	10,01,1010				Not
DC/18/04329/OUT	OUT permission	Belstead	Belstead	22/05/2019	14	14	Lack of CE	Deliverable
	· ·		<u> </u>					
	T		Land North Of, Burstall Lane,				<u> </u>	Not
DC/19/00567	S106	TBC	1	n/a	105	105	Lack of CE	Deliverable
			-					Not
1	1	ı	IV 1130 KITOWIT AS EILOTT WIK				I	1.100
	DC/17/02751/OUT DC/20/00330/OUT DC/18/02469/OUT B /17/01009/OUT B /17/00912/OUT DC/17/05204/OUT DC/18/04329/OUT	DC/17/02751/OUT OUT permission DC/20/00330/OUT OUT permission DC/18/02469/OUT OUT permission B /17/01009/OUT OUT permission B /17/00912/OUT OUT permission DC/18/04329/OUT OUT permission DC/18/04329/OUT OUT permission	DC/17/02751/OUT OUT permission Acton DC/20/00330/OUT OUT permission Boxford Great DC/18/02469/OUT OUT permission Cornard B /17/01009/OUT OUT permission Elmsett B /17/05204/OUT OUT permission Elmsett DC/18/04329/OUT OUT permission Belstead	DC/17/02751/OUT OUT permission Acton Acton, CO10 0AS Land To The East Of Sand Hill DC/18/02469/OUT OUT permission Cornard And Land Rear Of 158 To 188 Land East Of Hadleigh Road Elmsett B /17/01009/OUT OUT permission Elmsett B /17/00912/OUT OUT permission Hadleigh DC/18/04329/OUT OUT permission Elmsett DC/18/04329/OUT OUT permission Elmsett Land East Of Hadleigh Ipswich IP7 6AE Land At Shrubland Nursery Whatfield Road Land East Of Hadleigh IP7 6AE Land At Shrubland Nursery Whatfield Road Land East Of Holly Lane Belstead Land East Of Holly Lane Belstead	DC/17/02751/OUT OUT permission Acton Acton, CO10 OAS 22/12/2017 DC/20/00330/OUT OUT permission Boxford Sand Hill 11/12/2020 DC/18/02469/OUT OUT permission Cornard And Land Rear Of 158 To 188 01/10/2019 Land East Of Hadleigh Road Elmsett B /17/01009/OUT OUT permission Elmsett Suffolk 27/06/2018 B /17/00912/OUT OUT permission Hadleigh Ipswich IP7 6AE 17/04/2018 DC/18/04329/OUT OUT permission Elmsett Whatfield Road 25/01/2019 DC/18/04329/OUT OUT permission Belstead Belstead 22/05/2019 DC/19/00567 S106 TBC Land North Of, Burstall Lane, Sproughton, Ipswich, Suffolk, IP8 n/a	DC/17/02751/OUT	DC/17/02751/OUT	DC/17/02751/OUT